BEFORE THE FLORIDA PUBLIC SERVICE COMMISSION

In Re: Joint petition for) approval of territorial) agreement in Dixie County) between Central Florida Electric) Cooperative, Inc. and Tri-County) Electric Cooperative, Inc.)

) DOCKET NO. 960343-EC) ORDER NO. PSC-96-0753-FOF-EC) ISSUED: JUNE 10, 1996

The following Commissioners participated in the disposition of this matter:

SUSAN F. CLARK, Chairman J. TERRY DEASON JOE GARCIA JULIA L. JOHNSON DIANE K. KIESLING

NOTICE OF PROPOSED AGENCY ACTION ORDER APPROVING TERRITORIAL AGREEMENT

BY THE COMMISSION:

4.1 *

NOTICE IS HEREBY GIVEN by the Florida Public Service Commission that the action discussed herein is preliminary in nature and will become final unless a person whose interests are substantially affected files a petition for a formal proceeding, pursuant to Rule 25-22.029, Florida Administrative Code.

On March 15, 1996, Central Florida Electric Cooperative, Inc. (Central Florida) and Tri-County Electric Cooperative, Inc. (Tri-County) filed a Joint Petition for Approval of a Territorial Agreement in Dixie County. A copy of the territorial agreement between Central Florida and Tri-County is attached (Attachment A). These cooperatives have not previously entered into a territorial agreement because most of the land between the parties' existing facilities in Dixie County is large, undeveloped tracts owned by timber companies that have not needed electric facilities. Due to the recent sale of some of the properties, some tracts are now being developed, and will require electric service.

The purpose of the territorial agreement is to delineate each utility's respective service area in Dixie County in an effort to avoid potential uneconomic duplication of facilities by the two cooperatives. The parties confirmed that upon Commission approval of the agreement, all electric facilities used to serve their

DOCUMENT NUMBER-DATE

06226 JUN 10 #

retail customers will be located wholly within their respective service areas. In addition, there will not be any transfer of existing customers or facilities under the terms of the agreement.

Section 2.2 of the agreement contains the provision for The parties agree not to knowingly serve or interim service. attempt to serve any new customer whose end-use facilities are located within the territorial area of the other party, except when constraints, or good circumstances, economic exceptional engineering practices call for such service. In such instances, a party may submit a written request to the other party to temporarily provide service to the new customer. The utilities agree to notify the Commission's Division of Electric and Gas of any interim service arrangements that last or are expected to last for more than one year.

The territorial agreement between Central Florida and Tri-County will become effective on the date of the Commission order approving it. According to Section 5.1, it shall then remain in effect for 25 years and shall be automatically renewed for additional 25-year periods unless either party gives written notice to the other of its intent not to renew at least six months prior to the expiration of any 25-year period. Each renewal of this agreement will require approval of the Commission.

We find that the territorial agreement between Central Florida Electric Cooperative, Inc. and Tri-County Electric Cooperative, Inc., is in the public interest, and its adoption will further our longstanding policy to avoid unnecessary and uneconomic duplication of electrical facilities.

Based on the foregoing, it is

ORDERED by the Florida Public Service Commission that the territorial agreement entered into by Central Florida Electric Cooperative, Inc. and Tri-County Electric Cooperative, Inc., as described and incorporated herein, is hereby approved. It is further

ORDERED that the provisions of this Order, issued as proposed agency action, shall become final and effective unless an appropriate petition, in the form provided by Rule 25-22.036, Florida Administrative Code, is received by the Director, Division of Records and Reporting, 2540 Shumard Oak Boulevard, Tallahassee, Florida 32399-0850, by the close of business on the date set forth in the "Notice of Further Proceedings or Judicial Review" attached hereto. It is further

ORDERED that in the event this Order becomes final, this Docket shall be closed.

By ORDER of the Florida Public Service Commission, this <u>10th</u> day of <u>June</u>, <u>1996</u>.

> BLANCA S. BAYÓ, Director Division of Records and Reporting

by: Kay Jum Chief, Bureau of Records

(SEAL)

LW

NOTICE OF FURTHER PROCEEDINGS OR JUDICIAL REVIEW

The Florida Public Service Commission is required by Section 120.59(4), Florida Statutes, to notify parties of any administrative hearing or judicial review of Commission orders that is available under Sections 120.57 or 120.68, Florida Statutes, as well as the procedures and time limits that apply. This notice should not be construed to mean all requests for an administrative hearing or judicial review will be granted or result in the relief sought.

The action proposed herein is preliminary in nature and will not become effective or final, except as provided by Rule 25-22.029, Florida Administrative Code. Any person whose substantial interests are affected by the action proposed by this order may file a petition for a formal proceeding, as provided by Rule 25-22.029(4), Florida Administrative Code, in the form provided by Rule 25-22.036(7)(a) and (f), Florida Administrative Code. This petition must be received by the Director, Division of Records and Reporting, 2540 Shumard Oak Boulevard, Tallahassee, Florida 32399-0850, by the close of business on July 1, 1996.

In the absence of such a petition, this order shall become effective on the day subsequent to the above date as provided by Rule 25-22.029(6), Florida Administrative Code.

Any objection or protest filed in this docket before the issuance date of this order is considered abandoned unless it satisfies the foregoing conditions and is renewed within the specified protest period.

If this order becomes final and effective on the date described above, any party substantially affected may request judicial review by the Florida Supreme Court in the case of an electric, gas or telephone utility or by the First District Court of Appeal in the case of a water or wastewater utility by filing a notice of appeal with the Director, Division of Records and Reporting and filing a copy of the notice of appeal and the filing fee with the appropriate court. This filing must be completed within thirty (30) days of the effective date of this order, pursuant to Rule 9.110, Florida Rules of Appellate Procedure. The notice of appeal must be in the form specified in Rule 9.900(a), Florida Rules of Appellate Procedure.

ORDER NO. PSC-96-0753-FOF-EC DOCKET NO. 960343-EC PAGE 5

DATE: MAY 9, 1996

of Township 9 South, Range 10 East, thence run southward along the West Boundary Line of Sections 25 and 36 of Township 9 South, Range 10 East and continue southward along the West Boundary Line of sections 1, 12, 13, 24, 25 and 36 of Township 10 South , Range 10 East to the Northwest (NW) Corner of Section 1 of Township 11 South, Range 10 East, thence run westward along the North Boundary

Line of Sections 2, 3, 4, 5 and 6 of Township 11 South, Range 10 East to the Northwest (NW) Corner of said Section 6 of Township 11 South, Range 10 East, thence run southward along the West Boundary Line of said Section 6 and sections 7 and 18 of Township 11 South, Range 10 East to the Southwest (SW) Corner of said Section 18 of Township 11 South, Range 10 East, thence run eastward along the South Boundary Line of said Section 18 of Township 11 South, Range 10 East to the Northeast (NE) Corner of the West Half (W 1/2) of Section 19 of Township 11 South, Range 10 East thence run southward along the East Boundary Line of the West Half (W 1/2) of the said Section 19 and portions of Section 30 all being part of Township 11 South, Range 10 East <u>ENDING</u> at the water line of the Gulf of Mexico All of the above being part of and in Dixie County. Florida

> All references to roads streets, highways and of physical areas locations and objects are as the same as existed on March 1, 1995

ORDER NO. PSC-96-0753-FOF-EC DOCKET NO. 960343-EC PAGE 6

ATTACEMENT A

AGREEMENT

WITNESSETE

Section 0.2: WHEREAS, each of the Parties is authorized and expowered by the virtue of Chapter 425, Florida Statutes, and the Charter issued to it thereunder, to furnish electricity and power to its members, governmental agencies and political subdivisions, and to other persons, as defined by the laws of Florida, and pursuant to such authority, presently furnishes electricity and power to members and customers within their respective area of service; and

Section 0.3: WHEREAS, each of the Parties presently furnish retail electrical service to customers in the area of Dixie County, Florida; and

ORDER NO. PSC-96-0753-FOF-EC DOCKET NO. 960343-EC PAGE 7

> <u>Section 0.4</u>: WHEREAS, the respective areas of the service of the Parties are contiguous in many places, and the Parties seek to minimize costs to their respective rate payers by avoiding duplication of generation, transmission, and distribution facilities; and

> <u>Section 0.5</u>: WHEREAS, the Florida Public Service Commission (herein called the "Commission"), has previously recognized that any such duplication of facilities results in needless and vasteful expenditures and may create hazardous situations, both being detrimental to the public interest; and

> Section 0.6: WHEREAS, the Parties desire to continue to avoid and eliminate the circumstances giving rise to potential duplications of facilities and hazardous situations, and in furtherance of such desire have established the Territorial Boundary Line to delineate their respective retail Territorial Areas; and

> Section 0.7: WHEREAS, the Commission is empowered by Section 366.04(2)(d), Florida Statutes, to approve and enforce territorial agreements between the rural electric cooperative and other electrical utilities under its jurisdiction, has often recognized the wisdom of such agreements, and has held that such agreements, when properly presented to the Commission, are advisable in proper circumstances, and, indeed, in the public interest;

ORDER NO. PSC-96-0753-FOF-EC DOCKET NO. 960343-EC PAGE 8

Section D.8: NOW, THEREFORE, in consideration of the premises aforesaid and the mutual covenants and agreements herein set forth the Parties hereby agree as follows:

ARTICLE 1

DEFINITIONS

Section 1.1: Territorial Boundary Line. As used herein, the term "Territorial Boundary Line" shall mean the boundary line which circumscribe the geographic areas shown on the maps attached hereto as composite Exhibit "A", which differentiate and divide the CFEC Territorial Area from the TCEC Territorial Area. The written description of this boundary line is attached hereto as Exhibit "B.1."

Section 1.2: CFEC Territorial Area. As used herein, the term "CFEC Territorial Area" shall mean the geographic area shown on composite Exhibit "A" and designated "CFEC." The written description of this boundary line is attached hereto as Exhibit "B.2."

Section 1.3: TCEC Territorial Area. As used herein, the term "TCEC Territorial Area" shall mean the geographic area shown on composite Exhibit "A" and designated "TCEC." The written

ORDER NO. PSC-96-0753-FOF-EC DOCKET NO. 960343-EC PAGE 9

description of this boundary line is attached hereto as Exhibit "B.3."

<u>Section 1.4</u>: <u>Transmission Line</u>. As used herein, the term "Transmission Line" shall mean any Transmission Line of either party having a rating of 69 KV or greater.

Section 1.5: Distribution Line. As used herein, the term "Distribution Line" shall mean any Distribution Line of either party having a rating of up to, but not including 69 KV.

Section 1.6: Person. As used herein, the term "Person" shall have the same inclusive meaning given to it in Section 1.01(3) Florida Statutes.

Section 1.7: New Customer. As used herein, the term "New Customer" shall mean any person that applies to either CFEC or TCEC for retail electric service after the effective date of this Agreement.

Section 1.8: Existing Customer. As used herein, the term "Existing Customer" shall mean any person receiving retail electric service from either CFEC or TCEC on the effective date of this Agreement.

•

ATTACHMENT A

ARTICLE 2

AREA ALLOCATIONS AND NET CUSTOHERS

Section 2.1: Territorial Allocations. Except as otherwise specifically provided herein, during the term of this Agreement, CFEC shall have the exclusive authority to furnish retail electric service for end use within the CFEC Territorial Area and TCEC shall have the exclusive authority to furnish retail electric service for end use within the TCEC Territorial Area.

Section 2.2: Service to New Customers. The Parties agree that neither of them will knowingly serve or attempt to serve any new customer whose end-use facilities are located within the Territorial Area of the other Party, except as specifically provided in this Section of the Agreement.

The Parties recognize that in exceptional circumstances, economic constraints or good engineering practices may indicate that a customer's end-use facilities either cannot or should not be immediately served by the Party in whose Territorial Area the customer's end-use facilities are located. In such instances, upon written request by the Party in whose Territorial Area the end-use facilities are located, to the other Party, the other Party may agree in writing to temporarily provide service to such customer's end-use facilities. The Parties agree to notify the Florida Public

ORDER NO. PSC-96-0753-FOF-EC DOCKET NO. 960343-EC PAGE 11

> Service Commission, Division of Electric and Gas, if temporary service to a customer or customers is expected to last, or lasts, more than one (1) year.

> Subject to the exceptions for temporarily providing service provide for in the immediately preceding paragraph, in the event that a new customer or prospective new customer requests or applies for service from either party to be provided to end-use facilities located in Territorial Area of the other party, the party receiving such a request or application shall refer the new customer or the prospective new customer to the other party with citation to this Agreement as approved by the Commission, and shall notify the other party of such request or application.

> Section 2.1: Transition and Transfers. The location of the "Territorial Boundary Line" has been strategically placed in such a position and agreed upon by each of the Parties as not to impact or in any way effect the existing customer of each the Parties, therefore eliminating the need for any plan for the transition of existing customers or the necessary transfer of any facilities related to exchanging customers.

> Section 2.4: Bulk Power for Resale. Nothing herein shall be construed to prevent either party from providing a bulk power supply for resale purposes as defined in the Final Judgement dated August 19, 1971 in United States of America v. Florida Power

ORDER NO. PSC-96-0753-FOF-EC DOCKET NO. 960343-EC PAGE 12

> Corporation and Tampa Electric Company, United States District Court for the Middle District of Florida, Case No. 68-297-Civ-T ("the Final Judgment"), regardless of where the purchaser for resale may be located. Purther, no other section or provision of this Agreement shall be construed as applying to a bulk power supply for resale purposes as defined in the Final Judgment (attached as Exhibit "C").

ARTICLE 3

OPERATION AND MAINTENANCE

Section 3.1: Facilities to Remain. Except as expressly provided herein, in a generating plant, transmission line, substation, distribution line or related facility now or hereafter constructed or used by either party in conjunction with its electric utility system, which is directly or indirectly used and useful in service to its customer by either of the Parties in its Territorial Area, shall be allowed to remain where situated and shall not be subject to removal or transfer hereunder; provided, however, that each party shall operate and maintain all such plants, lines, substations or facilities in such a manner as to minimize any interference with the operations of the other party.

ORDER NO. PSC-96-0753-FOF-EC DOCKET NO. 960343-EC PAGE 13

-...

ARTICLE 4

PREREOUISITE APPROVAL

Section 4.1: Commission Approval. The provisions and the Parties' performance of this Agreement are subject to the regulatory authority of the Commission, and appropriate approval by that body of the provisions of this Agreement shall be an absolute prerequisite to the validity, enforceability and applicability hereof. This Agreement shall have no effect whatsoever until that approval has been obtained, and the date of the Commission's order, if any, granting initial Commission approval of this Agreement shall be deemed to be the effective date of this Agreement. Any proposed modification to this Agreement shall be submitted to the Commission for approval. In addition, the Parties agree to jointly petition the Commission to resolve any dispute concerning the provisions of this Agreement or the Parties' performance of this Agreement.

Section 4.2: No Liability in the Event of Disapproval. In the event approval of this Agreement pursuant to Section 4.1 hereof is not obtained, neither party will have any cause of action against the other arising under this document or on account of such nonattainment of approval.

ORDER NO. PSC-96-0753-FOF-EC DOCKET NO. 960343-EC PAGE 14

> Section 4.1: Supersedes Prior Agreements. Upon its approval by the Commission, this Agreement shall be deemed to specifically supersede any and prior agreements between the parties defining the boundaries of their respective Territorial Areas.

ARTICLE S

DURATION

Section 5.1: This Agreement shall continue and remain in effect for a period of twenty-five (25) years from the date of the Florida Public Service Commission's initial Order approving this Agreement, and shall be automatically renewed for an additional twenty-five (25) year periods unless either party gives written notice to the other of its intent not to renew at least six (6) months prior to the expiration of any twenty-five (25) year period; provided, however, that each such renewal of this Agreement shall require prerequisite approval of the Commission with the effect as the original Commission approval of this Agreement as required and provided for in Article 4 hereof.

ORDER NO. PSC-96-0753-FOF-EC DOCKET NO. 960343-EC PAGE 15

ARTICLE 6

CONSTRUCTION OF AGREEMENT

Section 6.1: Intent and Interpretation. It is hereby declared to be the purpose and intent of the Parties that this Agreement shall be interpreted and construed, among other things, to further this State's policy of approving territorial agreement between and among rural electric cooperatives, municipal electric utilities and other electric utilities under its jurisdiction; to further this State's policy of actively regulating and supervising the service territories of electric utilities; and supervising the planning, development, and maintenance of a coordinated electric power grid throughout Florida; and avoiding uneconomic duplication of transmission and distribution facilities,

ARTICLE 7

MISCELLANEOUS

<u>Section 7.1</u>: <u>Negotiations</u>. Regardless of any other terms or conditions that may have been discussed during the negotiations leading up to the execution of this Agreement, the only terms or conditions agreed upon by the parties are those set forth herein, and no alteration, modification, enlargement or supplement to this Agreement shall be binding upon either of the Parties hereto unless

ORDER NO. PSC-96-0753-FOF-EC DOCKET NO. 960343-EC PAGE 16

> the same shall be in writing, attached hereto, signed by both of the parties and approved by the Commission in accordance with Article 4, Section 4.1 hereof.

> Section 7.2: Successors and Assigns for Benefit Only of Parties. This Agreement shall be binding upon the Parties hereto and their respective successors and assigns. Nothing in this Agreement, express or implied, is intended, or shall be construed, to confer upon or give to any person other than the Parties hereto, or their respective successors or assigns, any right, remedy, or claim under or by reason of this Agreement, or any provision or condition hereof; and all of the provisions, representations, covenants, and conditions herein contained shall insure to the sole benefit of the Parties or their respective successors or assigns.

> Section 7.3: Notices. Notices given hereunder shall be deemed to have been given to CFEC if mailed by certified mail, postage prepaid, to Edward Ricketson, Executive Vice President and General Manager, or his successor, Central Florida Electric Cooperative, Inc., Post Office Box 9, Chiefland, Florida, 32626 and to TCEC if mailed by certified mail, postage prepaid to C. E. Laing, Jr., General Manager, or his successor, Tri-County Electric Cooperative, Inc., Post Office Box 208, Madison, Florida, 32341. The person or address to which such notice shall be mailed may, at any time, be changed by designating a new person or address and giving notice thereof in writing in the manner herein provided.

ORDER NO. PSC-96-0753-FOF-EC DOCKET NO. 960343-EC PAGE 17

> IN WITNESS WHEREOF, the parties hereby have caused this Agreement to be executed in duplicate in the respective corporate names and their corporate seals affixed by their duly authorized officers on the day and year first above written.

ATTEST:

Secretary

CENTRAL FLORIDA ELECTRIC COOPERATIVE, INC.

By: Then One President

(SEAL)

ATTEST:

TRI-COUNTY ELECTRIC COOPERATIVE, INC. von President

(SEAL)

APPROVED AS TO FORM AND LEGALITY: to Central Florida Electric Cooperative, Inc. By: (IAL Legal Counsel Liple By: Legal Counsel to Tri-County Electric Cooperative, Inc.

ATTACHMENT A

DIXIE COUNTY FLORIDA

IDENTIFIED AS "A" COMPOSITE EXHIBIT

TO AGREEMENT

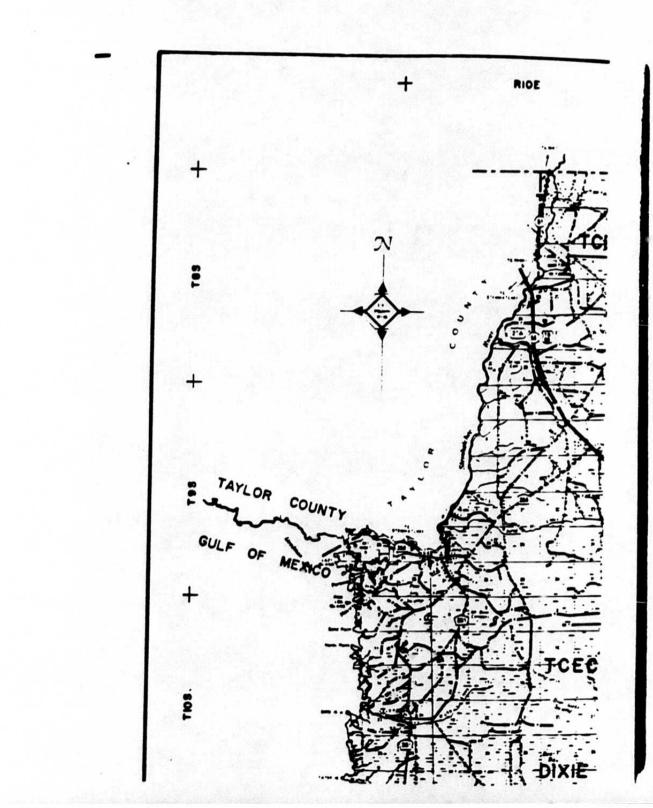
TRI-COUNTY ELECTRIC COOPERATIVE, INC.

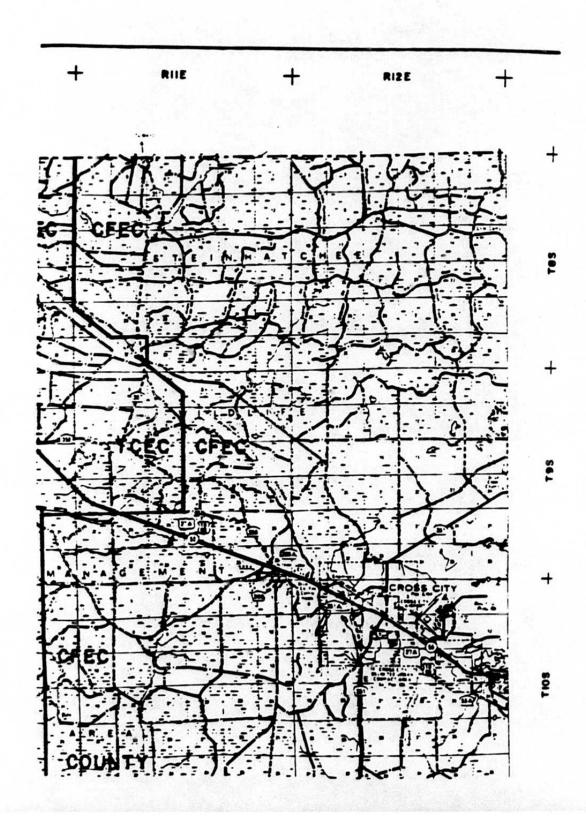
BY: <u>Halcolu V. Bage</u> 2-12-96 Dere

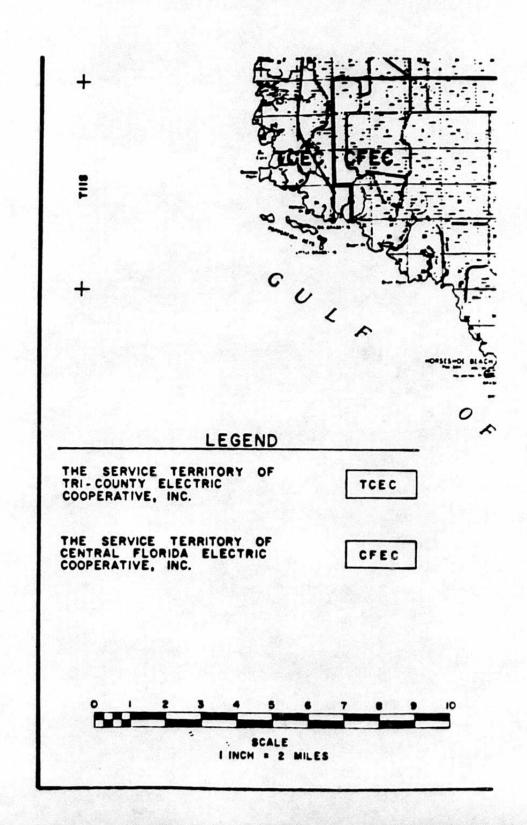
ORDER NO. PSC-96-0753-FOF-EC DOCKET NO. 960343-EC PAGE 19

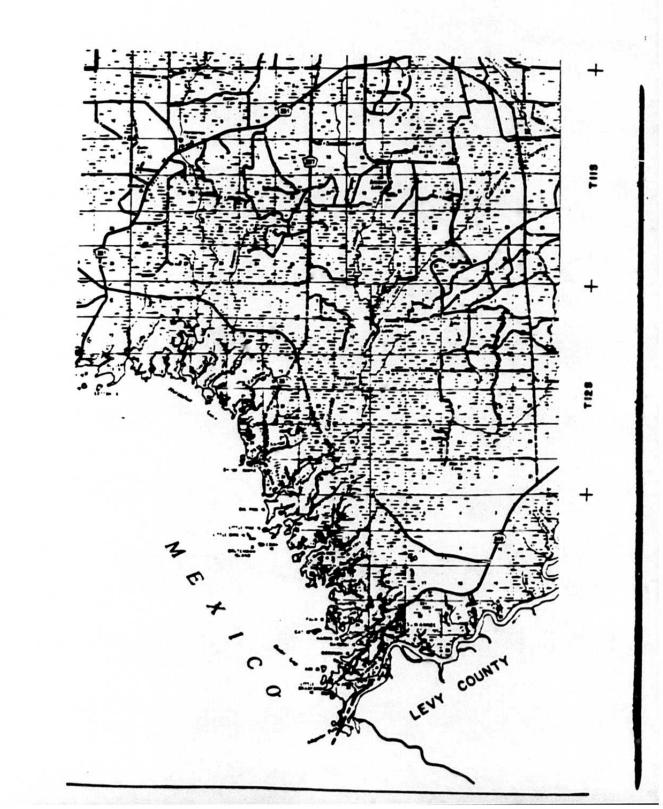
-:+

CENTRAL FLORIDA ELECTRIC COOPERATIVE, INC. By Thomas Brooking 0/19/06 President Date archur Pinner 2-19-96 BY: Secretory Dete THE TERRITORY AGREEMENT MAP OF CENTRAL FLORIDA ELECTRIC COOPERATIVE, INC. AND TRI - COUNTY ELECTRIC COOPERATIVE, INC. IN NORTHWEST DIXIE COUNTY, FLORIDA. DRAWN BY SPW (TCEC) DATE: DECEMBER 6, 1995









ORDER NO. PSC-96-0753-FOF-EC DOCKET NO. 960343-EC PAGE 24

EXHIBIT "B.1"

WRITTEN DESCRIPTION OF THE TERRITORY BOUNDARY OF TRI-COUNTY ELECTRIC COOPERATIVE, INC AND CENTRAL FLORIDA ELECTRIC COOPERATIVE, INC.

Commence at the Northwest (NW) Corner of Section 6 of Township 8 South, Range 11 East of Dixie County, Florida, at the County Line of Dixie and Lafayette Counties, Florida, for the POINT OF BEGINNING (POB) and run southward along the West Boundary Line of said Section 6 and Section 7, 18 and 19 of Township 8 South, Range 11 East, thence continue southward along the West Boundary Line of Section 30 of Township 8 South. Range 11 East to the intersection of West Boundary Line of said Section 30 of Township 8 South, Range 11 East with the North Boundary Line of abandon Seaboard Coastline Railroad (currently owned by Florida Power Corporation), thence run southeastward along the North Boundary Line of said abandon Railroad in said Section 30 of Township 8 South . Range 11 East to the intersection of the South Boundary Line of Section 29 of Township 8 South, Range 11 East with the North Boundary Line of Said abandon Railroad, thence run eastward along the South Boundary Line of said Section 29 of Township 8 South. Range 11 East to the Southeast (SE) Corner of said Section 29 of Township 8 South. Range 11 East, thence run Southward along East Boundary Line of Section 32. Township 8 South, Range 11 East to the intersection of the East Boundary Line of said Section 32 of Township 8 South, Range 11 East with the North Boundary Line of the said abandon Seaboard Coastline Railroad, thence run southeastward along the North Boundary Line of said abandon Railroad in Section 33 of Township 8 South, Range 11 East, thence continue southeastward along the North Boundary line of said abandon Railroad in Section 4 of Township 9 South, Range 11 East to the intersection of said North Boundary Line of abandon Railroad with the East Boundary line of said Section 4 of Township 9 South. Range 11 East, thence run southward along the East Boundary Line of said Section 4 and Sections 9.16 and 21, all being part of Township 9 South, Range 11 East to the Southeast (SE) Comer of said Section 21 of Township 9 South, Range 11 East, thence run westward along South Boundary Line of said Section 21 and Sections 20 and 19, all being part of Township 9 South, Range 11 East, thence continue westward along the South Boundary Line of Section 24 of Township 9 South, Range 10 East to the Southwest (SW) Corner of said Section 24 of Township 9 South, Range 10 East, thence run southward along the West Boundary

Line of Sections 25 and 36 of Township 9 South, Range 10 East and continue southward along the West Boundary Line of sections 1, 12, 13, 24, 25 and 36 of Township 10 South , Range 10 East to the Northwest (NW) Corner of Section 1 of Township 11 South, Range

ORDER NO. PSC-96-0753-FOF-EC DOCKET NO. 960343-EC PAGE 25

10 East, thence run westward along the North Boundary Line of Sections 2. 3. 4. 5 and 6 of Township 11 South, Range 10 East to the Northwest (NW) Corner of said Section: 6 of Township 11 South, Range 10 East, thence run southward along the West Boundary Line of said Section 6 and sections 7 and 18 of Township 11 South, Range 10 East to the Southwest (SW) Corner of said Section 18 of Township 11 South, Range 10 East, thence run eastward along the South Boundary Line of said Section 18 of Township 11 South, Range 10 East, thence run eastward along the South Boundary Line of said Section 18 of Township 11 South, Range 10 East, thence run eastward along the South Boundary Line of said Section 18 of Township 11 South, Range 10 East, thence run southward along the East Boundary Line of the West Half (W 1/2) of Section 19 of Township 11 South, Range 10 East, thence run southward along the East Boundary Line of the West Half (W 1/2) of the said Section 19 and portions of Section 30 all being part of Township 11 South, Range 10 East, ENDING at the water line of the Gulf of Mexico All of the above being part of and in Dixie County, Florida.

All references to roads, streets, highways and of physical areas, locations and objects are as the same as existed on March 1, 1995

ATTACHMENT A

EXHIBIT "B.2"

WRITTEN DESCRIPTION OF THE TERRITORY BOUNDARY OF CENTRAL FLORIDA ELECTRIC COOPERATIVE, INC.

ALL OF THE GEOGRAPHIC AREA OF DIXIE COUNTY, FLORIDA, LYING SOUTH AND EAST OF THE BELOW DESCRIBED LINE KNOWN AS THE TERRITORIAL BOUNDARY LINE. IS THE EXCLUSIVE RETAIL ELECTRIC SERVICE AREA OF CENTRAL FLORIDA ELECTRIC COOPERATIVE, INC.

Commence at the Northwest (NW) Comer of Section 6 of Township 8 South, Range 11 East of Dixie County, Florida, at the County Line of Dixie and Lafayette Counties, Florida, for the POINT OF BEGINNING (POB) and run southward along the West Boundary Line of said Section 6 and Section 7, 18 and 19 of Township 8 South, Range 11 East, thence continue southward along the West Boundary Line of Section 30 of Township 8 South. Range 11 East to the intersection of West Boundary Line of said Section 30 of Township 8 South, Range 11 East with the North Boundary Line of abandon Seaboard Coastline Railroad (currently owned by Florida Power Corporation), thence run southeastward along the North Boundary Line of said abandon Railroad in said Section 30 of Township 8 South Range 11 East to the intersection of the South Boundary Line of Section 29 of Township 8 South, Range 11 East with the North Boundary Line of Said abandon Railroad, thence run eastward along the South Boundary Line of said Section 29 of Township 8 South. Range 11 East to the Southeast (SE) Corner of said Section 29 of Township 8 South. Range 11 East, thence run Southward along East Boundary Line of Section 32, Township 8 South, Range 11 East to the intersection of the East Boundary Line of said Section 32 of Township 8 South, Range 11 East with the North Boundary Line of the said abandon Seaboard Coastline Railroad, thence run southeastward along the North Boundary Line of said abandon Railroad in Section 33 of Township 8 South, Range 11 East, thence continue southeastward along the North Boundary line of said abandon Railroad in Section 4 of Township 9 South, Range 11 East to the intersection of said North Boundary Line of abandon Railroad with the East Boundary line of said Section 4 of Township 9 South. Range 11 East, thence run southward along the East Boundary Line of said Section 4 and Sections 9.16 and 21, all being part of Township 9 South, Range 11 East to the Southeast (SE) Corner of said Section 21 of Township 9 South, Range 11 East, thence run westward along South Boundary Line of said Section 21 and Sections 20 and 19, all being part of Township 9 South, Range 11 East, thence continue westward along the South Boundary Line of Section 24 of Township 9 South, Range 10 East to the Southwest (SW) Corner of said Section 24

of Township 9 South, Range 10 East, thence run southward along the West Boundary Line

ORDER NO. PSC-96-0753-FOF-EC DOCKET NO. 960343-EC PAGE 27

> of Sections 25 and 36 of Township 9 South, Range 10 East and continue southward along the West Boundary Line of sections 1, 12, 13, 24, 25 and 36 of Township 10 South, Range 10 East to the Northwest (NW) Corner of Section 1 of Township 11 South, Range 10 East, thence run westward along the North Boundary Line of Sections 2, 3, 4, 5 and 6 of Township 11 South, Range 10 East to the Northwest (NW) Corner of said Section 6 of Township 11 South, Range 10 East, thence run southward along the West Boundary Line of said Section 6 and sections 7 and 18 of Township 11 South, Range 10 East to the Southwest (SW) Corner of said Section 18 of Township 11 South, Range 10 East, thence run eastward along the South Boundary Line of said Section 18 of Township 11 South, Range 10 East to the Northeast (NE) Corner of the West Half (W 1/2) of Section 19 of Township 11 South, Range 10 East, thence run southward along the East Boundary Line of the West Half (W 1/2) of the said Section 19 and portions of Section 30 all being part of Township 11 South, Range 10 East, ENDING at the water line of the Gulf of Mexico. All of the above being part of and in Dixie County, Florida.

> > All references to roads streets, highways and of physical areas locations and objects are as the same as existed on March 1, 1995

ORDER NO. PSC-96-0753-FOF-EC DOCKET NO. 960343-EC PAGE 28

EXHIBIT "B.3"

WRITTEN DESCRIPTION OF THE TERRITORY BOUNDARY OF TRI-COUNTY ELECTRIC COOPERATIVE, INC.

ALL OF THE GEOGRAPHIC AREA OF DIXIE COUNTY, FLORIDA, LYING NORTH AND WEST OF THE BELOW DESCRIBED LINE KNOWN AS THE TERRITORIAL BOUNDARY LINE. IS THE EXCLUSIVE RETAIL ELECTRIC SERVICE AREA OF TRI-COUNTY ELECTRIC COOPERATIVE. INC.

Commence at the Northwest (NW) Corner of Section 6 of Township 8 South, Range 11 East of Dixie County, Florida, at the County Line of Dixie and Lafayette Counties, Florida, for the <u>POINT OF BEGINNING</u> (POB) and run southward along the West Boundary Line of said Section 6 and Section 7, 18 and 19 of Township 8 South, Range 11 East, thence continue southward along the West Boundary Line of Section 30 of Township 8 South, Range 11 East to the intersection of West Boundary Line of said Section 30 of Township 8 South, Range 11 East with the North Boundary Line of said Section 30 of Township 8 South, Range 11 East with the North Boundary Line of abandon Seaboard Coastline Railroad (currently owned by Florida Power Corporation), thence run southeastward along the North Boundary Line of said abandon Railroad in said Section 30 of Township 8 South . Range 11 East to the intersection of the South Boundary Line of Section 29 of Township 8 South, Range

11 East with the North Boundary Line of Said abandon Railroad, thence run eastward along the South Boundary Line of said Section 29 of Township 8 South, Range 11 East to the Southeast (SE) Comer of said Section 29 of Township 8 South, Range 11 East, thence run Southward along East Boundary Line of Section 32, Township 8 South, Range 11 East to the intersection of the East Boundary Line of said Section 32 of Township 8 South. Range 11 East with the North Boundary Line of the said abandon Seaboard Coastline Railroad, thence run southeastward along the North Boundary Line of said abandon Railroad in Section 33 of Township 8 South, Range 11 East, thence continue southeastward along the North Boundary line of said abandon Railroad in Section 4 of Township 9 South, Range 11 East to the intersection of said North Boundary Line of abandon Railroad with the East Boundary line of said Section 4 of Township 9 South. Range 11 East, thence run southward along the East Boundary Line of said Section 4 and Sections 9,16 and 21, all being part of Township 9 South, Range 11 East to the Southeast (SE) Corner of said Section 21 of Township 9 South, Range 11 East, thence run westward along South Boundary Line of said Section 21 and Sections 20 and 19, all being part of Township 9 South, Range 11 East, thence continue westward along the South Boundary Line of Section 24 of Township 9 South, Range 10 East to the Southwest (SW) Corner of said Section 24