Geenlas

### BEFORE THE FLORIDA PUBLIC SERVICE COMMISSION

IN RE: Application of NORTH SUMTER	)	
UTILITY COMPANY, L.L.C. for original	)	
Water and Wastewater Certificates in	)	
Sumter County, Florida	) DOCKET NO.	010859-65
	)	

North Sumter Utility Company, L.L.C., by and through its undersigned attorneys and pursuant to Section 367.045, Florida Statutes and Rule 25-30.034, Florida Administrative Code, hereby applies for an original certificate to operate a water and wastewater utility in Sumter County, Florida, and submits the following information:

### PART I APPLICANT INFORMATION

A. The full name, address and telephone number of the Applicant:

North Sumter Utility Company, L.L.C. 1100 Main Street The Villages, FL 32159

B. The name, address and phone number of the person to contact concerning this application:

Martin S. Friedman, Esquire Rose, Sundstrom & Bentley, LLP 2548 Blairstone Pines Drive Tallahassee, Florida 32301 (850) 877-6555 (850) 656-4029 fax e-mail: mfriedman@rsbattorneys.com

C. The Applicant is a Florida limited liability corporation created on February 6, 2001.

DOCUMENT NUMBER-DATE

07564 JUN 185

D. (1) The name and address of the manager is as follows:

The Villages of Lake Sumter, Inc., a Florida corporation 1100 Main Street The Villages, FL 32159

The officers of that corporation are:

Gary Morse, President Mark Morse, Vice President Dewey Burnsed, Secretary John Wise, Treasurer

(2) The names of the members are as follows:

Mark G. Morse Irrevocable Trust (a)	12.75%
Tracy Mathews Irrevocable Trust (a)	12.75%
Jennifer Parr Irrevocable Trust (a)	12.75%
H. Gary Morse (a)	12.75%
Other (b)	<u>49.00%</u>
	100.00%

- (a) Mark Morse, Tracy Mathews and Jennifer Parr each own approximately 33% of The Villages of Lake-Sumter, Inc. ("The Villages"). They are the children of H. Gary Morse, who votes their trusts. H. Gary Morse is the President and CEO of The Villages.
- (b) The 49% is held by 30 individuals either employed or affliilated with The Villages, with no one owning more than 2.75%.

### PART II. NEED FOR SERVICE

A. The territory proposed to be served by Applicant is owned or controlled by a related party which intends to develop the property as a Planned Unit Development as an expansion of The Villages of Sumter DRI Master Plan. The only other utilities nearby are Little Sumter Utility Company, which is an affiliated party, and the City of Wildwood. It has been determined that due to limited capacities and the remote location from the proposed service area it is more financially feasible to construct new water and wastewater plants than to expand those of Little Sumter Utility Company. The City of Wildwood has indicated that it will not provide service in the proposed service territory.

B. To the best of Applicant's knowledge, the provision of service will be consistent with the water and wastewater sections of local comprehensive plan, as approved by the Department of Community Affairs. See attached Exhibit "A".

### PART III. SYSTEM INFORMATION

### A. WATER AND WASTEWATER

- B. (1) The Applicant proposes to provide potable water and wastewater service within the entire service area and when sufficient effluent is available, reuse for irrigation purposes to landscaped common areas and golf courses.
  - (2) The ultimate build out of the service area will be approximately 12,700 total dwelling units with a mix of housing types, including single family detached and attached conveniently built retirement homes. Also included are various commercial and recreational land uses in centralized locations supporting the residentialneighborhoods, including mail pickup facilities, golf course clubhouse, neighborhood shopping centers, hotel, theaters, convention/performing arts center, institutional/educational uses and office space. The first phase will consist of 6,675 dwelling units to be developed in 2003 through 2007. The second phase is 6,024 dwelling units with the total build out expected by 2011. The number of ERCs proposed to be served by meter size and customer class by phase is attached hereto as Exhibit "B".
  - (3) Attached as Exhibit "C" is a schedule showing the line and treatment facilities capacities.
  - (4) Attached as Exhibit "D" is a description of the water and wastewater treatment facilities.
  - (5) Construction of the Phase I water and wastewater facilities is scheduled to commence in 2002 and be substantially complete in 2004. Construction of Phase II water and wastewater facilities is scheduled to commence in 2007 and completed in 2008.
  - (6) Attached as Exhibit "E" is a copy of a contract by which the Applicant acquire the real estate upon which the water and wastewater plants are to be located.

### PART IV - FINANCIAL AND TECHNICAL INFORMATION

- A. (1) Financial Ability. The Applicant is an affiliated party of the developer of the service area and, as such, will provide necessary start up funding as well as funds sufficient to cover operation shortfalls during its initial years of inception. Evidence that such funding will be available is shown by the experience with Little Sumter Utility Company which was started and is controlled by the same affiliated party. Attached as Exhibit "F" is a letter from The Villages of Lake-Sumter, Inc. committing the necessary financial support, including a copy of its most recent financial statements.
  - (2) Technical Ability. The Applicant has retained the following professionals with regard to the construction, operation, and regulation of its water and wastewater systems:

Farmer, Barley & Associates, Inc. - engineers Operations Management International, Inc. - operations Cronin, Jackson, Nixon & Wilson - financial Rose, Sundstrom & Bentley, LLP - legal

B. Attached as Exhibit "G" is the Special Report prepared by Cronin, Jackson, Nixon & Wilson setting forth the required financial information.

### PART V RATES AND TARIFFS

A. The original and two copies of water and wastewater tariffs containing all rates, classifications, charges, rules and regulations is attached hereto as Exhibit "H".

### PART VI TERRITORY DESCRIPTION AND MAPS

### A. TERRITORY DESCRIPTION

An accurate description, using township, range and section references as specified in Rule 25-30.030(2), Florida Administrative Code, of the territory the utility is currently serving is attached hereto as Exhibit "I".

### B. TERRITORY MAPS

One copy of an official county tax assessment map or other map showing township, range and section with a scale such as 1: = 200' or 1'' = 400' on

which the proposed territory is plotted by use of metes and bounds or quarter sections and with a defined reference point of beginning is attached hereto as Exhibit "J".

### C. SYSTEM MAPS

One copy of detailed map(s) showing proposed lines, facilities and the territory to be served is attached hereto as Exhibit "K".

### PART VII NOTICE OF ACTUAL APPLICATION

- A. Attached as Exhibit "L" is an affidavit that the notice of actual application was given in accordance with Section 367.045(1)(a), Florida Statutes, and Rule 25-30.030, Florida Administrative Code, by regular mail to the following:
  - 1. the governing body of the municipality, county or counties in which the system or territory proposed to be served is located;
  - 2. the privately owned water utility that holds a certificate granted by the Public Service Commission and that is located within the county in which the utility or the territory proposed to be served is located;
  - 3. if any portion of the proposed territory is within one mile of a county boundary, the utility shall notice the privately owned utilities located in the bordering counties and holding a certificate granted by the Commission;
  - 4. the regional planning council;
  - 5. the Office of Public Counsel;
  - 6. the Public Service Commission's Director of Records and Reporting;
  - 7. the appropriate regional office of the Department of Environmental Protection; and
  - 8. the appropriate water management district;
- B. An affidavit (including a copy of the Notice), which will be filed as Late Filed Exhibit "M" is the notice of actual application was given in accor-

dance with Rule 25-30.030, Florida Administrative Code, by regular mail or personal delivery to each customer of the system.

C. Immediately upon completion of publication, Applicant will file an affidavit that the notice of actual application was published once a week in a newspaper of general circulation in the territory in accordance with Rule 25-30.030, Florida Administrative Code. A copy of the proof of publication shall accompany the affidavit and will be filed as Late Filed Exhibit "N".

### PART VIII FILING FEE

Indicate the filing fee enclosed with the application:

\$3,000.00 for water and \$3,000.00 for wastewater. Total \$6,000.00.

Respectfully submitted on this 18th day of June, 2001, by:

ROSE, SUNDSTROM & BENTLEY, LLP 2548 Blairstone Pines Drive Tallahassee, Florida 32301 (850) 877-6555

By LUVENS. P. Andu MARTIN S. FRIEDMAN

lsu\nsorgcertificate.app



### CARLTON FIELDS

ATTORNEYS AT LAW

215 SOUTH MONROE STREET, SUITE SOO TALLAHASSEE, FLORIDA 32301-1866 TEL (850) 224-1585 FAX (850) 222-0398

MAILING ADDRESS: POST OFFICE DRAWER 190 TALLAHASSEE, FL 32302-0190

June 18, 2001

F. Marshall Deterding Rose, Sundstrom And Bentley 2548 Blairstone Pine Dr. Tallahassee, Florida 32301

> Consistency of PSC Application with Sumter County Comprehensive Plan Re:

Dear Mr. Deterding:

John Parker has requested that I evaluate the consistency of your application to the Public Service Commission with the provisions of the Sumter County Comprehensive Plan. As I understand that application, North Sumter Utility Company plans to construct a water and wastewater system that will provide service to an area in Sumter County being developed by the Villages of Lake-Sumter, Inc., within the Villages of Sumter DRI.

Pursuant to the Villages of Sumter DRI application submitted to Sumter County on September 24, 1999, I made an evaluation in that submittal to insure consistency of the Villages of Sumter DRI Master Plan with the Sumter County Comprehensive Plan. The Sumter County Comprehensive Plan requires the provision of central water and sewer service by the Developer within the Planned Unit Development (PUD) land use designation, which was requested concurrently with the DRI-ADA. Provision of central water and sewer service was incorporated into the DRI development order and provided for in the Developer's master plan for the project.

I have again reviewed the Master Plan and the Development Order issued on May 9, 2000 by the Sumter County Commission for the Villages of Sumter DRI. Based on the representations in the Master Plan and the DRI-ADA and the development order, the provision of water and wastewater service as represented in the PSC application is consistent with the Future Land Use and the Utilities subelements of the Sumter Comprehensive Plan.

The Development Order and the underlying plan amendment are currently in effect, although still subject to a possible judicial appeal. The plan amendment reclassified the Villages of Sumter area as Planned Unit Development on the Future Land Use Map and extended the Urban Expansion Area boundary to include the Villages of Sumter. The plan amendment was approved by the Sumter County Board of County

SILICON VALLEY

TAMPA ORLANDO TALLAHASSEE

WEST PALM BEACH

ST. PETERSBURG

F. Marshall Deterding June 18, 2001 Page Two

Commissioners on May 9, 2000 at the same hearing at which the DRI-ADA Development Order was approved. The amendment was transmitted to the Department of Community Affairs which subsequently found the plan amendment in compliance with State statutes and published a Notice of Intent (NOI) to that effect in the Sumter County Times on June 29, 2000.

Within the statutory limit of 21 days, the comprehensive plan amendment was challenged pursuant to Chapter 120, <u>Florida Statutes</u> by several Sumter County residents. An administrative hearing was subsequently held on December 6-7, 2000 in Sumter County. The parties submitted Proposed Recommended Orders and a Recommended Order (RO) from the administrative law judge was issued on February 20, 2001. The parties filed exceptions to the RO and these were reviewed by the Department of Community Affairs and the Department issued a Final Order on May 23, 2001.

The Final Order upheld the position of Sumter County and The Villages of Sumter on all issues raised by the plaintiffs and found the Comprehensive Plan Amendment in compliance with State statutes. This finding makes the DRI Development Order and the Comprehensive Plan Amendment effective. However, the plaintiffs have the option of appealing the Final Order to the First or Second District Court within 30 days of the date of the Final Order or by June 22, 2001. If not appealed within the 30 day time limit, the Final Order stands and adjudication is complete.

If you need further information or clarification, please contact me.

Sincerely,

Jackson É. Sullivan, AICP

Designated Agent

cc: John Parker

# WATER EQUIVALENT RESIDENTIAL CONNECTIONS (ERC's) BY METER SIZE

### PHASE I 2003-2007

METER SIZE	ERC's	CUMULATIVE ERC's
5/8"	6,675	6,675

### COMMERCIAL

METER SIZE	ERC's	CUMULATIVE ERC's
5/8"	84	84
1"	504	588
1 ½"	192	780
2"	216	996
3"	264	1,260
4"	180	1,440

### PHASE II 2008-2014

### RESIDENTIAL

METER SIZE	ERC's	CUMULATIVE ERC's
5/8"	6,025	12,700

### COMMERCIAL

METER SIZE	ERC's	CUMULATIVE ERC's
5/8"	196	1,636
1"	1,176	2,812
1 ½"	448	3,260
2"	504	3,764
3"	616	4,380
4"	420	4,800



The equivalent residential connections (ERC) for water demands and wastewater flows is required to be defined to assist in the Public Service Commission's review of NSU. Water demands and wastewater flows were estimated based on a unit demands of 66 gpcd and 61 gpcd, respectively for annual average conditions. The 66 gpcd unit water demand was based on total residential and unaccounted-for water. The estimated water demand for each category of water use is defined in the NSU Preliminary Engineer's Report dated March, 2001. For NSU, one ERC is defined as one dwelling unit with an annual average water demand of 125 gpd (66 gpcd multiplied by 1.9 persons per dwelling unit). The wastewater flow generated from one ERC is 116 gpd based on the wastewater unit flow of 61 gpcd multiplied by 1.9 persons per dwelling unit.

### LINES & TREATMENT FACILITIES CAPACITIES

### PHASE I

### WATER

The proposed Phase I capacity of the water treatment plant and associated distribution system will be designed and constructed to supply the maximum daily demand plus fire flows or peak hour flows whichever is greater. This will be adequate to supply the Phase I annual average daily flow of 0.897 mgd and the expected 8,115 equivalent residential connections.

### WASTEWATER

The proposed Phase I capacity of the wastewater treatment plant and associated collection system will be designed and constructed to accept the maximum month average daily flow. This will be adequate to provide collection and treatment for the Phase I annual average daily flow of 0.748 mgd and the expected 7,451 equivalent residential connections.

### PHASE II

### WATER

The proposed Phase II capacity of the water treatment plant and associated distribution system will be designed and constructed to supply the maximum daily demand plus fire flows or peak hour flows whichever is greater. This will be adequate to supply the total annual average daily flow of 2.189 mgd and the expected 17,500 equivalent residential connections.

### WASTEWATER

The proposed Phase II capacity of the wastewater treatment plant and associated collection system will be designed and constructed to accept the maximum month average daily flow. This will be adequate to provide collection and treatment for the total annual average daily flow of 1.772 mgd and the expected 15,286 equivalent residential connections.



### NSU Water Treatment Plant

The potable water for NSU will be supplied by groundwater. The groundwater supply wells will be located in two areas of the NSU service area, the north central portion and south central portion. Recommended water treatment consists of chlorination and storage. The chlorination system will be used to maintain a disinfectant residual in the distribution system and consist of chlorine cylinder storage and chlorinators. Ground and elevated storage tanks will be constructed to provide water during peak hour demands. The ground storage tank will be equipped with high service pumps to deliver water to customers and maintain adequate distribution system pressure.

### NSU Wastewater Treatment Plant

The goal of the NSU wastewater treatment plant (WWTP) is to treat wastewater to levels acceptable for public-access reuse via golf course irrigation. Backup disposal will be to rapid infiltration basins during wet weather periods or when effluent criteria is not met for golf course irrigation. The planned treatment processes include the following:


- Screening
- · Oxidation ditch with anoxic and aerobic treatment
- Clarification
- Filtration
- · High level disinfection by sodium hypochlorite
- Effluent holding basin prior to golf course irrigation with rapid infiltration basins as a backup disposal method
- Sludge holding
- Sludge dewatering by belt filter press and transport to the Sumter County Compost Facility

The WWTP will be located within the NSU service area. It is planned that the buildout capacity of 2.250 mgd maximum month average day flow (MMADF) will be provided in two 1.125 mgd phases.

### NSU Reuse Facility

The NSU wastewater reuse facility shall be constructed at the wastewater treatment facility site. This facility shall be utilized to transfer treated effluent to lined lakes located throughout the development. The treated effluent generated shall be utilized as a source of irrigation water for golf courses and common landscaped areas within the development. The wastewater reuse facility shall consist of the following components:

- · 1.0 million gallon lined holding pond
- Pumping station consisting of four (4) turbine pumps (low pressure)



Reuse force mains to be constructed from the pump station to the lined lakes

The rapid infiltration basins located at the wastewater treatment facility site will only be utilized during wet weather periods or when the treated effluent does not meet public access reuse requirements as outlined by the FDEP.

THIS SORM HAS BEEN APPROVED BY THE SLORIDA ASSOCIATION OF REALTORS® AND THE FLORIDA BAR

					, ,						× .								•					-	-		
	•	-	,,,,,,,,,,,,,,,,,,,,,,,,,,,,,,,,,,,,,,,	ì			-	7	$\overline{}$			П		-	7	т		•		т.	-		77	7	v	-	_
•	✓.	<u>ه</u> ۱.	14 1		•	-	•	.~	<b>8</b> 1		. ~	١.١			и.	١,		•		•	1.3		4 :		٠.	. 7	: 10
		. 1		1.1	-		-	7	.,	1.		/ <u>-</u>	1 7	Ď	-	ь.	,,			•,	١,	<b>.</b> •	, ,		• 1	•)	v,
۸.	•			_	_	_		_	_	-		_			_				-	_	_	•	_	_	-	-	-
						200			٠.		20.0														ж.	-	- 0

\*90 Name 91

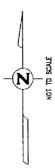
Cooperating Brokers, If any



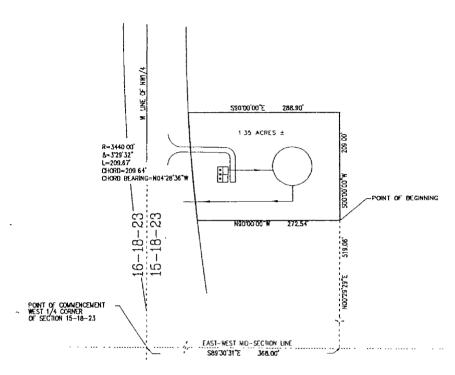
1 PAF	THE VILLACES OF LAKE-SUMTE					("Seller"),
ol (o	1100 Main Street, The Village North Sumter Utility Compa		159		(Phone	)
and	1100 Main Street, #211, The Vi	llages, Florid	a 32159		(Phone	("Buye
here for S	1100 Main Street, #211, The Vi by agree that Seller shall sell and Buyer shall buy the following tale and Purchase and any riders and addenda ("Contract") DESCRIPTION:					
	(a) Legal description of the Real Property localed inSU	mterc	ounty, Florida. <u>See a</u>	<u>ttached</u>	Exh <u>ibit A</u>	
	(b) Street address city, zip of the Property is					
	(c) Personal Property					
II	PURCHASE PRICE PAYMENT:		*1		s	153,630_00
	(a) Deposit held in escrow by McLin & Burnsed				· \$ _	1.000.00
	(b) Additional escrow deposit to be made to Escrow Agent with (c) Subject to AND assumption of existing mortgage in good s		e Date (see Paragraph Ifi) in the	amount of		
			roximate present principal balar	nce of	s_	
	[d] New mortgage linancing with a Lender (see Paragraph IV) [a] Purchase money mortgage and note to Seller (see rider for	) in the amount of				
	[e] Purchase money mortgage and note to Seiler (see rider for (i) Other	r terms) in the amount of _		<u> </u>	. S _	
	(g) Balance to close by U.S. cash or LOCALLY DRAWN cashie	er's or official bank check(s).	, subject to adjustments or prora			152,630.00
III	TIME FOR ACCEPTANCE OF OFFER; EFFECTIVE DATE, F	ACSIMILE II this offer is n	of executed by and delivered to	all parties OR 8	ACT OF EXECUTION	ON communicated in write
exe	betting parties include Buyer and Seller or each of the respective signed this offer A facsimile copy of this Contract and any sign	ve brokers or allorneys. Th	e date of Contract ("Effective Di	ale') will be the	date when the last	one of the Buyer and Se
nas IV	signed this other a facsimile copy of this Contract and any sign	HAILIES HERBON SHAIL DE CON	isidered for all purposes as an	onginai		
	$\sum_{i=1}^{n} \{a\}$ This is a cash transaction with no contingencies for fine $\sum_{i=1}^{n} \{b\}$ This Contract is conditioned on Buyer obtaining a writte	ancing,	days after Effective Date	ION ICHECK OF	U V ONE) (Taliva	ud 🗀 an admistable or C
	ixed or adjustable rate loan in the principal amount of \$ principal amount and for a term of years Buyer will rin.	at an ini	days (5 days if left black) after	%, discour	nt and origination fe	es not to exceed
	commitment and thereafter to satisfy terms and conditions of t	the commitment and close ti	he loan. Buyer shall pay all loan	expenses If Bu	yer fails to obtain a c	commitment or fails to wa
	Buyer's rights under this subparagraph within the time for obtained either party thereafter, by written notice to the other, may	cancel this Contract and Bi	eyer shall be refunded the depo-	sil(s), or		, , , , ,
	(c) The existing mortgage, described in Paragraph II(c) about	ove, has U a variable inte	rest rate, or 🔲 a fixed interest	rate of%	each mortgages s	tating the principal balar
	interest rates are subject to increase, if increased, the rate sh					
	interest rates are subject to increase, if increased, the rate shipmethod of payment, interest rate and status of mortgage or all of Buyer by the mortgagee for assumption, then Buyer shall pr	uthorize Buyer or Closing A romptly obtain the necessar	Agent to obtain the same. If Buy ny application and diligently com	er has agreed plete and return	it to the mortgages	Any mortgagee charge
	interest rates are subject to increase, it increased, the rate shorehold of payment, interest rate and status of mortgage or a of Buyer by the mortgagee for assumption, then Buyer shall princt to exceed S (1% of amount a are not in accordance with the terms of this Contract or morts.	uthorize Buyer or Closing A romptly obtain the necessar assumed if left blank), shall gagee makes a charge in e	Agent to obtain the same. If Buy ry application and diligently com be paid by Buyer. If Buyer is n excess of the stated amount, Se	er has agreed plete and return of accepted by	it to the mortgages mortgages or the re	Any mortgagee charge
! !	interest rates are subject to increase, if increased, the rate st method of payment, interest rate and status of mortgage or at of Buyer by the mortgagee for assumption, then Buyer shall grinot to exceed S (1% of amount a are not in accordance with the terms of this Contract or mortgother party unless either elects to pay the increase in interest.	uthorize Buyer or Closing A romptly obtain the necessar assumed if left blank), shall gagee makes a charge in e rate or excess mongage cl	Agent to obtain the same. If Buy ry application and diligently com- be paid by Buyer. If Buyer is n xcess of the stated amount, Se harges.	er has agreed plete and return of accepted by flier or Buyer m.	n it to the mortgages mortgages or the re ay rescind this Cont	e Any mortgagee charge equirements for assumpt tract by written notice to
V	interest rates are subject to increase, it increased, the rate st method of payment, interest rate and status of mortgage or at of Buyer by the mortgagee for assumption, then Buyer shall princt to exceed S (1% of amount a are not in accordance with the terms of this Contract or mortgother party unless either elects to pay the increase in interest TITLE EVIDENCE A least 10 (asys before closing date, (Capacidate, CAESCA ONLY ONE).	uthorize Buyer or Closing A compily obtain the necessar issumed if left blank), shall gagee makes a charge in e rate or excess mortgage of CHECK ONLY ONE; M See	Agent to obtain the same. If Buy ry application and diligently com- be paid by Buyer. If Buyer is in excess of the stated amount, Se harges. Iller shall, at Seller's expense, di with lightly comes of assignment.	ver has agreed in the property of accepted by interesting the property of the property of the less of	n it to the mortgages mortgages or the re ay rescind this Conf or Buyer's attorney, or	e Any mortgagee charge equirements for assumpt fract by written notice to or Buyer shall at Buyer
i i i i i i i i i i i i i i i i i i i	interest rates are subject to increase, it increased, the rate st method of payment, interest rate and status of mortgage or at of Buyer by the mortgagee for assumption, then Buyer shall princt to exceed S (1% of amount a are not in accordance with the terms of this Contract or mortgother party unless either elects to pay the increase in interest TITLE EVIDENCE A least 10 (asys before closing date, (Capacidate, CAESCA ONLY ONE).	uthorize Buyer or Closing A compily obtain the necessar issumed if left blank), shall gagee makes a charge in e rate or excess mortgage of CHECK ONLY ONE; M See	Agent to obtain the same. If Buy ry application and diligently com- be paid by Buyer. If Buyer is in excess of the stated amount, Se harges. Iller shall, at Seller's expense, di with lightly comes of assignment.	ver has agreed in the property of accepted by interesting the property of the property of the less of	n it to the mortgages mortgages or the re ay rescind this Conf or Buyer's attorney, or	e Any mortgagee charge equirements for assumpt fract by written notice to or Buyer shall at Buyer
v exp own	Interest rates are subject to increase, if increased, the rate st method of payment, interest rate and status of mortgage or at of Buyer by the mortgagee for assumption, then Buyer shall princt to exceed S (1% of amount a are not in accordance with the terms of this Contract or mortgoner party unless either elects to pay the increase in interest TITLE EVIDENCE: At least 10 days before closing date, (Cense obtain (CHECK ONLY ONE) abstract of title, or a strong other party than 3 CLOSING OATE: This remarkation that the Boscoth of the Well RESTRICTIONS; EASEMENTS, LIMITATIONS. Buyer shall it	utharize Buyer or Clasing A rompily obtain the necessar issumed if left blank), shall pagee makes a charge in e rate or excess mongage of CHECK ONLY ONE) 例 Se tile insurance commitment ( BO days of Flot the committee to compre take title subject to compre	Agent to obtain the same. If Buy application and diligentily combe paid by Buyer. If Buyer is nixcess of the stated amount, Seharges liter shall at Seller's expense, driving logical copies of instrumer ida Public Services in the state of the state of the same paid.	ver has agreed plete and return of accepted by diler or Buyer on allower to Buyer on the list hated as excepted by the list hated by	n it to the mortgages mortgages or the rial ay rescind this Conference of Buyer's attorney, a spinons attached the SSION ISSUSCENE OF THE SECOND STATES OF T	Any mortgagee charge equirements for assuring tract by written notice to or Buyer shall at Buyer ereio) and, aher closing. If ne Buyer are provisions of this Contract or requirements imposed
v exp own Vt VII, gov utilit	interest rates are subject to increase, if increased, the rate st method of payment, interest rate and status of mortgage or at of Buyer by the mortgage for assumption, then Buyer shall great not to exceed S (1% of amount a are not in accordance with the terms of this Contract or mortgother pany unless either elects to pay the increase in interest TITLE EVIDENCE: At least 10 days before closing date, (Central State of Check ONLY ONE) abstract of title, or Williems policy of little insurance. Closing within 3 CLOSING OATE: This Addition tracking within 3 CLOSING OATE: This Addition tracking the Cost of the control of the cost of the co	utharize Buyer or Clasing A rompily obtain like necessar issumed if left blank), shall pagee makes a charge in e rate or excess mangage of CHECK ONLY ONE; Settle insurance commitment (DO days of Flore to the common like title subject to compre blake trille subject to compre like to otherwise common lies to real properly lines and	Agent to obtain the same. If Buy application and diligently combe paid by Buyer II Buyer is nixcess of the stated amount, Seharges the stated amount, Seharges the state of th	ver has agreed plete and return of accepted by eller or Buyer meliver to Buyer on the historian street as except the second of t	n to the mortgage mortgage or the ring rescind this Color of Buyer's attorney, experienced to the state of the SSION ISSUE SOUTH STATE OF THE STATE	Any mortgagee charge equirements for assuring tract by written notice to or Buyer shall at Buyer erelo) and, after closing, ting Buyer a Buyer are provisions of this Contract requirements imposed without right of entry, put 2 feet in width as to the state.
V exp own Vt VII, gov utilit fine:	interest rates are subject to increase, if increased, the rate stimethod of payment, interest rate and status of mortgage or a of Buyer by the mortgage for assumption, then Buyer shall princt to exceed S (1% of amount a are not in accordance with the terms of this Contract or mortgother party unless either elects to pay the increase in interest TITLE EVIDENCE: At least 10 asys before closing date, (Canse obtain (CHECK ONLY ONE) abstract of title, or Walter's policy of little insurance. **Closing within 3 CLOSING DATE: This remarkable his tibe before the Well RESTRICTIONS; EASEMENTS, LIMITATIONS. Buyer shall it immental authority restrictions and matters appearing on the year assements of record leasements are to be located contiguous unless otherwise stated herein) taxes for year of closing a tode that there exists at closing no violation of the foregoing at	utharize Buyer or Closing a rompily obtain line necessar issumed if left blank), shall pagee makes a charge in e rate or excess mongage of DHECK ONLY ONE) Selle insurance commitment (	Agent to obtain the same. If Buy application and diligentily combe paid by Buyer. If Buyer is nixcess of the stated amount, Seharges.  Iller shall at Seller's expense, diwith legible copies of instrumer ida Public Servider Services. It seharges are land use plans, zoning to the subdivision, outstanding on on more than 10 feet in width a urned mortgages and purchase Property for.	per has agreed plete and return of accepted by diler or Buyer on aliver to Buyer on this histed as exc. C.C. CONTROL SUMMERS As a control of the summer of t	n it to the mortgages mortgage or the ri vay rescind this Coni or Buyer's attorney, appirons attached the SSION ISSU SAMULTANDAY Other robibitions and other rights of record front lines and 7 1% ges, if any (if addition	a Any mortgagee charge equirements for assuring tract by written notice to or ☐ Buyer shall at Buyer shell at Buyer shall at Buyer shell and the closing.  If In Buyer a shell at Buyer are provisions of this Contract or requirements imposed without right of entry, but 2 feet in width as to the sonal items, see addendururposed.
v exp own Vt VII. gov utilit fines prov VIII. and	interest rates are subject to increase, it increased, the rate should not open an interest rate and status of mortgage or a of Buyer by the mortgage for assumption, then Buyer shall print to exceed \$\$ are not in accordance with the terms of this Contract or mortgolier party unless either elects to pay the increase in interest TITLE EVIDENCE: At least 10 days before closing date, (Charles obtain (CHECK ONLY ONE) 11 abstract of tittle, or 02 interest of the properties of the contract of the	utharize Buyer or Clasing a rompily obtain line necessar issumed if left blank), shall pagee makes a charge in e rate or excess mortgage of CHECK ONLY ONE) & Selte insurance commitment ( lower of the commitment	Agent to obtain the same. If Buy application and diligentily combe paid by Buyer. If Buyer is nixcess of the stated amount, Seharges that a Seller's expense, diwith legible copies of instrumented and the state of the subdivision, outstanding of not more than 10 feet in width a umand mortages and purchase property for suit if Property is intended to be accupancy of Property to Buyer.	plete and return of accepted by plete and return of accepted by aller or Buyer on all plete as excepted as excepte	in it to the mortgages or mortgage or the ray rescind the ray of the ray rescind the ray rescind the ray rescind the ray rescind the ray of the ray rescind the ray rescind the ray of the ray rescind the ray of the ray rescind the ray of the ray of the ray rescind the ray of the ray rescind the ray of	a Any mortgagee charge equirements for assumpt tract by written notice to or ☐ Buyer shall at Buyer sicilo and, after closing, iting Buyer a repositions of this Contract requirements imposed without right of entry, put 2 feet in width as to the sonal items, see addendum purposet, the stated herein it occupars the coupar stated herein it occupars.
V exprover VIII. gov utilit fine: prov VIII. and	interest rates are subject to increase, if increased, the rate st method of payment, interest rate and status of mortgage or at of Buyer by the mortgage for assumption, then Buyer shall print to exceed S (1% of amount a are not in accordance with the terms of this Contract or mortgother party unless either elects to pay the increase in interest TITLE EVIDENCE: At least 10 days before closing date, (Cense obtain (CHECK ONLY ONE) abstract of title, or Os interest policy of little insurance. Closing within 3 CLOSING OATE: This Amartha Market Doseand field the existing the state of the search of the s	utharize Buyer or Closing a rompily obtain lihe necessar issumed if left blank), shall pagee makes a charge in e rate or excess mongage of DHECK ONLY ONE) Selle insurance commitment (	Agent to obtain the same. If Buy application and diligentily combe paid by Buyer. If Buyer is nixcess of the stated amount, Se harges.  Iller shall at Seller's expense, diwith legible copies of instrumer in the Public Services. It is shall at Seller's expense, diwith legible copies of instrumer in the Public Services. It is shall at Seller's expense, and in the subdivision, outstanding of not more than 10 leet in width a umed mortgages and purchase Property for solutions of the Subdivision, solutions of the subdivision, outstanding of not more than 10 leet in width a umed mortgages and purchase Property for solutions, shall be responsible are suppancy, shall be responsible are suppancy, shall be responsible are suppared.	plete and return of accepted by plete and return of accepted by aller or Buyer on all plete as excepted as excepte	in it to the mortgages or mortgage or the ray rescind the ray of the ray rescind the ray rescind the ray rescind the ray rescind the ray of the ray rescind the ray rescind the ray of the ray rescind the ray of the ray rescind the ray of the ray of the ray rescind the ray of the ray rescind the ray of	a Any mortgagee charge equirements for assumpt tract by written notice to or ☐ Buyer shall at Buyer sicilo and, after closing, iting Buyer a repositions of this Contract requirements imposed without right of entry, put 2 feet in width as to the sonal items, see addendum purposet, the stated herein it occupars the coupar stated herein it occupars.
v expo own VI VII. gov utilit fine: prov VIII. and is to to h	Interest rates are subject to increase, if increased, the rate st method of payment, interest rate and status of mortgage or as of Buyer by the mortgage for assumption, then Buyer shall print to exceed S (1% of amount a are not in accordance with the terms of this Contract or mortgother party unless either elects to pay the increase in interest TITLE EVIDENCE: At least 10 days before closing date, (Cense obtain (CHECK ONLY ONE) abstract of title, or 03 liters policy of little insurance. Closing within 3 CLOSING OATE: This Amade in Microbia Control of the remember of the control of the	utharize Buyer or Clasing a rompily obtain like necessar issumed if left blank), shall pagee makes a charge in e rate or excess mangage of CHECK ONLY ONE) Settle insurance commitment (DO days of Florial Settle Se	Agent to obtain the same. If Buy application and diligentily combe paid by Buyer. If Buyer is in xxcess of the stated amount, Se harges the stated amount, Se harges the state of the state	ner has agreed plete and return of accepted by filer or Buyer on this haled as exc. CC CONTRIL CONTRI	in to the mortgages mortgage of the ringy rescind this contained and respect to the ringy rescind this contained and respect to the respect t	Any mortgagee charge equirements for assuring tract by written notice to or Buyer shall at Buyereio) and, after closing, the Buyer and are provisions of this Contract requirements imposed without right of entry, but 2 feel in width as to the sonal items, see addenduring purpose, the lact and terms their stated herein it occupared the provisions of the sonal items, and shall be deem
v expo own VI VII. gov utilit fine: prov VIII. and is to to h	Interest rates are subject to increase, if increased, the rate stimethod of payment, interest rate and status of mortgage or a of Buyer by the mortgage or a sumption, then Buyer shall princt to exceed S (1% of amount a are not in accordance with the terms of this Contract or mortgother party unless either elects to pay the increase in interest TITLE EVIDENCE: At least 10 asystem to the increase in interest TITLE EVIDENCE: At least 10 asystem to the increase in interest TITLE EVIDENCE: At least 10 asystem to the increase in interest CHOSING OATE: The interest of the increase in interest of the increase or interest in the interest of the increase o	utharize Buyer or Clasing & compily obtain line necessar issumed if left blank), shall pagee makes a charge in e rate or excess mangage of CHECK ONLY ONE). Settle insurance commitment (DO days of Florible Society of Settle insurance commitment (Settle Society of Settle Society of Settle Insurance common line) to the society of Settle	Agent to obtain the same. If Buy application and diligently combe paid by Buyer. If Buyer is in xxcess of the stated amount, Se harges liter shall at Seller's expense, driving the shall be responsible at the sh	ner has agreed plete and return of accepted by filer or Buyer on the New York of the New York	in to the mortgages mortgage of the ring rescind this Contained and results of the contained and results of the contained and results of the contained and results of record front lines and 7 1/2 ges, if any (if additional and results of record front lines and results of record front lines and results of record front lines and results of the contained beyond closing guidess otherwise intenance from that provisions of this Condensate Condensate Condensate Condensate results are results of the condensate resul	Any mortgagee charge equirements for assuring tract by written notice to or Buyer shall at Buyereio) and, after closing, the Buyer and are provisions of this Contract requirements imposed without right of entry, but 2 feel in width as to the sonal items, see addenduring purpose, the lact and terms their stated herein it occupared the provisions of the sonal items, and shall be deem
v expo own VI VII. gov utilit fine: prov VIII. and is to to h	interest rates are subject to increase, if increased, the rate should not opyment, interest rate and status of mortgage or a of Buyer by the mortgage for assumption, then Buyer shall print to exceed \$\$ in accordance with the terms of this Contract or mortgoling pany unless either elects to pay the increase in interest TITLE EVIDENCE: At least 10 days before closing date, (Chesco obtain (CHECK ONLY ONE) 11 abstract of tittle, or 02 if er's policy of little insurance. **Closing within 3 CLOSING OATE: This final title before the before	utharize Buyer or Clasing & compily obtain line necessar issumed if left blank), shall pagee makes a charge in e rate or excess mangage of CHECK ONLY ONE). Settle insurance commitment (DO days of Florible Society of Settle insurance commitment (Settle Society of Settle Society of Settle Insurance common line) to the society of Settle	Agent to obtain the same. If Buy application and diligentily combe paid by Buyer. If Buyer is in access of the stated amount, Se harges liter shall at Seller's expense, diwith legible copies of instrumerrida Public Services In the shall at Seller's expense, diwith legible copies of instrumerrida Public Services In the shall at Seller's expense, do not support to the subdivision, outstanding on the subdivision, outstanding of the subdivision, outstanding of the subdivision, outstanding or under more than 10 leet in width a runned mortgages and purchase Property for but if Property is intended to be accupancy of Property to Buyer supancy, shall be responsible at rivines stated herein institute of the subdivision and addenda shall compare the stated herein institute.	ner has agreed plete and return of accepted by filer or Buyer on the New York of the New York	in to the mortgages mortgage or the roay rescind the road the road the road the road the road rights of record front lines and 7 1% ges, if any (if additionally respectively) and road the road road the road road the road road the road the road road road the road road road road road road road road	a Any mortgagee charge equirements for assumpt tract by written notice to or ☐ Buyer shall at Buyer sicilo and, after closing, iting Buyer a requirements imposed without right of entry, put 2 feet in width as to the sonal items, see addendur purposet, the lact and terms their stated herein it occupar date, and shall be deem ontract in conflict with the
own VI VII, gov utilit fine: prov VIII, and is to to h IX. X.	Interest rates are subject to increase, if increased, the rate st method of payment, interest rate and status of mortgage or a of Buyer by the mortgage or a sumption, then Buyer shall princt to exceed \$	utharize Buyer or Clasing a rompily obtain like necessar issumed if left blank), shall pagee makes a charge in e rate or excess mangage of CHECK ONLY ONE) So bette insurance commitment (100 days of Flori Like Social Admis Williams and subsequent years, assind none prevent use of the cupancy other than Seller, is compared to repeny lines and cone properly lines and and subsequent years, assind none prevent use of the cupancy other than Seller, is cupancy other than Seller or Properly from date of occupancy unless other than other common considerations of the common company unless other than or handwritten provision attached to this Contract)	Agent to obtain the same. If Buy application and diligentily combe paid by Buyer. If Buyer is in access of the stated amount, Se harges liter shall at Seller's expense, do with legible copies of instrumer inda Public Services. In the subdivision, outstanding on the subdivision, outstanding on ontimore than 10 feet in wind in a urned mortgages and purchase Property for up and the subdivision, outstanding or until property is intended to be accupancy of Property to Buyer supancy, shall be responsible armies stated herein ins, inders and addenda shall conceived.	plete and return of accepted by plete and return of accepted by accepted by aller or Buyer on a history of a surface and accepted as accepted as accepted as accepted as accepted as a surface and accepted as to the rear or money mortgal at time of closing at time of closing all printed an accepted at time of closing and liable for maintroi all printed	in to the mortgages mortgage or the roay rescind riths control of the roay rescind riths control of Buyer's attorney, applions attached the SSIOT ISSUS, which and other and rights of record front lines and 7 1% ges, if any (if additionally additionally of the road purious of the road provisions of this Country is a control of the road provisions of this Country is a country of the road purious of this Country is a country of the road purious of this Country is a country of the road purious of the road purious of this Country of the road purious of the road pur	a Any mortgagee charge equirements for assumptract by written notice to or ☐ Buyer shall at Buyersicio) and, after closing;  LINE BLYET are provisions of this Contract or requirements imposed without right of entry, but 2 feet in width as to the sonal items, see addendu purpose, the lact and terms liber stated herein it occupated atte, and shall be deen contract in conflict with the TRUCTION CONTROL LI
own VI VII, gov utilit fine: prov VIII, and is to h IX. X.	Interest rates are subject to increase, it increased, the rate stimethod of opyment, interest rate and status of mortgage or a of Buyer by the mortgage for assumption, then Buyer shall princt to exceed 5 are not in accordance with the terms of this Contract or mortgoling pany unless either elects to pay the increase in interest TITLE EVIDENCE: At least 10 days before closing date, (Clease obtain (CHECK ONLY ONE) days before closing date, (Clease obtain (CHECK ONLY ONE) days before closing date, (Clease obtain (CHECK ONLY ONE) days before closing date, (Clease obtain (CHECK ONLY ONE) days before closing date, (Clease obtain (CHECK ONLY ONE) days before closing date, (Clease obtain (CHECK ONLY ONE) days before closing date, (Clease obtain (CHECK ONLY ONE) days before closing date, (Clease obtain (CHECK ONLY ONE) days before closing date, (Clease obtain (CHECK ONLY ONE) days before closing days days days days days days days days	utharize Buyer or Clasing a rompily obtain like necessar issumed if left blank), shall pagee makes a charge in e rate or excess mangage of HECK ONLY ONE) So settle insurance commitment (100 days of Flori lake title subject to comprepat or otherwise common lists to real property lines and and subsequent years, assind none prevent use of the cupancy other than Seller, is company other than Seller, is company other than Seller is one property irom date of occupancy unless other than the company of t	Agent to obtain the same. If Buy application and diligently combe paid by Buyer. If Buyer is not excess of the stated amount, Se harges liter shall at Seller's expense, do with legible copies of instrumer inda Public Services. In the subdivision, outstanding on the subdivision, outstanding on onthe more than 10 feet in wind in a urned mortgages and purchase Property for upon the subdivision, outstanding or until property is intended to be occupancy of Property to Buyer supancy, shall be responsible an invise stated herein ins, inders and addenda shall company to the subdivision of the subdivision of the subdivision of the subdivision outstanding of the subdivision of th	plete and return of accepted by filer or Buyer on a shifted as except Committed as excepted by filer or Buyer on the shifted as excepted as the shifted as excepted as and more and the rear or money mortgal rented or occup at time of closing	in to the mortgage in mortgage or the romay rescind of the romay rescind the romay rescind the control of Buyer's attorney, applions attached the SSIOT ISSUS SENTED OF THE SSIOT ISSUS ADMINISTRATION OF THE PROPERTY OF THE	a Any mortgagee charge equirements for assumpt ract by written notice to or ☐ Buyer shall at Buyersicio) and, after closing, iting Buyer and provisions of this Contract requirements imposed without right of entry, put 2 feet in width as to the sonal items, see addendu purpose, the lact and terms ther stated herein it occupated attended and shall be deen contract in conflict with the TRUCTION CONTROL LI
own VI VII, gov utiliti prov VIII, and is to ho IX. XX.	Interest rates are subject to increase, if increased, the rate stimethod of oxyment, interest rate and status of mortgage or a of Buyer by the mortgagee for assumption, then Buyer shall print to exceed \$\frac{8}{2}\$ are not in accordance with the terms of this Contract or mortgother pany unless either elects to pay the increase in interest TITLE EVIDENCE: At least \$\frac{10}{2}\$ days before closing date, (Chesch Only One) \$\frac{1}{2}\$ assumed to fittle, or \$\frac{1}{2}\$ till the subject of title, or \$\frac{1}{2}\$ till the subject of the subject of till th	utharize Buyer or Clasing a rompily obtain line necessar issumed if left blank), shall pagee makes a charge in e rate or excess mangage of CHECK ONLY ONE)   Sette insurance commitment (	Agent to obtain the same. If Buy application and diligentily combe paid by Buyer. If Buyer is in xcess of the stated amount, Se harges liter shall at Seller's expense, driving the shall applied to piece of the shall expense of the subdivision, outstanding on the subdivision, outstanding on the subdivision, outstanding on the responsible armond mortgages and purchase Property for buyer supancy, shall be responsible armones stated herein institute of the shall compare the shall compa	re has agreed plete and return of accepted by fler or Buyer on the buyer of the buy	in to the mortgages mortgage or the ringy rescind this Control of Buyer's attorney, appirons attached the SSION ISSU SANDER TO SSION ISSU SSI SSI SSI SSI SSI SSI SSI SSI SS	a Any mortgagee charge equirements for assumpt fract by written notice to receive the contract by written notice to or ☐ Buyer shall at Sontal the shall shall shall be shall the shall shall be deen ontract in conflict with the TRUCTION CONTROL LINE TO THE SHALL S
own VI VII, gov utilit fine: prov VIII, and is to h IX. X.	Interest rates are subject to increase, if increased, the rate stimethod of payment, interest rate and status of mortgage or a of Buyer by the mortgage or a sumption, then Buyer shall princt to exceed S (1% of amount a are not in accordance with the terms of this Contract or mortgother party unless either elects to pay the increase in interest TITLE EVIDENCE: At least 10 days before closing date, (Cense obtain (CHECK ONLY ONE) abstract of title, or the pass obtain (CHECK ONLY ONE) abstract of title, or the property of title insurance. CLOSING OATE: This inhabition straints with the exceeding date, (Cense obtain (CHECK ONLY ONE) abstract of title, or the property of the tenant(s) or occupants shall be disclosed pursuant to Stant be delivered before closing Buyer assumes all insks of loss to be delivered before closing Buyer assumes all insks of loss to be delivered before closing Buyer assumes all insks of loss to be delivered before closing Buyer assumes all insks of loss to be delivered before closing Buyer assumes all insks of loss to be delivered before closing Buyer assumes all insks of loss to be delivered before closing Buyer assumes all insks of loss to be delivered before closing Buyer assumes all insks of loss to be delivered before down Buyer assumes all insks of loss to be delivered before down Buyer assumes all insks of loss to be delivered before down Buyer assumes all insks of loss to be delivered before down Buyer assumes all insks of loss to be delivered before down Buyer assumes all insks of loss to be delivered before down Buyer assumes all insks of loss to be delivered before down Buyer assumes all insks of loss to be delivered before by the Buyer Campa assign this Contract or Comprehensive Rices    COMPREHENSIVE RICES   Buyer Campa assign this Contract or Comprehensive Rices   Buyer Campa assign this Contract or Comprehensive Rices	utharize Buyer or Clasing a rompily obtain line necessar sissumed if left blank), shall pagee makes a charge in eater or excess mangage of CHECK ONLY ONE). Settle insurance commitment (DO days of Florial Page 10 of the page 10 of t	Agent to obtain the same. If Buy yapplication and dilegenily combe paid by Buyer. If Buyer is in times and the same and th	re has agreed plete and return of accepted by filer or Buyer on the street of accepted by filer or Buyer on the street of accepted by filer or Buyer on the street of acceptance of acce	in to the mortgages mortgage or the ringy rescind this Control of Buyer's attorney, appirons attached the SSION ISSU SANDER TO SSION ISSU SSI SSI SSI SSI SSI SSI SSI SSI SS	a Any mortgagee charge equirements for assumpt fract by written notice to receive the contract by written notice to or ☐ Buyer shall at Sontal the shall shall shall be shall the shall shall be deen ontract in conflict with the TRUCTION CONTROL LINE TO THE SHALL S
own VI VII, gov utilit fine: prov VIII, and is to h IX. X.	Interest rates are subject to increase, if increased, the rate stimethod of payment, interest rate and status of mortgage or a of Buyer by the mortgage for assumption, then Buyer shall princt to exceed S (1% of amount a are not in accordance with the terms of this Contract or mortgother party unless either elects to pay the increase in interest TITLE EVIDENCE: At least 10 days before closing date, (Cense obtain (CHECK ONLY ONE) abstract of title, or continued in the contract of the contrac	utharize Buyer or Clasing a rompily obtain line necessar issumed if left blank), shall pagee makes a charge in e rate or excess mangage of CHECK ONLY ONE) & Selte insurance commitment (b) days of Florial of the source of the s	Agent to obtain the same. If Buy application and diligentily combe paid by Buyer. If Buyer is in excess of the stated amount, Se harges liter shall at Seller's expense, diwith legible copies of instrumer inda Public Services In the subdivision, outstanding on one more than 10 leet in width a umed mortgages and purchase Property for unit of the subdivision, outstanding or until more than 10 leet in width a umed mortgages and purchase Property for uponcy, shall be responsible armise stated herein ins, inders and addenda shall company of Property in the state of the subdivision of the state of the subdivision of the	ner has agreed plete and return of accepted by filer or Buyer on the street of the str	in to the mortgages mortgage or the romay rescind or the romay rescind the Conference of the romay rescind the Conference of the SIOT ISSUANCE OF THE SIOT I	a Any mortgagee charge equirements for assumpt ract by written notice to or ☐ Buyer shall at Buyer and shall be dented without right of entry, pure leet in width as to the sonal items, see addendu purpose, the lact and terms ther stated herein it occupa date, and shall be deen contract in conflict with the FRUCTION CONTROL LITTLE CON
own Vt VII. gov utilit fines prov VIII. and is to h XX. XX.	Interest rates are subject to increase, if increased, the rate stimethod of payment, interest rate and status of mortgage or a of Buyer by the mortgage or a sumption, then Buyer shall princt to exceed S (1% of amount a are not in accordance with the terms of this Contract or mortgother party unless either elects to pay the increase in interest TITLE EVIDENCE: At least 10 days before closing date, (Cense obtain (CHECK ONLY ONE) abstract of title, or CM interest processes of the contract of the cense obtain (CHECK ONLY ONE) abstract of title, or CM interest processes of the contract of the cense obtain (CHECK ONLY ONE) abstract of title, or CM interest processes of the contract of the cense of the contract of the cense of the	uthorize Buyer or Closing a rompily obtain line necessar sissumed if left blank), shall pagee makes a charge in e rate or excess mongage of CHECK ONLY ONE). Settle insurance commitment (DO days of Florial Settle Society of Settle Insurance commitment (Settle Society of Settle Insurance commitment of the Insurance commitment of Poperty Irom date of commitment of Poperty Irom date of occurring occupancy unless other liter or handwritten provision attached to this Contract). However, and thereby be released insulated in a building in State of Insurance Contract (Settle Insurance Contract). The Insurance Commitment Insurance Classification (Settle Insur	Agent to obtain the same. If Buy application and diligentily combe paid by Buyer. If Buyer is in excess of the stated amount, Se harges liter shall at Seller's expense, diwith legible copies of instrumer inda Public Services In the subdivision, outstanding on one more than 10 leet in width a umed mortgages and purchase Property for unit of the subdivision, outstanding or until more than 10 leet in width a umed mortgages and purchase Property for uponcy, shall be responsible armise stated herein ins, inders and addenda shall company of Property in the state of the subdivision of the state of the subdivision of the	ner has agreed plete and return of accepted by filer or Buyer on the street of the str	in to the mortgages mortgage or the romay rescind or the romay rescind the Conference of the romay rescind the Conference of the SIOT ISSUANCE OF THE SIOT I	a Any mortgagee charge equirements for assumpt ract by written notice to or ☐ Buyer shall at Buyersico) and, after closing.  LINE BLYET a reprovisions of this Contract or requirements imposed without right of entry, put 2 feet in width as to the sonal items, see addendu purpose, the lact and terms ther stated herein it occupated attended and shall be deen contract in conflict with the TRUCTION CONTROL LITTUING TO THE CONTROL LITTUING TO THE CONTROL LITTUING TO THE COUNTY Public Health in our County Public Health in course of the county Public Health in th
own Vt VII. gov utilit fines prov VIII. and is to h XX. XX.	Interest rates are subject to increase, if increased, the rate stimethod of oxyment, interest rate and status of mortgage or a of Buyer by the mortgage for assumption, then Buyer shall princt to exceed 5 are not in accordance with the terms of this Contract or mortgoling pany unless either elects to pay the increase in interest TITLE EVIDENCE: At least 10 days before closing date, (Clease obtain (CHECK ONLY ONE) days before closing date, (Clease obtain (CHECK ONLY ONE) days before closing date, (Clease obtain (CHECK ONLY ONE) days before closing date, (Clease obtain (CHECK ONLY ONE) days before closing date, (Clease obtain (CHECK ONLY ONE) days before closing date, (Clease obtain (CHECK ONLY ONE) days before closing date, (Clease obtain (CHECK ONLY ONE) days before closing date, (Clease obtain (CHECK ONLY ONE) days before closing on the closing of the control of the closing of the closing of the closing obtained that there exists at closing no violation of the foregoing at OCCUPANCY: Seller warrants that there are no parties in occ the tenant(s) or occupants shall be disclosed pursuant to Stant be delivered before closing Buyer assumes all risks of loss to ave accepted Property in its existing condition as of time of tax TYPEWRITTEN OR HANDWRITTEN PROVISIONS. Typewritten or HANDWRITTEN PROVISIONS. Typewritten or Comprehensive RIDER  CONDONINIUM  TYPEWRITTEN OR HANDWRITTEN PROVISIONS. Typewritten contract or [] may not assign this Contract or [] may not assign the foreign law then accurring reconstructions are all reconstructions as defined by the Foreign law (I) II be real property includes pre-1978 residential housing It (OII I) seller is a "toring person as defined by the Foreign law (I) II be used to be a member of a homeowner homeow	uthorize Buyer or Closing a rompily obtain like necessar sissumed if left blank), shall pagee makes a charge in e rate or excess mortgage of CHECK ONLY ONE) Settle insurance commitment (DO days of Florial Settle	Agent to obtain the same. If Buy application and diligentily combe paid by Buyer. If Buyer is in excess of the stated amount, Se harges liter shall at Seller's expense, diwith legible copies of instrumer inda Public Services In the subdivision, outstanding on one more than 10 leet in width a umed mortgages and purchase Property for unit of the subdivision, outstanding or until more than 10 leet in width a umed mortgages and purchase Property for uponcy, shall be responsible armise stated herein ins, inders and addenda shall company of Property in the state of the subdivision of the state of the subdivision of the	rented or occur at lime of closir and in the contract, the contract contract, the contract cont	in to the mortgages mortgage or the romay rescind or the romay rescind the Conference of the romay rescind the Conference of the SIOT ISSUANCE OF THE SIOT I	a Any mortgagee charge equirements for assuring fract by written notice to or ☐ Buyer shall at Buyer and for any provisions of this Contract or requirements imposed without right of entry, but I see in width as to the sonal items, see addendup purpose, the fact and terms ther stated herein It occupar date, and shall be deem contract in conflict with the TRUCTION CONTROL LI
own VIII. gov untilitine: prov VIII. and is to io h. XX. XXII.	Interest rates are subject to increase, if increased, the rate stimethod of payment, interest rate and status of mortgage or a of Buyer by the mortgage for assumption, then Buyer shall princt to exceed S are not in accordance with the terms of this Contract or mortging are not in accordance with the terms of this Contract or mortging party unless either elects to pay the increase in interest TITLE EVIDENCE: At least 10 days before closing date, (Chase obtain (CHECK ONLY ONE) days before closing date, (Chase obtain (CHECK ONLY ONE) days before closing date, (Chase obtain (CHECK ONLY ONE) days before closing date, (Chase obtain (CHECK ONLY ONE) days before closing date, (Chase obtain (CHECK ONLY ONE) days before closing date, (Chase obtain (CHECK ONLY ONE) days before closing date, (Chase obtain (CHECK ONLY ONE) distributed by the contract of the interest of the contract of the chandles) as the contract of the chandles of course of the chandles of course of the tenantics) or occupants shall be decisiosed pursuant to Stanube delivered before closing. Buyer assumes all risks of loss to be delivered before closing. Buyer assumes all risks of loss to be delivered before closing. Buyer assumes all risks of loss to be delivered before closing. Buyer assumes all risks of loss to be delivered before closing. Buyer assumes all risks of loss to be delivered before closing. Buyer assumes all risks of loss to be delivered before closing. Buyer assumes all risks of loss to be delivered before closing. Buyer assumes all risks of loss to be delivered before closing buyer assumes all risks of loss to be completed by the contract of many orders which are applicable AND are CONDOMINIUM.  J VAFHA  ASSIGNABILITY: (CHECK ONLY ONE) Buyer and assign this contract of many orders which are applicable AND are the contract of many orders which are applicable and the provide life of the contract of many orders assign this contract.  [O) Buyer acknowledges receip	uthorize Buyer or Closing a compily obtain the necessarissumed if left blank), shall pagee makes a charge in earlier or excess morgage of CHECK ONLY ONE). Settle insurance commitment (O days of Florial Polision of the commitment of the common in the comm	Agent to obtain the same. If Buy application and dilegently combe paid by Buyer If Buyer is in xcess of the stated amount, Se harges the stated amount of the subtraction of the subtraction of the subdivision, outstanding on the subdivision of the subdivisio	renta agreed plete and return of accepted by filer or Buyer on the state of the sta	in to the mortgages mortgage or the romay rescind or the romay rescind the Conference of the romay rescind the Conference of the SIOT ISSUANCE OF THE SIOT I	a Any mortgagee charge equirements for assumpt ract by written notice to or ☐ Buyer shall at Buyersico) and, after closing.  LINE BLYET a reprovisions of this Contract or requirements imposed without right of entry, put 2 feet in width as to the sonal items, see addendu purpose, the lact and terms ther stated herein it occupated attended and shall be deen contract in conflict with the TRUCTION CONTROL LITTUING TO THE CONTROL LITTUING TO THE CONTROL LITTUING TO THE COUNTY Public Health in our County Public Health in course of the county Public Health in th
Own VI VII, gov unlili fines prov VIII, and is to to h IX. X. XI undi XIII.	Interest rates are subject to increase, it increased, the rate stimethod of opyment, interest rate and status of mortgage or a of Buyer by the mortgage for assumption, then Buyer shall princt to exceed 5 are not in accordance with the terms of this Contract or mortgoling pany unless either elects to pay the increase in interest TITLE EVIDENCE: At least 10 days before closing date, (Clease obtain (CHECK ONLY ONE) days before closing date, (Clease obtain (CHECK ONLY ONE) days before closing date, (Clease obtain (CHECK ONLY ONE) days before closing date, (Clease obtain (CHECK ONLY ONE) days before closing date, (Clease obtain (CHECK ONLY ONE) days before closing date, (Clease obtain (CHECK ONLY ONE) days before closing date, (Clease obtain (CHECK ONLY ONE) days before closing date, (Clease obtain (CHECK ONLY ONE) days before closing date, (Clease obtain (CHECK ONLY ONE) days days days days days days days days	uthorize Buyer or Closing a rompily obtain like necessar sissumed if left blank), shall pagee makes a charge in e rate or excess mongage of CHECK ONLY ONE). Settle insurance commitment (DO days of Florial Settle insurance commitment (DO days of Florial Settle insurance commitment (Settle Insurance commitment) is to real property lines and and subsequent years, assured none prevent use of the cupancy other than Seller, to dard F Seller shall deliver to properly irom date of coing occupancy unless other liter or handwritten provision attached to this Contract). Can and thereby be released insulated in a building in State and the cupancy of the contract) in the cupancy of the contract of the cont	Agent to obtain the same. If Buy application and diligentily combe paid by Buyer. If Buyer is in xcess of the stated amount, Se harges the stated amount of the state of the	rented or occur at label for ma  this Contract, ( an aks to person adon testing ma  with that Act, ONTRACT UN'  piles of acceptad by piles or Buyer or at sits less or acce Contract, ( an aks to person adon testing ma  with that Act, ONTRACT UN'  pirice)	in to the mortgage mortgage or the rinay rescind this Control of Buyer's attorney, applicant stacked the SSION ISSI OF THE STONEY AND THE STO	a Any morgagee charge equirements for assuring tract by written notice to or ☐ Buyer shall at Buyer shall at Buyer shall at Buyer shall at Buyer are provisions of this Contract requirements imposed without right of entry, put 2 feet in width as to the sonal items, see addendur purpose, the fact and terms their stated herein It occupar date, and shall be deem contract in conflict with the TRUCTION CONTROL LI
Own VI VII, gov unlili fines prov VIII, and is to to h IX. X. XI undi XIII.	Interest rates are subject to increase, if increased, the rate stimethod of payment, interest rate and status of mortgage or a of Buyer by the mortgage or a sumption, then Buyer shall princt to exceed S (1% of amount a are not in accordance with the terms of this Contract or mortgother party unless either elects to pay the increase in interest TITLE EVIDENCE: At least 10 days before closing date, (Cense obtain (CHECK ONLY ONE) abstract of title, or CM in er's policy of little insurance. **CLOSING WITHIN 10 days before closing date, (Cense obtain (CHECK ONLY ONE) abstract of title, or CM in er's policy of little insurance. **CLOSING WITHIN 10 days before closing date, (Cense obtain (CHECK ONLY ONE) abstract of title, or CM in er's policy of little insurance. **CLOSING WITHIN 10 days before closing date, (Cense obtain CHECK ONLY ONE) abstract of title, or CM in er's policy of little insurance. **CLOSING WITHIN 10 days before closing within 10 days before closing state that the state of the control of the cense of the c	uthorize Buyer or Closing a rompily obtain like necessar sissumed if left blank), shall pagee makes a charge in e rate or excess mongage of CHECK ONLY ONE). Settle insurance commitment (O days of Florish Social Alls Science State or otherwise common in the state of	Agent to obtain the same. If Buy ya application and dilegently combe paid by Buyer If Buyer is in xcess of the stated amount, Se harges the stated amount of the state of th	renta agreed plete and return of accepted by filer or Buyer on the New York of	in to the mortgages mortgage or the ring reached this Content of Buyer's attorney, applions attached the SSIOT ISSUS SECTION ISSUS SECTION ISSUS SECTION ISSUS SECTION IN THE PROPERTY OF THE	a Any morgagee charge equirements for assuring tract by written notice to or ☐ Buyer shall at Buyer shall at Buyer shall at Buyer shall at Buyer and the shall at Buyer are provisions of this Contract or requirements imposed without right of entry, put 2 feet in width as to the shonal items, see addendure purposel, the fact and terms their stated herein It occupar date, and shall be deem contract in conflict with the TRUCTION CONTROL LITEMENT C
VI VII. gov unite fines prov VIII. and is to h. XX. XIII. XIII.	Interest rates are subject to increase, if increased, the rate stimethod of payment, interest rate and status of mortgage or a of Buyer by the mortgage for assumption, then Buyer shall princt to exceed S (1% of amount a are not in accordance with the terms of this Contract or mortgother party unless either elects to pay the increase in interest TITLE EVIDENCE: At least 10 days before closing date, (Chesco Note Only ONE) abstract of title, or Chinese obtain (CHECK ONLY ONE) abstract of title, or Chinese obtain (CHECK ONLY ONE) abstract of title, or Chinese obtain (CHECK ONLY ONE) abstract of title, or Chinese obtain (CHECK ONLY ONE) abstract of title, or Chinese obtain (CHECK ONLY ONE) abstract of title, or Chinese obtain (CHECK ONLY ONE) abstract of title, or Chinese obtain (CHECK ONLY ONE) abstract of title, or Chinese obtain (CHECK ONLY ONE) abstract of title, or Chinese obtain (CHECK ONLY ONE) abstract of title, or Chinese obtain (CHECK ONLY ONE) abstract of title, or Chinese obtain (CHECK ONLY ONE) abstract of closing a condition of the foregoing at odd into the condition of the foregoing at odd into the condition of the lore dosing be disclosed pursuant to Stand be delivered before closing Buyer assumes all risks of loss to delivered before dosing Buyer assumes all risks of loss to delivered before dosing Buyer assumes all risks of loss to delivered before dosing Buyer assumes all risks of loss to delivered before dosing Buyer assumes all risks of loss to delivered before dosing Buyer assumes all risks of loss to delivered before dosing Buyer assumes all risks of loss to delivered before dosing Buyer assumes all risks of loss to delivered before dosing Buyer assumes all risks of loss to delivered before dosing Buyer assumes all risks of loss to delivered before dosing Buyer assumes all risks of loss to repeat of the contract of many and the second property includes property and the propert	uthorize Buyer or Closing a compily obtain line necessarissumed if left blank), shall pagee makes a charge in eater or excess morgage of CHECK ONLY ONE). Settle insurance commitment (DO days of Florial Page of the common line) of the common line of the common	Agent to obtain the same. If Buy yapplication and dilegently combe paid by Buyer. If Buyer is in xcess of the stated amount, Se harges liter shall at Seller's expense, driving the subdivision, outstanding on the repenty for the subdivision, outstanding on the repenty for the subdivision, outstanding the property is intended to be accupancy of Property is intended to be accupancy of Property to Buyer tropancy, shall be responsible at newise stated herein ins, inders and addenda shall company to the shall be responsible at the shall be accepted by the particle at the shall be responsible at the shall be accepted by the particle at t	rented or occur at this Contract, {  this Contra	in to the mortgages mortgage or the ringy rescind this Control is Buyer's attorney, applions attached the SSIOT ISSUS SECTION ISSUS SECTION ISSUS SECTION IN BUYER AND A TOWN IN BUYER HAS RUSH BUYER	a Any mortgagee charge equirements for assuragi tract by written notice to or ☐ Buyer shall at Buyer steel and a shall at Buyer and shall
v expoown vt VIII. gov utilitit fines prov VIII. and is to h. IX. X. XIII. XIII. XIV.	Interest rates are subject to increase, if increased, the rate stimethod of opyment, interest rate and status of mortgage or a of Buyer by the mortgagee for assumption, then Buyer shall principle of the control of the party that mortgage for assumption, then Buyer shall principle of the control of the party unless either elects to pay the increase in interest TITLE EVIDENCE: At least 10 days before closing date, (Clease obtain (CHECK ONLY ONE) days before closing date, (Clease obtain (CHECK ONLY ONE) days before closing date, (Clease obtain (CHECK ONLY ONE) days before closing date, (Clease obtain (CHECK ONLY ONE) days before closing date, (Clease obtain (CHECK ONLY ONE) days before closing date, (Clease obtain (CHECK ONLY ONE) days before closing date, (Clease obtain (CHECK ONLY ONE) days before closing date, (Clease obtain (CHECK ONLY ONE) days before closing the closing obtained that the closing control of the closing of the closing of the closing of the closing obtained that there exists at closing no violation of the foregoing at OCCUPANCY: Seller warrants that there are no parties in occ the tenant(s) or occupants shall be declosed pursuant to Stanube delivered before closing Buyer assumes all risks of loss to elevered before closing Buyer assumes all risks of loss to elevered before closing Buyer assumes all risks of loss to elevered before closing Buyer assumes all risks of loss to elevered before closing Buyer assumes all risks of loss to the control of Law and the property in its existing condition as of time of lax TYPEWRITTEN OR HANDWRITTEN PROVISIONS. Typewriff in this Contract or I may not assign this Contract.  DISCLOSURES  (a) Radon is a naturally occurring radioactive gas that when accurring the contract or I may not assign this Contract.  DISCLOSURES  (b) Buyer acknowledges receipt of the Florida Building Energy (c) II the real property includes pre-1976 residential housing it (d) II Selter is a Torreign person as defined by the Foreign for this control of the property in the control of the se	uthorize Buyer or Closing a rompily obtain like necessar sissumed if left blank), shall pagee makes a charge in e rate or excess mortgage of CHECK ONLY ONE) See the insurance commitment (DO days of Florial See the insurance commitment (DO days of Florial See the insurance commitment (See the Insurance common left of the See the Insurance common left of the Insurance of Insuranc	Agent to obtain the same. If Buy yapplication and diligentily combe paid by Buyer. If Buyer is in xcess of the stated amount, Se harges liter shall at Seller's expense, driving the shall apple copies of instrumer characters. Services It should be subdivision, outstanding on the subdivision, outstanding on the subdivision, outstanding on the subdivision, outstanding on the report your collection of the report your sure of the report your panery for property to Buyer supanery of Property is intended to be occupancy of Property to Buyer supanery, shall be responsible arrows stated herein ins. Index and addenda shall compare the stated for the responsible arrows at a stated herein ins. Index and addenda shall compared the shall comply out the parties shall comply out to supandiary fax Act, the parties shall comply out to NOT EXECUTE THIS Counts, then 3% of the Purchase Promise and CHECK HERE []  UNDERSTOOD, SEEK THE A ASSOCIATION OF REALTORS	rented or occur at lime of closir and plant and return between the second of the contract and the contract a	in to the mortgages mortgage or the mortgage or the may rescend this Control is Buyer's attorney, applions attached the SSIOT ISSL. SAME GROVE the second front lines and other arights of record front lines and other wise intenance from that provisions of this College of the second of the s	a Any mortgagee charge equirements for assuragi tract by written notice to or ☐ Buyer shall at Buyer steel and a shall at Buyer and shall
VI VII. gov unite fines prov VIII. and is to h. XX. XIII. XIII.	Interest rates are subject to increase, if increased, the rate stimethod of opyment, interest rate and status of mortgage or a of Buyer by the mortgagee for assumption, then Buyer shall principle of the control of the party that mortgage for assumption, then Buyer shall principle of the control of the party unless either elects to pay the increase in interest TITLE EVIDENCE: At least 10 days before closing date, (Clease obtain (CHECK ONLY ONE) days before closing date, (Clease obtain (CHECK ONLY ONE) days before closing date, (Clease obtain (CHECK ONLY ONE) days before closing date, (Clease obtain (CHECK ONLY ONE) days before closing date, (Clease obtain (CHECK ONLY ONE) days before closing date, (Clease obtain (CHECK ONLY ONE) days before closing date, (Clease obtain (CHECK ONLY ONE) days before closing date, (Clease obtain (CHECK ONLY ONE) days before closing the closing obtained that the closing control of the closing of the closing of the closing of the closing obtained that there exists at closing no violation of the foregoing at OCCUPANCY: Seller warrants that there are no parties in occ the tenant(s) or occupants shall be declosed pursuant to Stanube delivered before closing Buyer assumes all risks of loss to elevered before closing Buyer assumes all risks of loss to elevered before closing Buyer assumes all risks of loss to elevered before closing Buyer assumes all risks of loss to elevered before closing Buyer assumes all risks of loss to the control of Law and the property in its existing condition as of time of lax TYPEWRITTEN OR HANDWRITTEN PROVISIONS. Typewriff in this Contract or I may not assign this Contract.  DISCLOSURES  (a) Radon is a naturally occurring radioactive gas that when accurring the contract or I may not assign this Contract.  DISCLOSURES  (b) Buyer acknowledges receipt of the Florida Building Energy (c) II the real property includes pre-1976 residential housing it (d) II Selter is a Torreign person as defined by the Foreign for this control of the property in the control of the se	uthorize Buyer or Closing a compily obtain the necessar issumed if left blank), shall pagee makes a charge in e rate or excess mortgage of CHECK ONLY ONE). Settle insurance commitment (O days of Florish Social Alls Selection of the commitment of the composition of the commitment of the composition	Agent to obtain the same. If Buy yapplication and diligently combe paid by Buyer II Buyer is in be paid by Buyer II Buyer is in xxcess of the stated amount, Se harges Iller shall at Seller's expense, driving the subdivision, cutstanding of the subdivision, cutstanding on the subdivision, cutstanding on the subdivision, cutstanding of the subdivision, cutstanding on the subdivision, cutstanding on the report to one time than 10 leet in wind a created and mortgages and purchase Property for Property is intended to be occupancy of Property is intended to be occupancy of Property is intended to be property for the property for the parties shall comply out to the purchase Property of the Purchase Property is intended to the Purchase Property in and CHECK HERE Diverse side or anached are incounted to the parties shall comply out the parties and check HERE Diverse side or anached are incounted to the parties and pa	rented or occur at this Contract, ( an insks to person adon testing ma with that Act, ONTRACT UN'  portated as a p  with that Act, ONTRACT UN'  portated as a p  portated as a p  with that Act, ONTRACT UN'  portated as a p	in to the mortgages mortgage or the mortgage or the may rescend this Control is Buyer's attorney, applions attached the SSIOT ISSL. SAME GROVE the second front lines and other arights of record front lines and other wise intenance from that provisions of this College of the second of the s	a Any mortgagee charge equirements for assumpt ract by written notice to or ☐ Buyer shall at Buyer sicilo and, after closing, ILINE BUYER at provisions of this Contract requirements imposed without right of entry, purple leet in width as to the sonal items, see addendu purpose, the lact and terms ther stated herein it occupa date, and shall be deen contract in conflict with the FRUCTION CONTROL LICENTIAL
Own Vt Viii, gov Viiii, gov Viiii, lines prov Viiii, and d ss to lix. X X X X X X X X X X X X X X X X X X X	Interest rates are subject to increase, if increased, the rate stimethod of payment, interest rate and status of mortgage or a of Buyer by the mortgagee for assumption, then Buyer shall principle of the payment, interest rate and status of mortgage or a of Buyer by the mortgagee for assumption, then Buyer shall principle of the payment of the paymen	uthorize Buyer or Closing a compily obtain the necessar issumed if left blank), shall pagee makes a charge in e rate or excess mortgage of CHECK ONLY ONE). Settle insurance commitment (O days of Florish Social Alls Selection of the commitment of the composition of the commitment of the composition	Agent to obtain the same II Buy ya application and dilegenilly combe paid by Buyer II Buyer is not excess of the stated amount. Se harges the stated amount, Se harges the stated amount. Se harges the stated amount is selected to the stated amount. Se harges the stated amount is selected to the stated amount is selected. Services II should be selected to the subdivision, outstanding on the subdivision, outstanding on only more than 10 feet in wind a sumed mortgages and purchase Property for subdivision, outstanding on the property for surpancy, sail be responsible arrows stated herein ins, riders and addenda shall compare the selected that the subdivision of the subdivision of the purchase Price and quantities may present health information regarding Radon or Recount of the purchase Price and CHECK HERE Command	rented or occur at this Contract, ( an insks to person adon testing ma with that Act, ONTRACT UN'  portated as a p  with that Act, ONTRACT UN'  portated as a p  portated as a p  with that Act, ONTRACT UN'  portated as a p	in to the mortgages on the mortgage of the most gage or the control of the contro	a Any mortgagee charge equirements for assumpt ract by written notice to or ☐ Buyer shall at Buyer sicilo and, after closing.  ILITE BUYET at provisions of this Contract or requirements imposed without right of entry, but a learn and terms there is not a learn to contract in conflict with the contract in conflict with the FRUCTION CONTROL LITED TO IT OF THE CONTROL LIT
v expoon own vi viii in	Interest rates are subject to increase, if increased, the rate stimethod of payment, interest rate and status of mortgage or a of Buyer by the mortgage for assumption, then Buyer shall princt to exceed S (1% of amount a are not in accordance with the terms of this Contract or mortgother party unless either elects to pay the increase in interest TITLE EVIDENCE: At least 10 days before closing date, (Cense obtain (CHECK ONLY ONE) abstract of title, or CMI is er's policy of little insurance. **CLOSING WITHIN 3 CLOSING DATE: This Partialish stickhele board has be Well RESTRICTIONS; EASEMENTS, LIMITATIONS. Buyer shall remmental authority restrictions and matters appearing on the grassments of record leasements are to be located contiguou is unless otherwise stated herein) taxes for year of closing a code that there exists at closing no violation of the foregoing at odd that there exists at closing no violation of the foregoing at odd that there exists at closing no violation of the foregoing at odd that there exists at closing no violation of the foregoing at odd that there exists at closing no violation of the foregoing at odd that there exists at closing no violation of the foregoing at odd that there exists at closing no violation of the foregoing at the time exists at closing no violation of the foregoing at the delivered before closing. Buyer assumes all risks of loss to delivered before closing. Buyer assumes all risks of loss to delivered before closing. Buyer assumes all risks of loss to delivered before the manufactor of the partial property in its existing condition as of time of tax and excepted Property in its existing condition as of time of tax are applicable AND are CONDOMINIUM  TYPEWRITTEN OR HANDWRITTEN PROVISIONS. Typewrit RIGGES (CHECK Inose riders which are applicable AND are the contract of manufactory of manufactory of the property includes pre-1978 residential housing it (Its Contract of manufactory). The foreign previous as defined by the Foreign Investment and repair. However, and the proper	uthorize Buyer or Closing a compily obtain the necessar issumed if left blank), shall pagee makes a charge in e rate or excess mortgage of CHECK ONLY ONE). Settle insurance commitment (O days of Florish Social Alls Selection of the commitment of the composition of the commitment of the composition	Agent to obtain the same II Buy ya application and dilegenilly combe paid by Buyer II Buyer is not excess of the stated amount. Se harges the stated amount, Se harges the stated amount. Se harges the stated amount is selected to the stated amount. Se harges the stated amount is selected to the stated amount is selected. Services II should be selected to the subdivision, outstanding on the subdivision, outstanding on only more than 10 feet in wind a sumed mortgages and purchase Property for subdivision, outstanding on the property for surpancy, sail be responsible arrows stated herein ins, riders and addenda shall compare the selected that the subdivision of the subdivision of the purchase Price and quantities may present health information regarding Radon or Recount of the purchase Price and CHECK HERE Command	renta agreed piele and return of accepted by filer or Buyer on the street of accepted by filer or Buyer on the street of accepted by filer or Buyer on the street of acceptance of a street of a	in to the mortgages on the mortgage of the most gage or the control of the contro	a Any morgagee charge equirements for assuring tract by written notice to or ☐ Buyer shall at Buyer and shall
V exprover own VI VIII. gov utilitie force VIII. and to h. IX. X. XIII. XIIV. XIII. XIV. XV A. A. (Constitution of the constitution of the constit	Interest rates are subject to increase, if increased, the rate stimethod of payment, interest rate and status of mortgage or a of Buyer by the mortgage for assumption, then Buyer shall princt to exceed S (1% of amount a are not in accordance with the terms of this Contract or mortgother party unless either elects to pay the increase in interest TITLE EVIDENCE: At least 10 days before closing date, (Cense obtain (CHECK ONLY ONE) abstract of title, or CM interest processes of the contract of	uthorize Buyer or Closing a compily obtain the necessar issumed if left blank), shall pagee makes a charge in e rate or excess mortgage of CHECK ONLY ONE). Settle insurance commitment (O days of Florish Social Alls Selection of the commitment of the composition of the commitment of the composition	Agent to obtain the same II Buy yappication and dilegenily combe paid by Buyer II Buyer is in be paid by Buyer II Buyer is in xeess of the stated amount, Se harges liter shall at Seller's expense, directly appeared to the state of the stat	renta agreed piele and return of accepted by filer or Buyer on the street of accepted by filer or Buyer on the street of accepted by filer or Buyer on the street of acceptance of a street of a	in to the mortgages on the mortgage of the most gage or the control of the contro	a Any morgagee charge equirements for assuring tract by written notice to or ☐ Buyer shall at Buyer and shall
V exprover villagov utilitit finesprove VIII. gov VIII. X.	Interest rates are subject to increase, if increased, the rate stimethod of payment, interest rate and status of mortgage or a of Buyer by the mortgage for assumption, then Buyer shall princt to exceed S (1% of amount a are not in accordance with the terms of this Contract or mortgother party unless either elects to pay the increase in interest TITLE EVIDENCE: At least 10 days before closing date, (Cense obtain (CHECK ONLY ONE) abstract of title, or CM interest processes of the contract of	uthorize Buyer or Closing a compily obtain the necessar issumed if left blank), shall pagee makes a charge in e rate or excess mortgage of CHECK ONLY ONE). Settle insurance commitment (O days of Florish Social Alls Selection of the commitment of the composition of the commitment of the composition	Agent to obtain the same II Buy yappication and dilegenily combe paid by Buyer II Buyer is in be paid by Buyer II Buyer is in xeess of the stated amount, Se harges liter shall at Seller's expense, directly appeared to the state of the stat	renta agreed piele and return of accepted by filer or Buyer on the street of accepted by filer or Buyer on the street of accepted by filer or Buyer on the street of acceptance of a street of a	in to the mortgages on the mortgage of the most gage or the control of the contro	a Any morgagee charge equirements for assuring tract by written notice to or ☐ Buyer shall at Buyer and shall

Listing Braker





### SKETCH FOR DESCRIPTION



### LEGAL DESCRIPTION

NORTH SUMTER UTILITY CO. WATER TREATMENT FACILITY NO. 1

A PARCEL OF LAND LYING WITHIN SECTION 15, TOWNSHIP 18 SOUTH, RANGE 23 EAST, SUMTER COUNTY, FLORIDA, DESCRIBED AS FOLLOWS:

COMMENCE AT THE WEST 1/4 CORNER OF SECTION 15; THENCE ALONG THE EAST-WEST MIDSECTION LINE RUN S89'30'31'E, 368 00 FEET; THENCE N00'29'29'E, 519.06 FEET TO THE POINT OF BEGINNING; THENCE N90'00'00'W, 272.54 FEET TO POINT ON A CURVE CONCAVE EASTERLY AND HAVING A RADIUS OF 3440 00 FEET; THENCE RUN NORTHERLY 209 67 FEET ALONG THE ARC THEREOF THROUGH A CENTRAL ANGLE OF 03'29'32", CHORD BEARING AND DISTANCE OF NO4728'35"W, 209.64 FEET; THENCE ALONG A NON-TANCENT LINE RUN S90'00'00"E 288.90 FEET; THENCE S00'00'00"W, 209.00 FEET TO THE POINT OF

(CONTAINING 1.35 ACRES, MORE OR LESS)

#### NOTES

- OLLES
  UNILSS IT BEARS THE SCHATURE AND ORIGINAL RAISED SEAL OF A FLORIDA LICENSES DISTYLERS AND MAPPER THIS MAPPAREDOIL IS TOO WHOMACRIAN PURPOSES ONLY AND IS NOT VALUE OF A SCHOLAR PROPERTY OF A SCHOLAR PURPOSES ONLY AND DOCKS NOT REPRESENT A FILED SUPPLY.

\_ OF \_\_1 SHEET \_1 PAK

SKETCH FOR DESCRIPTION SECTION 15 TOWNSHIP 18 SOUTH RANGE 23 EAST SUMTER COUNTY FLORIDA

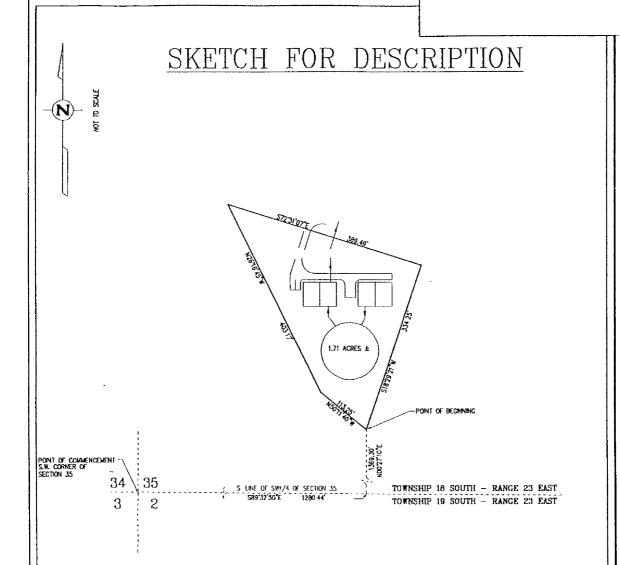
NORTH SUNTER UTILITY CO. VATER TREATMENT FACILITY NO.



WILLIAM S. BARLEY, P.S.M. NO 3815 STATE OF FLORIDA

LEGEND

ECHASED BUT PROTESTIONA MAPPER AMBUS ARC LENGTH CENTRAL AM POMI OF BE FACIAL



### LEGAL DESCRIPTION

NORTH SUMTER UTILITY CO. WATER TREATMENT FACILITY NO. 2

A PARCEL OF LAND LYING WITHIN SECTION 35, TOWNSHIP 18 SOUTH, RANGE 23 EAST, SUMTER COUNTY, FLORIDA, DESCRIBED AS FOLLOWS:

COMMENCE AT THE SOUTHWEST CORNER OF SECTION 35; THENCE ALONG THE SOUTH LINE OF THE SW1/4 OF SECTION 35 RUN S89'32'50"E, 1280.44 FEET; THENCE NO0'27'10"E, 1369.30 FEET TO THE POINT OF BEGINNING; THENCE N5011'40"W, 113.25 FEET; THENCE N26'16'45"W, 403.17 FEET; THENCE S72'31'07"E, 389.49 FEET; THENCE S18'29'21"W, 334.25 FEET TO THE POINT OF BEGINNING. (CONTAINING 1.71 ACRES, MORE OR LESS)

- NOTES

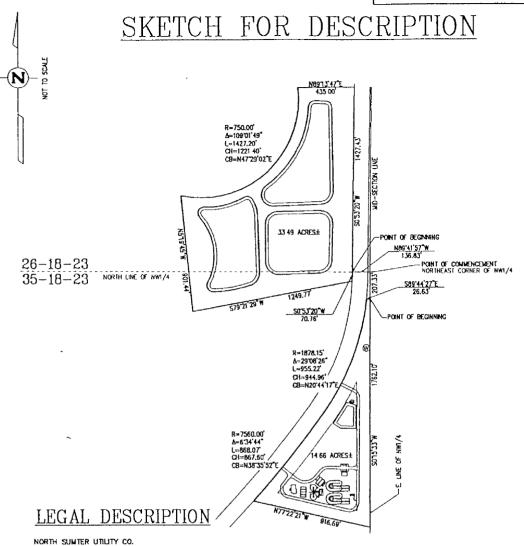
  UNLESS II BEARS THE SIGNATURE AND DRIGHAL RAISED SEAL OF FLORIDA LICENSED SURVEYOR AND MAPPER, THIS MAP/REPORT IS FOR INFORMATIONAL PURPOSES ONLY AND IS NOT VALID.

  1 THIS SKETCH PREPARED FOR DESCRIPTION PURPOSES O



WILLIAM S. BARLEY, P.S.M. NO. 3815 STATE OF FLORIDA





NORTH SUNTER UTILITY CO. WASTEWATER TREATMENT FACILITY

A PARCEL OF LAND LYING WITHIN SECTION 35, TOWNSHIP 18 SOUTH, RANGE 23 EAST, SUMTER COUNTY, FLORIDA, DESCRIBED AS FOLLOWS

COMMENCE AT THE NORTHEAST CORNER OF THE NWI/4 OF SECTION 35; THENCE ALONG THE EAST LINE OF SAID NWI/4 RUN S0015'33"W, 207.33 FEET TO THE POINT OF BEGINNING; THENCE CONTINUE S0015'33"W, 1762.10 FEET; THENCE N77722'21"W, 916.69 FEET TO A POINT ON A CURVE CONCAVE NORTHWESTERLY AND HANNIG A RADIUS OF 7580.00 FEET; THENCE RUN NORTHEASTERLY 868.07 FEET ALONG THE ARC THEREOF THROUGH A CENTRAL ANGLE OF 06'34'44", CHORD BEARING AND DISTANCE OF N38'35'52"E, 867.60 FEET TO THE BEGINNING OF A COMPOUND CURVE CORNAVE NORTHWESTERLY AND HANNIG A RADIUS OF 1878.15 FEET; THENCE RUN NORTHEASTERLY 955.22 FEET ALONG THE ARC THEREOF THROUGH A CENTRAL ANGLE OF 29'08'26", CHORD BEARING AND DISTANCE OF N20'44'17"E, 944 96 FEET; THENCE ALONG A NON-TANGENT LINE RUN SB9'44'27"E, 26.63 FEET TO THE POINT OF BEGINNING.

(CONTAINING 14.66 ACRES, MORE OR LESS)

A PARCEL OF LAND LYING WITHIN SECTIONS 26 AND 35, TOWNSHIP 18 SOUTH, RANGE 23 EAST, SUMTER COUNTY, FLORIDA, DESCRIBED AS FOLLOWS:

COMMENCE AT THE NORTHEAST CORNER OF THE NWI/4 OF SECTION 35; THENCE ALONG THE NORTH LINE OF SAID NMI/4 RUN N83'41'57"W, 136 83 FEET TO THE POINT OF BEGINNING; THENCE SO0'53'20"W, 70.76 FEET; THENCE S79'21'29"W, 1249.77 FEET; THENCE N0519'45"W, 901.44 FEET TO A POINT ON A CURVE CONCAVE NORTHWESTERLY AND HAVMOR A RADIUS OF 750 00 FEET; THENCE RUN NORTHEASTERLY 1477.20 FEET ALONG THE ARC THEREOF THROUGH A CENTRAL ANGLE OF 109'01'49", CHORD BEARING AND DISTANCE OF N47'29'02'E, 1221-40 FEET; THENCE ALONG A NON-TANGENT LINE RUN N89'13'47"E, 435 00 FEET; THENCE S00'53'20"W, 1427'43 FEET TO THE POINT OF BEGINNING.

(CONTARNING 33'49 ACRES. MORE OR LESS)

(CONTAINING 33 49 ACRES, MORE OR LESS)

#### NOTES

- UNILESS IT BEARS THE SIGNATURE AND ORIGINAL RAISED SEAL OF A FLORIDA LICENSED SURVEYOR AND MAPPER, THIS MAP/REPORT IS FOR INFORMATIONAL PURPOSES DNLY AND IS NOT VALID
- THIS SKETCH PREPARED FOR DESCRIPTION PURPOSES ONLY AND

SHEET \_1 ŌF SKETCH FOR DESCRIPTION OLENT CHART & DOUNG

DE HIS STORY

DATE DEC 27 7000

BOURN BY N OCTO TO DOUNG

ACAD PLE PORTHUTE/NE PARKE

MEMBRISH BY ECTIONS 26 & 35, TOWNSHIP 18 SOUTH, RANGE 25 EAST SUMTER COUNTY, FLORIDA NORTH SUMTER UTILITY CO. WASTERWATER TREATMENT FACILITY DATE 400 OCSCRAMO MEASURED COMCRETE WILLIAM S BARLEY, P.S.M. NO 3815 STATE OF FLORIDA



June 13, 2001

Florida Public Service Commission 2540 Shumard Oak Boulevard Tallahassee, FL 32399-0850

Reference: North Sumter Utility Company, L.L.C.

Dear Sir,

North Sumter Utility Company, L.L.C. ("NSU") is filing its original application for water and wastewater utility certificates. NSU is an affiliate of The Villages of Lake-Sumter, Inc. ("The Villages") through common ownership. The Villages is a real estate developer that will develop the property upon which NSU is proposing to provide water and sewer utilities.

The purpose of this letter is to inform you that The Villages will make the financial and operating commitment necessary for NSU to be successful in its endeavor to provide water and wastewater facilities to the residents of The Villages development within the NSU service territory. I have enclosed a copy of the December 31, 2000 financial statement for The Villages. The Villages has the ability to provide the financial support and operating support necessary for NSU to be successful.

Please contact me should you have any questions.

Very truly yours,

ohn F. Wise

Vice President Finance

JFW/lct L0225



THE VILLAGES OF LAKE-SUMTER, INC.

Consolidated Financial Statements

(With Independent Accountants' Review Report Thereon)

December 31, 2000 and 1999



111 North Orange Avenue, Suite 1600 PO. Box 3031 Oriando, FL 32802

### Independent Accountants' Review Report

The Board of Directors
The Villages of Lake-Sumter, Inc.:

We have reviewed the accompanying consolidated balance sheets of The Villages of Lake-Sumter, Inc. as of December 31, 2000 and 1999 and the related consolidated statements of operations, shareholders' equity and cash flows for the years then ended, in accordance with Statements on Standards for Accounting and Review Services issued by the American Institute of Certified Public Accountants. All information included in these consolidated financial statements is the representation of the management of The Villages of Lake-Sumter, Inc.

A review consists principally of inquiries of Company personnel and analytical procedures applied to financial data. It is substantially less in scope than an audit in accordance with generally accepted auditing standards, the objective of which is the expression of an opinion regarding the financial statements taken as a whole. Accordingly, we do not express such an opinion.

Based on our reviews, we are not aware of any material modifications that should be made to the accompanying consolidated financial statements in order for them to be in conformity with generally accepted accounting principles.



January 26, 2001



.

ASSETS Current Assets:	2000	1999
Cash	\$ 5,710,977	6,895,161
Restricted cash	3,567,972	1,130,784
Accounts and notes receivable, less allowance		_,,
for doubtful accounts of \$568,000 in 2000 and		
\$503,000 in 1999	5,230,697	3,594,429
Inventories (Notes 2, 6 and 7)	49,154,980	42,273,519
Prepaid expenses	496,811	805,297
Total current assets	64,161,437	54,699,190
Property, plant and equipment, net of accumulated		
depreciation (Notes 3, 7 and 8)	146,077,218	122,374,023
Land held for future development and sale (Note 7)	5,994,480	10,882,120
Due from affiliates (Note 5)	9,644,781	2,136,163
Investment in life insurance contract	277,645	256,569
Other assets	12,979,759	10,493,408
	\$239,135,320	200,841,473
LIABILITIES AND SHAREHOLDERS' EQUITY		
Current Liabilities:		
Customer deposits	17,330,307	13,518,956
Accounts payable	3,981,791	7,310,030
Accrued expenses	3,452,850	3,550,251
Unearned revenues	2,150,512	2,543,352
Current installments of long-term debt (Note 7)	5,260,000	3,452,000
Total current liabilities	32,175,460	30,374,589
Long-term debt less current installments (Note 7)	69,749,423	64,511,551
Minority interest in consolidated partnership	529,242	444,882
Shareholders' Equity:		
Common stock:		
Voting - \$100 par value, 100 shares		
authorized, 50.84 shares issued Non-Voting - \$100 par value, 5,000 shares	5,084	5,084
authorized issued and outstanding	500,000	500,000
Retained earnings	143,003,444	111,832,700
Less 29.68 shares of treasury stock, at cost	(6,827,333)	(6,827,333)
Total shareholders' equity	136,681,195	105,510,451
	\$239,135,320	200,841,473
Commitments and contingencies (Notes 4 and 8)		

Commitments and contingencies (Notes 4 and 8)

### THE VILLAGES OF LAKE-SUMTER, INC. CONSOLIDATED STATEMENTS OF OPERATIONS DECEMBER 31, 2000 AND 19998

(See accompanying review report of MPMG LLP)

	2000	1999
Revenues:		
Developed lots and homes	\$279,729,740	224,248,753
Food and beverage services	14,114,143	15,771,931
Homeowner maintenance fees (Note 4)	2,315 094	1,460,594
Retail store operations	11,565,179	12,789,372
Other	26,522,280	19,469,866
Total revenues	334,246,436	273,740,516
Cost of Sales:		
Developed lots and homes	155,056,901	135,255,157
Other	20,406,828	18,953,343
Total cost of sales	175,463,729	154,208,500
Gross profit	158,782,707	119,532,016
Selling, operating and general and administrative expenses, including advertising expense of		
\$5,685,000 in 2000 and \$5,625,000 in 1999.	103,921,279	90,315,874
Operating profit	54,861,428	29,216,142
Other income (expenses):		
Gain on sale of amenity assets and assignment		•
of amenity fees (Note 4)	_	10,419,669
Other income	353,415	240,084
Minority partners' share of income of		
consolidated partnership	(209,360)	(177,709)
Interest income	691,160	693,337
Interest expense	(5,673,970)	(4,861,558)
Total other (expense) income, net	(4,838,755)	6,313,823
Net income	\$ 50,022,673	35,529,965

THE VILLAGES OF LAKE-SUMTER, INC.
CONSOLIDATED STATEMENTS OF SHAREHOLDERS' EQUITY
YEARS ENDED DECEMBER 31, 2000 AND 1999
(See accompanying review report of KPMG LLP)

	•	Common Stock							
		Vot	Voting		-Voting	<b>.</b>	Treas	iry Stock	
	Total	Shares	Amount	Shares	Amount	Retained Earnings	Shares	Amount	
Balances - December 31, 1998	96,938,347 35,529,965	50.84	5,084	5,000	500,000	103,260,596 35,529,965	29.68	(6,827,333)	
Net income Dividends	(26,957,861)					(26,957,861)			
Balances - December 31, 1999	\$105,510,451 50,022,673	50.84	5,084	5,000	500,000	111,832,700 50,022,673	29.68	(6,827,333) -	
Net income Dividends	(18,851,929)					( <u>18,851,929</u> )			
Balances - December 31, 2000	\$ <u>136,681,195</u>	50.84	5,084	5,000	500,000	143,003,444	<u>29.68</u>	( <u>6,827,333</u> )	

### THE VILLAGES OF LAKE-SUMTER, INC. CONSOLIDATED STATEMENTS OF CASH FLOWS DECEMBER 31, 2000 AND 1999

(See accompanying review report of KPMG LLP)

Cash flows from operating activities:		2000	1999
Net income	\$	50,022,673	35 530 065
Adjustments to reconcile net income to net	~	30,022,073	35,529,965
cash provided by operating activities:			
Depreciation		7,470,494	6,106,303
Minority partners' share of income of		,,1,0,151	0,200,505
consolidated partnership		209,360	177,709
Loss (Gain) on disposition of property and		,	2,.05
equipment including amenity assets.		392,432	(10,511,410)
Cash provided by (used for) changes in:			(==,===,===,
Restricted cash		(2,437,188)	215,662
Accounts and notes receivable		(1,636,268)	(868,939)
Inventories and land held for future sale		(1,916,907)	1,030,971
Due from affiliates		(7,508,618)	(64,740)
Prepaid expenses		308,486	472,586
. Other assets		(2,486,351)	(7,459,170)
Customer deposits		3,811,351	76,388
Accounts payable		(3,328,239)	(7,663,623)
Accrued expenses		(97,401)	1,615,490
Unearned revenues		(392,840)	835,718
Net cash provided by operating activities		42,410,984	19,492,910
Cash flows from investing activities:			
Purchase of property and equipment		(34,202,026)	(37,120,306)
Proceeds from sale of property and equipment,		(51,202,020,	(37,120,000)
including in 1999 amenity assets.		2,558,991	17,406,055
Investment in life insurance contract		(21,076)	(21,622)
Net cash used for investing activities		(31,664,111)	(19,735,873)
Cash flows from financing activities:			
Proceeds from issuance of long-term debt		9,707,867	25,813,792
Repayment of long-term		(2,661,995)	(5,691,647)
Net change in notes payable to banks		-	(2,000,000)
Dividends paid		(18,851,929)	(26,957,861)
Distributions paid to minority partners' of consolidated partnership		(125,000)	(82,928)
•		(125,000)	(02,320)
Net cash used for financing activities		(11,931,057)	(8,918,644)
Net decrease in cash		(1,184,184)	(9,161,607)
Cash, beginning of year		6,895,161	16,056,768
Cash, end of year	\$	5,710,977	6,895,161
Supplemental disclosure of cash flow information: Cash paid for interest	\$	5,723,970	4,861,558
<u></u>	¥ :	3,.23,3,0	4,001,330

1. Organization and Summary of Significant Accounting Policies

### Operations

The Villages of Lake-Sumter, Inc. ("The Villages") has developed a retirement community known as The Villages located in The Villages, Florida. The Villages constructs and sells single-family site built homes, including the related land. Sales are recorded at closing. Funds collected prior to closing are recorded as customer deposits, and are shown as a liability in the accompanying consolidated balance sheets.

The Villages also operates recreational facilities, restaurants, retail stores, a TV station and a newspaper within the community.

### Principles of Consolidation

The consolidated financial statements include the accounts of The Villages, The Villages Medical Services L.L.C. ("VMS") and a 75% owned partnership. VMS, formally known as The Villages Regional Medical Center is developing a medical office building and operating doctor's offices and a medical laboratory. The partnership operates within the cable television industry. All significant intercompany balances and transactions have been eliminated in consolidation.

### Inventories

Inventories are stated at cost, which is not in excess of estimated market value. Costs incurred to develop lots and construct homes are capitalized and charged to cost of sales when the lots and homes are sold. Cost of other inventories, consisting primarily of food and beverages and retail merchandise is determined principally using the first-in, first-out method.

### Property, Plant and Equipment

Property, plant and equipment are stated at cost. Normal maintenance and repair costs are expensed as incurred. Depreciation is provided for property, plant and equipment by use of the straight-line method over the estimated useful lives of the assets, as follows:

			<u>¥</u>	YEARS	
Buildings	and	improvements	15	_	31.5
Machinery	and	equipment	3	-	10
Furniture	and	fixtures	3	-	10
Vehicles			3	_	5

 Organization and Summary of Significant Accounting Policies, continued

### Unearned Revenues

Unearned revenues primarily relate to annual golf membership and greens fee agreements collected in advance related to The Villages' golf course operations. These fees are recognized as earned revenue evenly over the term of the agreements.

#### Income Taxes

The Villages and its stockholders have elected under Subchapter S of the Internal Revenue Code to have The Villages' taxable income or loss reported by its shareholders. Because of this election, Federal and state income taxes have not been provided for in the accompanying consolidated financial statements. The Villages provides the funds, in the form of cash dividends, for its shareholders to pay income taxes on their portion of The Villages taxable income.

### Advertising

The Villages expenses advertising costs as incurred.

### Use of Estimates

Management of the Company has made a number of estimates and assumptions relating to the reporting of assets and liabilities and the disclosure of contingent assets and liabilities to prepare these financial statements in conformity with generally accepted accounting principles. Actual results could differ from those estimates.

### Financial Instruments Fair Value

The carrying amounts reported in the accompanying consolidated balance sheets for cash, accounts receivable, notes payable to bank and accounts payable approximate fair value due to the short term nature of these financial accounts. The carrying value of variable rate long-term debt approximates fair value due to required repricing. The fair value of fixed rate long-term debt is estimated using discounted cash flows based upon the incremental borrowing rates currently available to The Villages for loans with similar security, terms and maturities. The fair value of fixed rate long-term debt included in the accompanying consolidated balance sheet is estimated to be approximately equal to its carrying value.

### Reclassification

Certain amounts in the 1999 consolidated financial statements have been reclassified to conform to the current year presentation.

### 2. Inventories

Inventories at December 31, 2000 and 1999 consisted of the following:

	2000	1999
Developed lots and lots under construction	\$25,262,528	20,241,401
Homes under construction	20,847,996	19,798,803
Other	3,044,456	2,233,315
	<u> </u>	
	\$49,154,980	42,273,519

The Villages includes developed lots and land actively held for sale as a component of inventory. Land held for future development and sale is excluded from inventory, as it will not be available for sale during The Villages' upcoming fiscal year.

### 3. Property, Plant and Equipment

Property, plant and equipment at December 31, 2000 and 1999 consisted of the following:

	2000	1999
Retail facilities	\$ 17,013,659	4,904,806
Recreational facilities, restaurants and	72 057 652	47,714,749
common areas	73,857,653	•
Construction and related equipment	1,695,172	1,577,986
Sales, administrative and other offices		
and equipment	67,985,751	48,594,553
Construction in progress	11,558,591	39,603,604
	172,110,826	142,395,698
Less accumulated depreciation	(26,033,608)	(20,021,675)
	\$146,077,218	122,374,023

### 4. Village Community Development Districts

In 1992, 1996 1998 and 2000, The Villages, as landowner, formed Village Community Development District No.1 ("District 1"), Village Community Development District No. 2 ("District 2"), Village Community Development District No. 3 ("District 3"), and Village Community Development District No. 4 ("District 4"), respectively. The community development districts' plan, finance, and construct infrastructure improvements, including roads and drainage necessary for The Villages to construct and sell homes on its Sumter County and Marion County Florida The Districts are only constructing and financing major infrastructure improvements and The Villages is financing constructing individual lot improvements. Little Sumter Utility Company, an affiliated party, is providing the water and sewer utility service to lot owners.

The Villages is required to pay annual assessments for maintenance and debt service related to the infrastructure improvements. These assessments for maintenance and debt service are billed to the lot owners by the County and are included on the property owners' annual property tax bill. The Counties remit the assessments collected, net of a collection fee, to the Districts. This obligation for maintenance and debt service becomes the obligation of the purchaser when a home and lot are sold. The Villages' payments to the Counties are expensed during the year incurred.

A summary of the Districts' obligations related to developed and undeveloped lots owned by The Villages at December 31, 2000 is as follows:

			Original	Bond
	Total	Unsold	Bond	Amount
	_Lots	Lots	Amount	Outstanding
District 1			-	
Phase I	1,700	4	\$16,400,000	\$ 13,146
Phase II	1,720	<u> 17</u>	10,175,000	40,823
	3,420	21	26,575,000	53,969
District 2		<del></del>		
Phase I	2,191	153	6,155,000	380,454
Phase II	1,477	290	6,670,000	1,694,960
	3,668	443	12,825,000	2,075,414
District 3	2,679	1,749	12,625,000	8,537,738
District 4	2,966	2,966	14,600,000	14,600,000
	12,733	5,179	\$ <u>66,625,000</u>	\$ <u>25,267,121</u>

4. Village Community Development Districts, continued

All of the unsold lots in District 1, District 2 and District 3 are fully developed and available for sale. Lots in District 4 are currently under development

During June 1999, The Villages sold assets in its amenity division, which had been constructed since the previous sale to Village Center Community Development District ("Center District"), and assigned its right to collect a monthly maintenance fee from 2,050 households to the Center District. The Villages received net proceeds of approximately \$19.8 million and has recognized a gain related to this transaction of approximately \$10.4 million in 1999. The Villages intends to sell its amenity division assets to the Center District in the future.

#### 5. Transactions with Affiliates

The Villages routinely borrows from and advances funds to companies related through common ownership and to certain shareholders. Certain administrative costs are shared by The Villages and its affiliates, which are allocated between the companies, based on the benefits received.

The Lazy B Cattle Venture, Ltd. ("Lazy B") was formed in 1991 as a retirement program for members of The Villages' management team. During 2000 and 1999, the Villages paid approximately \$337,000 and \$407,000, respectively, to the Lazy B for rent of retail space in three shopping centers owned by the Lazy B. The leases are on a month to month basis.

### 6. Notes Payable to Banks

At December 31, 2000 and 1999 The Villages had a \$12,000,000 bank line of credit bearing interest at prime, collateralized by developed lots and undeveloped land within the boundaries of District 2 and District 3. The Villages was not indebted on this line of credit at December 31, 2000 and 1999.

At December 31, 1999, The Villages had a \$1,500,000 unsecured bank line of credit bearing interest at Prime (8.50% as of December 31, 1999). There were no borrowings under this line of credit at December 31, 1999. This line of credit was not renewed during 2000.

### THE VILLAGES OF LAKE-SUMTER, INC. CONSOLIDATED STATEMENTS OF CASH FLOWS DECEMBER 31, 2000 AND 1999

(See accompanying review report of KPMG LLP)

### 7. Long-Term Debt

Long-term debt at December 31, 2000 and 1999 consisted of the following:

	2000	1999
Unsecured notes payable to former owner of The Villages, interest payable at 6.61% payable in monthly installments, including interest, ranging from \$8,094 to \$24,697 through 2023.	\$ 1,454,299	1,454,299
Unsecured note payable to President of The Villages, interest payable monthly at 4%, due on demand.	1,150,000	-
Mortgage notes payable to Banks, interest payable at various rates ranging from 7.31% to 9.5%, payable in varying monthly installments currently aggregating \$728,240 including interest, with various balloon payments through 2019.	71,566,430	66,124,843
Equipment note payable to Bank, interest at 8.80%, payable in monthly installments of \$14,463 including interest, maturing in 2002.	226,788	384,409
Present value of nine \$100,000 annual payments discounted to 8.5% payable through 2009.	611,906	-
Total long-term debt	75,009,423	67,963,551
Less current installments	(5,260,000)	(3,452,000)
Long-term debt less current installments	\$69,749,423	64,511,551

Maturities of long-term debt for the years ended December 31, 2001 through 2005 and thereafter are as follows:

2001	\$ 5,260,000
2002	5,550,000
2003	15,847,000
2004	2,779,000
2005	10,070,000
Thereafter	35,503,423
	<del></del>
	\$ 75,009,423

7. Long-Term Debt, continued

The net book value of property, plant and equipment pledged as collateral for long-term debt was \$97,114,000 at December 31, 2000.

### 8. Commitments and Contingencies

The Villages is contingently liable for bank indebtedness of Lazy B Cattle Venture, Ltd. in the amount of \$5,199,000. The Villages is also contingently liable for bank indebtedness of a church building at the Villages owned by Abundant Life Ministries, Inc. in the amount of \$2,748,283.

Little Sumter Utility Company is required to maintain cash in escrow accounts, managed by a Trustee, in amounts sufficient to pay the next installment of principal and interest on its Industrial Development Revenue Bonds. The Villages has guaranteed the payments required to be made to the Trustee and The Villages has guaranteed to fund the operating deficits of Little Sumter Utility Company. As of December 31, 2000, the balance outstanding on the Little Sumter Utility Company Industrial Development Revenue Bonds was \$22,700,000.

During 1999, The Villages entered into a non-cancelable operating lease for equipment that expires in 2009. Rental expense recorded for this lease in 2000 and 1999 was \$1,011,741 and \$421,559, respectively. Future minimum lease payments related to this non-cancelable operating lease for the year ended December 31, 2001 through 2005 and thereafter are as follows:

2001	\$1,011,741
2002	1,011,741
2003	1,011,741
2004	1,011,741
2005	1,011,741
Thereafter	3,407,995
	\$8,466,670

# NORTH SUMTER UTILITY COMPANY SPECIAL REPORT ORIGINAL CERTIFICATE APPLICATION June 12, 2001



### Cronin, Jackson, Nixon & Wilson

CERTIFIED PUBLIC ACCOUNTANTS. P.A.

JAMES L. CARLSTEDT, C.P.A. CHRISTINE R CHRISTIAN, C.P.A. JOHN H. CRONIN, JR., C.P.A. ROBERT H. JACKSON, C.P.A. ROBERT C. NIXON, C.P.A. JEANETTE SUNG, C.P.A. HOLLY M. TOWNER, C.P.A. JAMES L. WILSON, C.P.A. 2560 GULF-TO-BAY BOULEVARD SUITE 200 CLEARWATER, FLORIDA 33765-4419 (727) 791-4020 FACSIMILE (727) 797-3602 e-Mail cpas@cjnw.net

June 12, 2001

Officers and Directors North Sumter Utility Company

In accordance with your request, we have prepared the accompanying Special Report of North Sumter Utility Company consisting of the schedules listed in the preceding Index.

This report is intended solely for use as part of an original certificate application and request for initial rates and charges to be filed with the Florida Public Service Commission and should not be used for any other purpose.

Because this Special Report was not audited by us, we do not express an opinion or any other form of assurance on it.

CRONIN, JACKSON, NIXON & WILSON

Crossin, Jackson, Nigon tulison

### NORTH SUMTER UTILITY COMPANY ORIGINAL CERTIFICATE APPLICATION

### INDEX

S:	CHEDULE NO.	PAGE(s)	DESCRIPTION
			ACCOUNTANT'S LETTER
	1	1-3	PROPOSED RATES, SERVICE AVAILABILITY AND OTHER CHARGES
	2	4	ESTIMATED RATE BASE WHEN PLANTS ARE OPERATING AT 80% OF DESIGNED CAPACITY
	3	5	TOTAL ESTIMATED UTILITY PLANT COSTS AND CAPACITIES
	4	6-8	ACCUMULATED DEPRECIATION & DEPRECIATION EXPENSE WHEN PLANTS ARE OPERATING AT 80% OF DESIGNED CAPACITY
	5	6	USED AND USEFUL PLANT WHEN SYSTEM IS OPERATING AT 80% OF DESIGNED CAPACITY
	6	10-11	ALLOCATION OF TOTAL ESTIMATED PLANT COSTS TO PRIMARY ACCOUNTS
	7	12-13	CALCULATION OF AFUDC EXCLUDING LAND
	8	14	PROFORMA COST OF CAPITAL RECONCILED TO RATE BASE WHEN SYSTEMS ARE OPERATING AT 80% OF DESIGNED CAPACITY
	9	15	CALCULATION OF PROPOSED SERVICE AVAILABILITY CHARGES - MAIN EXTENSION CHARGES & METER & INSTALLATION FEES
	10	16	CIAC AND ACCUMULATED AMORTIZATION OF CIAC WHEN SYSTEM IS OPERATING AT 80% OF DESIGNED CAPACITY
	11	17-18	PROFORMA STATEMENTS OF OPERATION WHEN PLANTS ARE OPERATING AT 80% OF DESIGNED CAPACITY
	12	19	WATER OPERATION & MAINTENANCE EXPENSE WHEN PLANTS ARE OPERATING AT 80% OF DESIGNED CAPACITY
	13	20	SEWER OPERATION & MAINTENANCE EXPENSE WHEN PLANTS ARE OPERATING AT 80% OF DESIGNED CAPACITY
	14	21	SCHEDULE OF EQUIVALENT RESIDENTIAL CONNECTIONS (ERC'S) BY METER SIZE AND CUSTOMER CLASSIFICATION

## NORTH SUMTER UTILITY COMPANY ORIGINAL CERTIFICATE APPLICATION PROPOSED RATES, SERVICE AVAILABILITY, AND OTHER CHARGES

LINE		PROPOSED
NO.	DESCRIPTION	RATES
1	(A) MONTHLY SERVICE RATES	
2	WATER	
3	RESIDENTIAL & GENERAL SERVICE	
4	BASE FACILITY CHARGES:	
5	5/8 X 3/4"	\$7.18
6	FULL 5/8 X 3/4"	10.77
7	1"	17.95
8	2"	57.44
9	3"	114.88
10	4"	179.50
11	6"	359.00
12	8"	574.40
13	10"	825.70
14	GALLONAGE CHARGE PER 1,000 GALLONS:	
15	FIRST 8,500 GALLONS	1.64
16	OVER 8,500 GALLONS	3.29
17	PRIVATE FIRE PROTECTION	
18	LINE SIZE:	
19	2"	4.79
20	3"	9.57
21	4"	14.96
22	6"	29.92
23	8"	47.87
24	10"	68.81
25	WASTEWATER	
26	RESIDENTIAL	
27	BASE FACILITY CHARGE - ALL METER SIZES	12.73
28	GALLONAGE CHARGE PER 1,000 GALLONS (10,000 GALLON MAXIMUM)	4.01

### NORTH SUMTER UTILITY COMPANY ORIGINAL CERTIFICATE APPLICATION PROPOSED RATES, SERVICE AVAILABILITY, AND OTHER CHARGES

LINE NO.	DESCRIPTION	PROPOSED RATES	
1	WASTEWATER SECOND SECON		
2	GENERAL SERVICE		
3	BASE FACILITY CHARGES:		
4	5/8 X 3/4"	\$12.73	
5	FULL 3/4"	19.10	
6	1"	31.83	
7	2"	101.84	
8	3"	203.68	
9	4"	318.25	
10	6"	636.50	
11	8"	1,018.40	
12	10"	1,463.95	
13	GALLONAGE CHARGE PER 1,000 GALLONS	4.71	
14	(B) CUSTOMER DEPOSITS	WATER	SEWER
15	RESIDENTIAL & GENERAL SERVICE		
16	5/8 X 3/4	\$27.00	\$56.00
17	1"	54.00	112.00
18 19	OVER 1"	TWO TIMES A	
20		BILL	
21	(C) MISCELLANEOUS SERVICE CHARGES		
22	INITIAL CONNECTION	\$15.00	
23	NORMAL RECONNECTION	15.00	
24	VIOLATION RECONNECTION:		
25	WATER	15.00	
26	WASTEWATER	ACTUAL COST	
27	PREMISIS VISIT IN LIEU OF DISCONNECTION	10.00	
28	(D) SERVICE AVAILABILITY CHARGES		
29	(1) WATER RESIDENTIAL MAIN EXTENSION CHARGE ( 125 GPD )	\$839	
30	WATER - ALL OTHERS - PER GALLON OF DAILY DEMAND,		
31	MINIMUM CHARGE OF \$839 PER ERC	6.71	
32	(2) WASTEWATER RESIDENTIAL MAIN EXTENSION CHARGE ( 116 GPD )	1,461	
33 34	WASTEWATER - ALL OTHERS - PER GALLON OF DAILY DEMAND, MINIMUM CHARGE OF \$1461 PER ERC	12.59	

## NORTH SUMTER UTILITY COMPANY ORIGINAL CERTIFICATE APPLICATION PROPOSED RATES, SERVICE AVAILABILITY, AND OTHER CHARGES

LINE		PROPOSED
NO.	DESCRIPTION	CHARGE
1	(D) SERVICE AVAILABILITY CHARGES (CONTD.)	
2	(3) METER AND INSTALLATION FEES	
3	METER SIZE:	
4	5/8 X 3/4"	\$100
5	OVER 5/8 X 3/4"	ACTUAL COST
6 7 8 9	(E) AFUDC RATE  THE UTILITY PROPOSES AN ANNUAL AFUDC RATE OF 9.68% WITH A DISC  MONTHLY RATE OF .7729457% CONSISTENT WITH THE COST OF CAPITAL  ON SCHEDULE NO.10.	

## NORTH SUMTER UTILITY COMPANY ORIGINAL CERTIFICATE APPLICATION ESTIMATED RATE BASE WHEN UTILITY PLANTS ARE OPERATING AT 80% OF DESIGNED CAPACITY

LINE		REFERENCE		
NO.	RATE BASE	SCHEDULE NO	WATER	SEWER
1	UTILITY PLANT IN SERVICE	5	\$22,614,998	\$36,764,932
2	NON-USED & USEFUL PLANT	5	(4,463,578)	(7,261,383)
3	ACCUMULATED DEPRECIATION	4	(2,587,072)	(5,982,916)
4	CONTRIBUTIONS IN AID OF CONSTRUCTION (CIAC	10	(13,148,817)	(17,854,881)
5	ACCUMULATED AMORTIZATION OF CIAC	10	1,212,860	1,566,603
			3,628,391	7,232,355
6	WORKING CAPITAL ALLOWANCE (1/8 O&M)		162,210	287,108
7	RATE BASE		\$3,790,601	\$7,519,462

- 8 NORTH SUMTER UTILITY COMPANY WAS ORGANIZED TO PROVIDE POTABLE WATER AND WASTEWATER
- 9 TREATMENT AND DISPOSAL SERVICE TO THE VILLAGES OF SUMTER, A DEVELOPMENT OF REGIONAL
- 10 IMPACT IN SUMTER COUNTY, FLORIDA.
- 11 THE UTILITY WILL SERVE APPROXIMATLY 12,700 RESIDENTIAL DWELLING UNITS AND A MIX OF
- 12 COMMERCIAL PROPERTY DESIGNED TO SUPPORT THE SHOPPING AND RECREATIONAL NEEDS
- 13 OF THE DEVELOPMENT.
- 14 THE UTILITY EXPECTS TO BEGIN PROVIDING SERVICE IN 2004 WITH BUILD-OUT IN 2014. THE RATES
- 15 AND CHARGES REQUESTED IN THIS ORIGINAL CERTIFICATE PROCEEDING ARE BASED ON THE SYSTEM
- 16 OPERATING AT 80% OF DESIGNED CAPACITY. THE DEVELOPMENT IS EXPECTED TO GROW VERY
- 17 RAPIDLY AND REACH THIS LEVEL OF OPERATION IN 2011(8 YEARS). SUCH GROWTH IS CONSISTENT
- 18 WITH THE DEVELOPER'S EXPERIENCE IN OTHER PROJECTS IN THE VICINITY (THE VILLAGES). ALTHOUGH
- 19 THE PLANTS ARE BEING CONSTRUCTED IN 2 PHASES, THE FIRST PLANT WOULD BE AT 80% OF CAPACITY
- 20 WITHIN 2 YEARS AND MANY SYSTEM COMPONENTS WILL BE OVERSIZED TO SERVE BUILD-OUT.
- 21 THEREFORE, INITIAL RATES HAVE BEEN BASED ON 80% OF TOTAL CAPACITY.
- 22 THE INFORMATION CONTAINED IN THIS REPORT IS BASED ON THE PRELIMINARY ENGINEER'S REPORT
- 23 PREPARED BY FARNER, BARLEY & ASSOCIATES, INC. AND FILED AS EXHIBIT 1 IN THIS PROCEEDING.

### NORTH SUMTER UTILITY COMPANY ORIGINAL CERTIFICATE APPLICATION TOTAL ESTIMATED UTILITY PLANT COSTS AND CAPACITIES

	NARUC				
LINE	ACCOUNT		<b>EST!MATED</b>	CAPACITY/	CAPACITY/
NO.	NO.	DESCRIPTION	COST	ERC'S (2)	MGD
1	WATER				
2	301	ORGANIZATION (1)	\$40,000	17,504	2.188
3	303	LAND	9,180	17,504	2.188
4	304	STRUCTURES & IMPROVEMENTS	1,045,816	17,504	2.188
5	307	WELLS	455,599	17,504	2.188
6	309	SUPPLY MAINS	469,078	17,504	2.188
7	310	POWER GENERATION EQUIPMENT	247,930	17,504	2.188
8	311	PUMPING EQUIPMENT	589,703	17,504	2.188
9	320	WATER TREATMENT EQUIPMENT	502,528	17,504	2.188
10	320.1	WATER TREATMENT-CHLORINATION	0	17,504	2.188
11	330	DISTRIBUTION RESERVOIRS	2,813,219	17,504	2.188
12	331	TRANSMISSION & DISTRIBUTION MAINS	9,549,504	17,504	2.188
13	333	SERVICES	5,142,041	17,504	2.188
14	334	METERS & INSTALLATIONS	1,750,400	17,504	2.188
15				•	
16		TOTAL	\$22,614,998	_	
			***************************************		
17	SEWER				
18	351	ORGANIZATION (1)	\$40,000	15,276	1.772
19	353	LAND	144,450	15,276	1,772
20	354	STRUCTURES & IMPROVEMENTS	4,140,963	15,276	1.772
21	354.6	STRUCTURES & IMPROVEMENTS -			
22		RECLAIMED WATER DISTRIBUTION	100,092	15,276	1.772
23	355	POWER GENERATION EQUIPMENT	173,477	15,276	1 772
24	360	COLLECTION SEWERS - FORCE	1,450,447	15,276	1.772
25	361	COLLECTION SEWERS - GRAVITY	14,280,224	15,276	1.772
26	363	SERVICES TO CUSTOMERS	4,239,573	15,276	1.772
27	370	RECEIVING WELLS ( LIFT STATIONS )	2,342,765	15,276	1 772
28	371	PUMPING EQUIPMENT	438,750	15,276	1.772
29	371.5	PUMPING EQUIPMENT - RECLAIMED WATER	597,001	15,276	1.772
30	380	TREATMENT & DISPOSAL EQUIPMENT	6,871,018	15,276	1.772
31	381	PLANT SEWERS	1,506,233	15,276	1.772
32	389	OTHER PLANT & MISCELLANEOUS EQUIP.	439,940	15,276	1.772
				_	
33		TOTAL	\$36,764,932	_	
				-	

NOTES: (1) ESTIMATED LEGAL, ENGINEERING & ACCOUNTING COSTS TO OBTAIN ORIGINAL PSC CERTIFICATE.

<sup>36 (2)</sup> SEE ENGINEERING REPORT FOR DETAILS ON CAPACITIES. CAPACITIES SHOWN ABOVE 37 ARE BASED ON AVERAGE ANNUAL DAILY FLOW.

### NORTH SUMTER UTILITY COMPANY ORIGINAL CERTIFICATE APPLICATION

### ACCUMULATED DEPRECIATION AND DEPRECIATION EXPENSE WHEN PLANTS ARE OPERATING AT 80% OF DESIGNED CAPACITY

			PSC	ANNUAL	PERCENT	
LINE		ESTIMATED	DEPRECIATION	DEPRECIATION	USED &	ACCUM.
NO.	DESCRIPTION	COST	RATE	EXPENSE	USEFUL	DEPRECIATION
1	WATER					****
2	ORGANIZATION (1)	\$40,000	2.50%	\$1,000	100%	\$7,500
3	LAND	9,180			100%	
4	STRUCTURES & IMPROVEMENTS	1,045,816	3.03%	31,688	80%	158,706
5	WELLS	455,599	3.33%	15,171	80%	77,463
6	SUPPLY MAINS	469,078	2.86%	13,416	80%	63,611
7	POWER GENERATION EQUIPMENT	247,930	5.00%	12,397	100%	75,868
8	PUMPING EQUIPMENT	589,703	5.00%	29,485	80%	135,062
9	WATER TREATMENT EQUIPMENT	502,528	4.55%	22,865	80%	106,690
-	WATER TREATMENT-CHLORINATION	002,320	10.00%	22,000	80%	00,030
11	DISTRIBUTION RESERVOIRS	2,813,219	2.70%	75,957	80%	
12		9,549,504				412,234
13	SERVICES		2.33%	222,503	80%	829,086
		5,142,041	2.50%	128,551	80%	478,782
14	METERS & INSTALLATIONS (2)	1,400,300	5 00%	70,015	100%	242,068
15	TOTAL	\$22,264,898		\$623,048		\$2,587,072
13	TOTAL	\$22,204,030		\$023,046		\$2,567,072
16	CEMED					
17	SEWER ORGANIZATION (1)	\$40,000	0.500/	4.000	4000/	47 500
	· ,		2.50%	1,000	100%	\$7,500
	LAND	144,450	0.400/	400.040	100%	
	STRUCTURES & IMPROVEMENTS	4,140,963	3.13%	129,612	80%	698,793
	STRUCTURES & IMPROVEMENTS -					
21	RECLAIMED WATER DISTRIBUTION	100,092	3.13%	3,133	100%	26,635
	POWER GENERATION EQUIPMENT	173,477	5.00%	8,674	100%	73,728
	COLLECTION SEWERS - FORCE	1,450,447	3.33%	48,300	80%	180,515
	COLLECTION SEWERS - GRAVITY	14,280,224	2.22%	317,021	80%	1,184,429
25	SERVICES TO CUSTOMERS	4,239,573	2.63%	111,501	80%	416,748
26	RECEIVING WELLS ( LIFT STATIONS )	2,342,765	3.33%	78,014	80%	291,565
27	PUMPING EQUIPMENT	438,750	5.56%	24,395	80%	158,077
28	PUMPING EQUIPMENT - RECLAIMED WATER	597,001	5 56%	33,193	100%	236,908
29	TREATMENT & DISPOSAL EQUIPMENT	6,871,018	5.56%	382,029	80%	2,314,953
30	PLANT SEWERS	1,506,233	2.86%	43,078	80%	252,772
31	OTHER PLANT & MISCELLANEOUS EQUIP.	439,940	5.56%	24,461	80%	140,293
	•					
32	TOTAL	\$36,764,932		\$1,204,411		\$5,982,916
	•		•			
33	COMPOSITE AMORTIZATION RATE FOR CIAC	COST	DEPR. EXPENSE			
34	WATER- DEPRECIABLE COSTS:					
35	TRANSMISSION & DISTRIBUTION MAINS	\$9,549,504	\$222,503			
36	SERVICES	5,142,041	128,551			
37	•	14,691,545	351,054			
	•					
38	COMPOSITE AMORTIZATION RATE	\$14,691,545	2.39%			
	•			i		
30	SEWER-DEPRECIABLE COSTS:					
	COLLECTION SEWERS - FORCE	\$1,450,447	\$48,300			
41						
		14,280,224	317,021			
	SERVICES TO CUSTOMERS	4,239,573	111,501			
43	RECEIVING WELLS ( LIFT STATIONS )	2,342,765	78,014			
44		22,313,009	554,836			
AE	COMPOSITE AMORTIZATION DATE	\$22.242.000	2.400/			
40	COMPOSITE AMORTIZATION RATE	\$22,313,009	2.49%	:		

<sup>47 (2) 17,504</sup> ERC'S X 80% LEVEL OF OPERATION X \$100

46 NOTES: (1) ESTIMATED LEGAL, ENGINEERING & ACCOUNTING COSTS TO OBTAIN PSC ORIGINAL CERTIFICATE.

#### NORTH SUMTER UTILITY COMPANY ORIGINAL CERTIFICATE APPLICATION ACCUMULATED DEPRECIATION - WATER

LINE		YEAR IN	YRS TO 80% OPER.	PSC DEPR	FACTOR FOR ACCUM	TOTAL PLANT	ACCUM
NO.	DESCRIPTION	SERVICE	LEVEL (1)	RATE	DEPR.	COST	DEPR
1	PHASE I (EXCLUDING TRANSMISSION & DISTRIBUTION)	2003					
2	STRUCTURES & IMPROVEMENTS		8.5	3 03%	0 2576	\$459,853	\$118,458
3	WELLS		8.5	3 33%	0 2831	214,221	60,646
4	SUPPLY MAINS		8.5	2 86%	0.2431	167,339	40,680
5	POWER GENERATION EQUIPMENT		8 5	5.00%	0.4250	100,421	42,679
6	PUMPING EQUIPMENT		8 5	5 00%	0 4250	180,717	76,805
7	WATER TREATMENT EQUIPMENT		8.5	4.55%	0 3868	167,281	64,704
8	WATER TREATMENT-CHLORINATION		8.5	10.00%	0.8500	0	0
9	DISTRIBUTION RESERVOIRS		8.5	2 70%	0.2295	1,606,361	368,660
	PHASE II (EXCLUDING TRANSMISSION & DISTRIBUTION)	2007					
	STRUCTURES & IMPROVEMENTS		4.5	3.03%	0 1364	585,963	79,925
	WELLS		4 5	3.33%	0 1499	241,378	36,183
13	SUPPLY MAINS		4.5	2.86%	0.1287	301,739	38,834
14	POWER GENERATION EQUIPMENT		4 5	5 00%	0 2250	147,509	33,189
15	PUMPING EQUIPMENT		4 5	5.00%	0 2250	408,985	92,022
16	WATER TREATMENT EQUIPMENT		4 5	4 55%	0 2048	335,248	68,659
17	WATER TREATMENT-CHLORINATION		4 5	10 00%	0 4500	0	0
18	DISTRIBUTION RESERVOIRS		4 5	2.70%	0 1215	1,206,858	146,633
19	TOTAL TREATMENT PLANT					6,123,873	1,268,077
20	TRANSMISSION & DISTRIBUTION MAINS	2003	8 5	2 33%	0 1981	636,715	126,133
21	SERVICES		8.5	2.50%	0 2125	342,847	72,855
						¥ 1 <b>2</b> ,2 11	,
22	TRANSMISSION & DISTRIBUTION MAINS	2004	7.5	2 33%	0.1748	1,043,941	182,481
23	SERVICES		7.5	2 50%	0.1875	562,122	105,398
							,
24	TRANSMISSION & DISTRIBUTION MAINS	2005	6 5	2 33%	0 1515	1,254,874	190,113
25	SERVICES		6.5	2 50%	0.1625	675,702	109,801
						,	,
26	TRANSMISSION & DISTRIBUTION MAINS	2006	5 5	2.33%	0,1282	1,291,817	165,611
27	SERVICES		5.5	2.50%	0.1375	695,594	95,644
						•	•
28	TRANSMISSION & DISTRIBUTION MAINS	2007	4.5	2 33%	0.1049	1,329,952	139,512
29	SERVICES		4 5	2 50%	0.1125	716,128	80,564
30	TRANSMISSION & DISTRIBUTION MAINS	2008	3 5	2 33%	0 0816	1,370,470	111,830
31	SERVICES		3.5	2 50%	0 0875	737,945	64,570
32	TRANSMISSION & DISTRIBUTION MAINS	2009	25	2.33%	0.0583	1,412,181	82,330
33			25	2 50%		760,405	47,525
34	TRANSMISSION & DISTRIBUTION MAINS	2010	15	2.33%	0.0350	1,038,493	36,347
	SERVICES		1.5	2 50%	0 0375	559,188	20,970
	<del></del>					·	
36	TRANSMISSION & DISTRIBUTION MAINS	2011	0.5	2 33%	0.0117	171,062	2,001
	SERVICES		0.5	2.50%		92,111	1,151
38	TOTAL DISTRIBUTION SYSTEM					14,691,545	1,634,836
39	TOTAL					\$20,815,418	\$2,902,913

<sup>40</sup> NOTE (1): YEARS FROM YEAR PLACED IN SERVICE TO YEAR 80% LEVEL OF OPERATION REACHED (2011) WITH HALF YEAR CONVENTION

#### NORTH SUMTER UTILITY COMPANY ORIGINAL CERTIFICATE APPLICATION ACCUMULATED DEPRECIATION - WASTEWATER

		YEAR	YRS TO	PSC	FACTOR FOR	TOTAL	
LINE		IN	80% OPER	DEPR.	ACCUM.	PLANT	ACCUM
	DESCRIPTION	SERVICE	LEVEL (1)	RATE	DEPR	COST	DEPR
1	PHASE I EXCLUDING COLLECTION SYSTEM	2003					
2 3	STRUCTURES & IMPROVEMENTS		8.5	3.13%	0.2661	\$2,316,526	\$616,428
4	STRUCTURES & IMPROVEMENTS - RECLAIMED WATER DISTRIBUTION		8.5	3 13%	0.2004	100.000	20.005
	POWER GENERATION EQUIPMENT		8.5	5.00%	0.2661 0.4250	100,092 173,477	26,635 73,728
-	PUMPING EQUIPMENT		8.5	5 56%	0.4236	394,879	186,620
-	PUMPING EQUIPMENT - RECLAIMED WATER		8.5	5 56%	0.4726	393,606	186,018
	TREATMENT & DISPOSAL EQUIPMENT		8.5	5 56%	0.4726	5,281,309	2,495,947
	PLANT SEWERS		8.5	2 86%	0.2431	1,067,420	259,490
10	OTHER PLANT & MISCELLANEOUS EQUIP.		8.5	5.56%	0 4726	293,588	138,749
11	PHASE II (EXCLUDING COLLECTION SYSTEM	2007					
	STRUCTURES & IMPROVEMENTS		4.5	3.13%	0 1409	1,824,437	257,063
	PUMPING EQUIPMENT		4.5	5.56%	0 2502	43,871	10,977
	PUMPING EQUIPMENT - RECLAIMED WATER		4 5	5,56%	0 2502	203,395	50,890
	TREATMENT & DISPOSAL EQUIPMENT		4.5	5 56%	0 2502	1,589,709	397,745
	PLANT SEWERS		4.5	2 86%	0.1287	438,813	56,475
1/	OTHER PLANT & MISCELLANEOUS EQUIP.		4.5	5 56%	0 2502	146,352	36,617
18	TOTAL PLANT					14,267,474	4,793,381
						17,207,777	4,700,001
19	COLLECTION SYSTEM						
	COLLECTION SEWERS - FORCE	2003	8.5	3 33%	0,2831	102,169	28,924
	COLLECTION SEWERS - GRAVITY		8.5	2 22%	0 1887	1,005,779	189,791
22	SERVICES TO CUSTOMERS		8.5	2 63%	0 2236	298,602	66,767
23	RECEIVING WELLS (LIFT STATIONS)		8 5	3 33%	0.2831	165,011	46,715
24	COLLECTION SEWERS - FORCE	2004	7.5	3 33%	0.2498	157.844	39,430
	COLLECTION SEWERS - GRAVITY		7.5	2 22%	0.1665	1,553,848	258,716
26	SERVICES TO CUSTOMERS		7.5	2.63%	0 1973	461,337	91,022
27	RECEIVING WELLS ( LIFT STATIONS )		7.5	3.33%	0.2498	254,909	63,676
28	COLLECTION SEWERS - FORCE	2005	6.5	3 33%	0.2165	189,491	41,025
	COLLECTION SEWERS - GRAVITY		6.5	2.22%	0.1443	1,865,659	269,215
30	SERVICES TO CUSTOMERS		6.5	2.63%	0.1710	553,848	94,708
31	RECEIVING WELLS (LIFT STATIONS)		6.5	3.33%	0.2165	306,069	66,264
32	COLLECTION SEWERS - FORCE	2006	5 5	3 33%	0.1832	195,483	35,812
33	COLLECTION SEWERS - GRAVITY		5.5	2 22%	0.1221	1,924,298	234,957
34	SERVICES TO CUSTOMERS		5.5	2 63%	0 1447	571,286	82,665
35	RECEIVING WELLS ( LIFT STATIONS )		5 5	3.33%	0 1832	315,662	57,829
36	COLLECTION SEWERS - FORCE	2007	4.5	3 33%	0.1499	201,373	30,186
37	COLLECTION SEWERS - GRAVITY		4 5	2 22%	0 0999	1,983,039	198,106
38	SERVICES TO CUSTOMERS		45	2.63%	0.1184	588,723	69,705
39	RECEIVING WELLS ( LIFT STATIONS )		4 5	3 33%	0.1499	325,357	48,771
40	COLLECTION SEWERS - FORCE	2008	3.5	3.33%	0.1166	207,365	24,179
41	COLLECTION SEWERS - GRAVITY		3.5	2.22%	0 0777	2,041,678	158,638
42	SERVICES TO CUSTOMERS		3.5	2.63%	0 0921	606,160	55,827
43	RECEIVING WELLS (LIFT STATIONS)		3.5	3.33%	0 1166	334,951	39,055
44	COLLECTION SEWERS - FORCE	2009	2.5	3.33%	0.0833	213,698	17,801
	COLLECTION SEWERS - GRAVITY		2 5	2.22%	0.0555	2,103,880	116,765
	SERVICES TO CUSTOMERS		2.5	2 63%	0.0658	624,594	41,098
47	RECEIVING WELLS (LIFT STATIONS)		2.5	3 33%	0.0833	345,198	28,755
48	COLLECTION SEWERS - FORCE	2010	15	3.33%	0.0500	157,093	7,855
	COLLECTION SEWERS - GRAVITY		1.5	2 22%		1,547,144	51,520
	SERVICES TO CUSTOMERS		1.5	2.63%	0.0395	459,335	18,144
51	RECEIVING WELLS (LIFT STATIONS)		1.5	3.33%	0.0500	253,859	12,693
52	COLLECTION SEWERS - FORCE	2011	0.5	3.33%	0.0167	25,931	433
	COLLECTION SEWERS - GRAVITY		05	2.22%		254,900	2,829
54	SERVICES TO CUSTOMERS		05	2 63%	0.0132	75,689	999
55	RECEIVING WELLS (LIFT STATIONS)		05	3 33%	0.0167	41,748	697
<b>5</b> 6	TOTAL COLLECTION SYSTEM					22,313,009	2,591,571
57	TOTAL					\$36,580,482	\$7,384,952
٠.						400,000,40Z	71,007,002

<sup>58</sup> NOTE (1): SEE NOTE ON PAGE 2 THIS SCHEDULE.

#### NORTH SUMTER UTILITY COMPANY ORIGINAL CERTIFICATE APPLICATION USED AND USEFUL PLANT WHEN SYSTEM IS OPERATING AT 80% OF DESIGNED CAPACITY

	NARUC			PERCENT	PERCENT	USED &	NON-USED
	ACCOUNT		ESTIMATED	USED &	NON-USED	USEFUL	& USEFUL
NO.	NO.	DESCRIPTION	COST	USEFUL	& USEFUL	AMOUNT	AMOUNT
1	WATER	ODCANIZATION (4)	£40.000	4000/		£40.000	
2	301	ORGANIZATION (1)	\$40,000	100%	-	\$40,000	
3	303	LAND	9,180	100%	-	9,180	#000 400
4	304	STRUCTURES & IMPROVEMENTS	1,045,816	80%	20%	836,653	\$209,163
5	307	WELLS	455,599	80%	20%	364,479	91,120
6	309	SUPPLY MAINS	469,078	80%	20%	375,262	93,816
7	310	POWER GENERATION EQUIPMENT	247,930	100%	-	247,930	447.544
8	311	PUMPING EQUIPMENT	589,703	80%	20%	471,762	117,941
9	320	WATER TREATMENT EQUIPMENT	502,528	80%	20%	402,023	100,505
10	320.1	WATER TREATMENT-CHLORINATION	0	80%	20%	0	0
11	330	DISTRIBUTION RESERVOIRS	2,813,219	80%	20%	2,250,575	562,644
12	331	TRANSMISSION & DISTRIBUTION MAINS	9,549,504	80%	20%	7,639,603 4,113,633	1,909,901 1,028,408
13	333	SERVICES					
14	334	METERS & INSTALLATIONS (2)	1,750,400	80%	20%	1,400,320	350,080
15							
16		TOTAL	\$22,614,998			\$18,151,420	\$4,463,578
17	SEWER						
18	351	ORGANIZATION (1)	\$40,000	100%	_	\$40,000	
19	353	LAND	144,450	100%	_	144,450	
20	354	STRUCTURES & IMPROVEMENTS	4,140,963	80%	20%	3,312,770	\$828,193
21	354.6	STRUCTURES & IMPROVEMENTS -	4,140,000	0070	2070	3,312,770	Ψ020,100
22	504.0	RECLAIMED WATER DISTRIBUTION	100,092	100%	_	100,092	
23	355	POWER GENERATION EQUIPMENT	173,477	100%	_	173,477	
24	360	COLLECTION SEWERS - FORCE	1,450,447	80%	20%	1,160,357	290,090
25	361	COLLECTION SEWERS - GRAVITY	14,280,224	80%	20%	11,424,179	2,856,045
26	363	SERVICES TO CUSTOMERS	4,239,573	80%	20%	3,391,659	847,914
27	370	RECEIVING WELLS ( LIFT STATIONS )	2,342,765	80%	20%	1,874,212	468,553
28	371	PUMPING EQUIPMENT	438,750	80%	20%	351,000	87,750
29	371.5	PUMPING EQUIPMENT - RECLAIMED WA	597,001	80%	20%	477,601	119,400
30	380	TREATMENT & DISPOSAL EQUIPMENT	6,871,018	80%	20%	5,496,814	1,374,204
31	381	PLANT SEWERS	1,506,233	80%	20%	1,204,986	
32	389	OTHER PLANT & MISCELLANEOUS EQUI	439,940	80%	20%	351,952	301,247
32	208	OTHER FLANT & MISCELLANEOUS EQUI	438,840	. 60%	20%	301,852	87,988
33		TOTAL	\$36,764,932	:		\$29,503,549	\$7,261,383

<sup>34</sup> NOTES: (1) ESTIMATED LEGAL, ENGINEERING & ACCOUNTING COSTS TO OBTAIN PSC ORIGINAL CERTIFICATE.

<sup>35 (2) 17,504</sup> ERC'S X \$100 @ 100% LEVEL OF OPERATION (BUILDOUT)

#### NORTH SUMTER UTILITY COMPANY ORIGINAL CERTIFICATE APPLICATION ALLOCATION OF TOTAL ESTIMATED PLANT COSTS TO PRIMARY ACCOUNTS - WATER

LINE NO 1 2 3	PHASE LEXCLUDING TRANSMISSION & DISTRIBUTION) STRUCTURES & IMPROVEMENTS WELLS SUPPLY MAINS	YEAR 2003	PHASE COSTS EXCL AFUDC \$343,500 160,000 125,000	15 88% 7 40%	CONTINGENCY/ ADMINISTRATION/ MOBILIZATION/ ENGINEERING \$92,419 43,067	TOTAL PHASE COSTS BEFORE AFUDC \$435,919 203,067	PERCENT 7 51% 3 50%	ADUDC \$23,933 11,154	TOTAL COSTS BY PHASE \$459,853 214,221 167,339
4	POWER GENERATION EQUIPMENT		75,000	5 78%	33,639	158,639	2 73%	8,700	
5	PUMPING EQUIPMENT		135,000	3 47% 6 24%	20,195 36,316	95,195 171,316	1 64% 2 95%	5,226 9,401	100,421 180,717
6	WATER TREATMENT EQUIPMENT		125,000	5 77%	33,581	158,581	2 73%	8,700	167,281
7	WATER TREATMENT-CHLORINATION		125,000	0 00%	33,361	0	0 00%	0,700	107,201
8	DISTRIBUTION RESERVOIRS		1,200,000	55 46%	322,769	1,522,769	26 23%	83,592	1,606,361
9	PHASE II (EXCLUDING TRANSMISSION & DISTRIBUTION)	2007	2,163,500	100 00%	581,985	2,745,485	20 25 70	03,552	2,896,193
10	STRUCTURES & IMPROVEMENTS	200.	437,000	18 15%	118,465	555,465	9 57%	30,498	585,963
11	WELLS		180,000	7 48%	48,822	228,822	3 94%	12,556	241,378
12	SUPPLY MAINS		225,000	9 35%	61,027	286,027	4 93%	15,711	301,739
13	POWER GENERATION EQUIPMENT		110,000	4 57%	29,828	139,828	2 41%	7,680	147,509
14	PUMPING EQUIPMENT		305,000	12 67%	82,697	387,697	6 68%	21,288	408,985
15	WATER TREATMENT EQUIPMENT		250,000	10 39%	67,816	317,816	5 47%	17,432	335,248
16	WATER TREATMENT-CHLORINATION		0	0 00%	0	0	0 00%	0	0
17	DISTRIBUTION RESERVOIRS		900,000	37 39%	244,045	1,144,045	19 71%	62,813	1,206,858
18			2,407,000	100 00%	652,700	3,059,700	100 00%		3,227,680
19	TOTAL		\$4,570,500		\$1,234,685	\$5,805,185		\$318,688	\$6,123,873
20	TRANSMISSION & DISTRIBUTION PHASES I & II								
21	TRANSMISSION & DISTRIBUTION MAINS	2003	\$492,503	65 00%	\$115,247	\$607,750	4 33%	\$28,965	\$636,715
22	SERVICES		265,194	35 00%	62,056	327,250	2 33%	15,597	342,847
23	TRANSMICCION & DICTRIBUTION MAINIC	2204	757,697	100 00%	177,303	935,000	7.440/	44,562	979,562
24 25	TRANSMISSION & DISTRIBUTION MAINS SERVICES	2004	807,495 434,805	65 00% 35 00%	188,955 101,745	996,450 536,550	7 11% 3 83%	47,491 25,572	1,043,941 562,122
26	SERVICES		1,242,299	100 00%	290,701	1,533,000	3 6376	73,063	1.606.063
27	TRANSMISSION & DISTRIBUTION MAINS	2005	970,653	65 00%	227,135	1,197,788	8 54%	57,086	1,254,874
28	SERVICES	2000	522,659	35 00%	122,303	644,963	4 60%	30,739	675,702
29			1,493,312	100 00%	349,438	1,842,750	,	87,825	1,930,575
30	TRANSMISSION & DISTRIBUTION MAINS	2006	999,228	65 00%	233,822	1,233,050	8 79%	58,767	1,291,817
31	SERVICES		538,046	35 00%	125,904	663,950	4 73%	31,644	695,594
32			1,537,275	100 00%	359,725	1,897,000	•	90,411	1,987,411
33	TRANSMISSION & DISTRIBUTION MAINS	2007	1,028,726	65 00%	240,724	1,269,450	9 05%	60,502	1,329,952
34	SERVICES		553,929	35 00%	129,621	683,550	4 87%	32,578	716,128
35			1,582,655	100 00%	370,345	1,953,000		93,080	2,046,080
36	TRANSMISSION & DISTRIBUTION MAINS	2008	1,060,067	65 00%	248,058	1,308,125	9,33%	62,345	1,370,470
37	SERVICES		570,805	35 00%	133,570	704,375	5 02%	33,570	737,945
38	TO A MODERN OF THE PROPERTY OF	2009	1,630,872	100 00%	381,628	2,012,500		95,915	2,108,415
39	TRANSMISSION & DISTRIBUTION MAINS	2009	.,,	65 00%	255,608	1,347,938	9 61%	64,243	1,412,181
40 41	SERVICES		588,178 1.680.508	35 00% 100 00%	137,635 393,242	725,813	5 18%	34,592 98,835	<u>760,405</u> 2.172,585
42	TRANSMISSION & DISTRIBUTION MAINS	2010		65 00%	187,969	991,250	7 07%	47,243	1.038.493
43	SERVICES	2010	432,536	35 00%	101.214	533,750	3 81%	25,438	559,188
44	SERVICES		1,235,816	100 00%	289,184	1,525,000	. 30170	72.681	1,597,681
45	TRANSMISSION & DISTRIBUTION MAINS	2011	132.317	65 00%	30,963	163,280	1 16%	7,782	171,062
46	SERVICES	2011	71,248	35 00%	16,672	87,920	0 63%	4,190	92,111
47	CENTIGEO		203,565	100 00%	47,635	251,200	. 000//	11,972	263,173
71			200,000				· <del></del>	11,012	200,170
48	TOTALTRANSMISSION & DISTRIBUTION PLANT		\$11,364,000		\$2,659,200	\$14,023,200	100 00%	\$668,345	\$14,691,545
49	TOTAL PLANT		\$15,934,500	,	\$3,893,885	19,828,385		\$987,033	\$20,815,418

#### NORTH SUMTER UTILITY COMPANY ORIGINAL CERTIFICATE APPLICATION ALLOCATION OF TOTAL ESTIMATED PLANT COSTS TO PRIMARY ACCOUNTS - WASTEWATER

LINE			PHASE COSTS		CONTINGENCY/ ADMINISTRATION/ MOBILIZATION/	PHASE COSTS BEFORE			TOTAL COSTS
	PHASE   EXCLUDING COLLECTION SYSTEM	YEAR	EXCL.AFUDC	PERCENT	ENGINEERING	AFUDC	PERCENT	ADUDC	BY PHASE
1	STRUCTURES & IMPROVEMENTS	2003	\$1,736,000	23.12%	\$460,158	\$2,196,158	16.24%	\$120,368	\$2,316,526
2	STRUCTURES & IMPROVEMENTS -				. ,				
3	RECLAIMED WATER DISTRIBUTION		75,000	1.00%	19,903	94,903	0.70%	5,189	100,092
4	POWER GENERATION EQUIPMENT		130,000	1.73%	34,432	164,432	1.22%	9,044	173,477
5	PUMPING EQUIPMENT		296,000	3.94%	78,418	374,418	2.76%	20,461	394,879
6	PUMPING EQUIPMENT - RECLAIMED WATER		295,000	3.93%	78,219	373,219	2.75%	20,387	393,606
7	TREATMENT & DISPOSAL EQUIPMENT		3,958,000	52.70%	1,048,890	5,006,890	37.02%	274,419	5,281,309
8	PLANT SEWERS		600,000	10.65%	211,987	1,011,967	7.48%	55,453	1,067,420
9 10	OTHER PLANT & MISCELLANEOUS EQUIP. PHASE II (EXCLUDING COLLECTION SYSTEM	2007	7,510,000	2.93%	58,316 1,990,304	278,316 9,500,304	2.06%	15,272	293,588 10,020,897
11	STRUCTURES & IMPROVEMENTS	200,	1,372,000	42.96%	357,567	1,729,587	12.80%	94,870	1,824,437
12	PUMPING EQUIPMENT		33,000	1.03%	8,573	41,573	0.31%	2,298	43,871
13	PUMPING EQUIPMENT - RECLAIMED WATER		153,000	4.79%	39,868	192,868	1.42%	10,527	203,395
14	TREATMENT & DISPOSAL EQUIPMENT		1,195,500	37.44%	311,623	1,507,123	11.14%	82,586	1,589,709
15	PLANT SEWERS		330,000	10.33%	85,979	415,979	3.08%	22,833	438,813
16	OTHER PLANT & MISCELLANEOUS EQUIP.		110,000	3.45%	28,715	138,715	1.03%	7,838	146,352
17			3,193,500	100.00%	832,326	4,025,826	100.00%	741,344	4,246,577
	TAT. 1								
18	TOTAL		\$10,703,500		\$2,822,630	\$13,526,130		\$741,344	\$14,267,474
	AALI PARIALI BUARRIA								
19 20	COLLECTION SYSTEM COLLECTION SEWERS - FORCE	2003	\$77,396	8.50%	\$20,104	\$97,500	0.46%	\$4,669	\$102,169
21	COLLECTION SEWERS - FORCE COLLECTION SEWERS - GRAVITY	2003	762,048	84.00%	197,952	980,000	4.51%	45,779	1,005,779
22	SERVICES TO CUSTOMERS		226,233	19.00%	58,767	285,000	1.34%	13,602	298,602
23	RECEIVING WELLS (LIFT STATIONS)		125,024	10.50%	32,476	157,500	0.74%	7,511	165,011
24	,,		1,190,700		309,300	1,500,000	-	71,582	1,571,582
25	COLLECTION SEWERS - FORCE	2004			31,061	150,837	0.71%	7,207	157,844
26	COLLECTION SEWERS - GRAVITY		1,177,364	64.00%	305,836	1,483,200	6.96%	70,648	1,553,848
27	SERVICES TO CUSTOMERS		349,530	19.00%	90,795	440,325	2.07%	21,012	461,337
28	RECEIVING WELLS ( LIFT STATIONS )		193,161	10.50%	50,176	243,337	. 1.14% _	11,572	254,909
29			1,839,632	100.00%	477,868	2,317,500	·	110,438	2,427,938
30	COLLECTION SEWERS - FORCE	2005		6.50%	37,294	180,863	0.85%	8,628	189,491
31 32	COLLECTION SEWERS - GRAVITY		1,413,599 419,662	64.00% 19.00%	367,201 109,013	1,780,800 528,675	8.38% 2.48%	84,859 25,173	1,865,659
33	SERVICES TO CUSTOMERS RECEIVING WELLS (LIFT STATIONS)		231,919		60,244	292,183	1.37%	13,906	553,848 306,069
34	ALDEIVING MELLO ( EN 1 DIANONO)		2,208,749		573,751	2.782,500		132,567	2,915,087
35	COLLECTION SEWERS - FORCE	2006			38,467	186,550	0.88%	8,933	195,483
36	COLLECTION SEWERS - GRAVITY		1,458,052		378,748	1,836,800	8.62%	67,498	1,924,298
37	SERVICES TO CUSTOMERS		432,859		112,441	545,300	2.56%	25,986	571,286
38	RECEIVING WELLS ( LIFT STATIONS )		239,212	10.50%	62,138	301,350	1.41%	14,312	315,662
39			2,278,208	100.00%	591,794	2,870,000	_	136,728	3,006,728
40		2007			39,639	192,238	0.90%	9,138	201,373
41	COLLECTION SEWERS - GRAVITY		1,502,505		390,295	1,892,800	8.89%	90,239	1,983,039
42	SERVICES TO CUSTOMERS		446,056	19.00%	115,869	561,925	2.64%	26,798	588,723
43 44	RECEIVING WELLS (LIFT STATIONS)		246,505		64,033	2,957,500	1.48%	14,820	325,357 3,098,492
45	COLLECTION SEWERS - FORCE	2008			40,812	197,925	0.93%	9,440	207,385
48	COLLECTION SEWERS - GRAVITY	2000	1,546,957		401,843	1,948,800	9.15%	92,878	2,041,678
47	SERVICES TO CUSTOMERS		459,253		119,297	578,550	2.72%	27,610	606,160
48	RECEIVING WELLS (LIFT STATIONS)		253,798		65,927	319,725	1.50%	15,226	334,951
49			2,417,121	100.00%	627,879	3,045,000		145,153	3,190,154
50	COLLECTION SEWERS - FORCE	2009	•		42,055	203,953	0.96%	9,745	213,698
51	COLLECTION SEWERS - GRAVITY		1,594,077		414,083	2,008,160	9.43%	95,720	2,103,880
52	SERVICES TO CUSTOMERS		473,242		122,931	596,173	2.80%	28,422	624,594
53 54	RECEIVING WELLS ( LIFT STATIONS )		261,528 2,490,746		67,935 647,004	329,484	1.55%	15,733 149,620	345,198
55	COLLECTION SEWERS - FORCE	2010			30,927	3,137,750 149,988	0.70%	7,105	3,287,370 157,093
56	COLLECTION SEWERS - GRAVITY	20,0	1,172,284		304,516	1,476,800	6.93%	70,344	1,547,144
57	SERVICES TO CUSTOMERS		348,022		90,403	438,425	2.06%	20,910	459,335
58			192,328		49,960	242,288	1.14%	11,572	253,859
59			1,831,694		475,806	2,307,500	-	109,931	2,417,431
60	COLLECTION SEWERS - FORCE	2011			5,098	24,713	0.12%	1,218	25,931
61			193,154		50,174	243,328	1.14%	11,572	254,900
	SERVICES TO CUSTOMERS		57,343		14,895	72,238	0.34%	3,451	75,689
63	RECEIVING WELLS ( LIFT STATIONS )		31,689		8,232	39,921	0.18%	1,827	41,748
64			301,803	100.00%	78,397	380,200		18,068	398,268
65	TOTAL COLLECTION PLANT		\$16,906,313	_	\$4,391,637	\$21,297,950	100.00%	\$1,015,059	\$22,313,009
66	TOTAL PLANT		\$27,809,613	_	\$7,214,267	\$34,824,080	. ,	\$1,758,403	\$36,580,482

### NORTH SUMTER UTILITY COMPANY ORIGINAL CERTIFICATE APPLICATION CALCULATION OF AFUDC EXCLUDING LAND - WATER

		<b>ESTIMATED</b>	ACCUMULATED	ACCUMULATED			
		MONTHLY	CWIP	CWIP	<b>AVERAGE</b>		
LINE		CWIP	BEGINNING	END OF	CWIP	MONTHLY	TOTAL
NO.	MONTH	INCREASE	OF MONTH	MONTH	BALANCE	AFUDC	CAPITALIZED
	TREATM	NT PLANT					
1	1	\$34,522		\$34,522	\$17,261	\$133	\$34,655
2	2	34,522	\$34,655	69,178	51,917	401	69,579
3	3	34,522	69,579	104,101	86,840	671	104,772
4	4	34,522	104,772	139,294	122,033	943	140,237
5	5	34,522	140,237	174,760	157,499	1,217	175,977
6	6	34,522	175,977	210,499	193,238	1,494	211,993
7	7	34,522	211,993	246,515	229,254	1,772	248,287
8	8	34,522	248,287	282,810	265,549	2,053	284,863
9	9	34,522	284,863	319,385	302,124	2,335	321,720
10	10	34,522	321,720	356,242	338,981	2,620	358,862
11	11	34,522	358,862	393,385	376,124	2,907	396,292
12	12	34,522	396,292	430,814	413,553	3,197	434,011
13	13	449,243	434,011	883,254	658,633	5,091	888,345
14	14	449,243	888,345	1,337,588	1,112,967	8,603	1,346,191
15	15	449,243	1,346,191	1,795,434	1,570,813	12,142	1,807,576
16	16	449,243	1,807,576	2,256,819	2,032,198	15,708	2,272,527
17	17	449,243	2,272,527	2,721,770	2,497,149	19,302	2,741,072
18	18	449,243	2,741,072	3,190,316	2,965,694	22,923	3,213,239
19	19	449,243	3,213,239	3,662,482	3,437,860	26,573	3,689,055
20	20	449,243	3,689,055	4,138,298	3,913,676	30,251	4,168,549
21	21	449,243	4,168,549	4,617,792	4,393,170	33,957	4,651,749
22	22	449,243	4,651,749	5,100,992	4,876,370	37,692	5,138,684
23	23	449,243	5,138,684	5,587,927	5,363,305	41,455	5,629,382
24	24	449,243	5,629,382	6,078,625	5,854,003	45,248	6,123,873
25	TOTAL	\$5,805,185				\$318,688	\$6,123,873
25	IOIAL	\$3,003,103	•			Ψ310,000	Ψ0, 120,070
26	TRANSM	ISSION & DIST	RIBUTION SYSTE	М			
27	1	1,168,600	\$0	\$1,168,600	\$584,300	\$4,516	\$1,173,116
28	2	1,168,600	1,173,116	2,341,716	1,757,416	13,584	2,355,300
29	3	1,168,600	2,355,300	3,523,900	2,939,600	22,722	3,546,622
30	4	1,168,600	3,546,622	4,715,222	4,130,922	31,930	4,747,152
31	5	1,168,600	4,747,152	5,915,752	5,331,452	41,209	5,956,961
32	6	1,168,600	5,956,961	7,125,561	6,541,261	50,560	7,176,121
33	7	1,168,600	7,176,121	8,344,721	7,760,421	59,984	8,404,705
34	8	1,168,600	8,404,705	9,573,305	8,989,005	69,480	9,642,785
35	9	1,168,600	9,642,785	10,811,385	10,227,085	79,050	10,890,435
36	10	1,168,600	10,890,435	12,059,035	11,474,735	88,693	12,147,728
37	11	1,168,600	12,147,728	13,316,328	12,732,028	98,412	13,414,740
38	12	1,168,600	13,414,740	14,583,340	13,999,040	108,205	14,691,545
50	12	1,100,000	0,7,7,7	,000,0 70	,	.50,200	,550 1,550
39		\$14,023,200	_			\$668,345	\$14,691,545
			-				

<sup>40</sup> NOTE: AFUDC IS BASED ON AN ANNUAL RATE OF 9.68% (PER SCHEDULE NO. 8) DISCOUNTED TO

<sup>41</sup> A MONTHLY RATE OF 0.7729457%

### NORTH SUMTER UTILITY COMPANY ORIGINAL CERTIFICATE APPLICATION CALCULATION OF AFUDC EXCLUDING LAND - WASTEWATER

		ESTIMATED MONTHLY	ACCUMULATED CWIP	ACCUMULATED CWIP	AVERAGE		
LINE		CWIP	BEGINNING	END OF	CWIP	MONTHLY	TOTAL
NO	MONTH	INCREASE	OF MONTH	MONTH	BALANCE	AFUDC	CAPITALIZED
1	TREATMEN						
2	1	\$79,450		\$79,450	\$39,725	\$307	\$79,757
3	2	79,450	\$79,757	159,207	119,482	924	160,131
4	3	79,450	160,131	239,580	199,855	1,545	241,125
5	4	79,450	241,125	320,575	280,850	2,171	322,746
6	5	79,450	322,746	402,196	362,471	2,802	404,998
7	6	79,450	404,998	484,448	444,723	3,437	487,885
8	7	79,450	<b>4</b> 87, <b>8</b> 85	567,334	527,609	4,078	571,412
9	8	79,450	571,412	650,862	611,137	4,724	655,586
10	9	79,450	<b>6</b> 55,586	735,036	695,311	5,374	740,410
11	10	79,450	740,410	819,859	780,134	6,030	825,889
12	11	79,450	825,889	905,339	865,614	6,691	912,030
13	12	79,450	912,030	991,480	951,755	7,357	998,837
14	13	1,047,728	998,837	2,046,565	1,522,701	11,770	2,058,335
15	14	1,047,728	2,058,335	3,106,062	2,582,198	19,959	3,126,021
16	15	1,047,728	3,126,021	4,173,749	3,649,885	28,212	4,201,961
17	16	1,047,728	4,201,961	5,249,689	4,725,825	36,528	5,286,217
18	17	1,047,728	5,286,217	6,333,945	5,810,081	44,909	6,378,854
19	18	1,047,728	6,378,854	7,426,581	6,902,717	53,354	7,479,935
20	19	1,047,728	7,479,935	8,527,663	8,003,799	61,865	8,589,528
21	20	1,047,728	8,589,528	9,637,256	9,113,392	70,442	9,707,698
22	21	1,047,728	9,707,698	10,755,426	10,231,562	79,084	10,834,510
23	22	1,047,728	10,834,510	11,882,237	11,358,373	87,794	11,970,031
24	23	1,047,728	11,970,031	13,017,759	12,493,895	96,571	13,114,330
25	24 -	1,047,728	13,114,330	14,162,058	13,638,194	105,416	14,267,474
26	=	\$13,526,130				\$741,344	\$14,267,474
27	COLLECTIO	N SYSTEM					
28	1	\$1,774,829		\$1,774,829	\$887,415	\$6,859	\$1,781,688
29	2	1,774,829	\$1,781,688	3,556,517	2,669,103	20,631	3,577,148
30	3	1,774,829	3,577,148	5,351,978	4,464,563	34,509	5,386,487
31	4	1,774,829	5,386,487	7,161,316	6,273,901	48,494	7,209,810
32	5	1,774,829	7,209,810	8,984,639	8,097,224	62,587	9,047,226
33	6	1,774,829	9,047,226	10,822,055	9,934,640	76,789	10,898,844
34	7	1,774,829	10,898,844	12,673,673	11,786,259	91,101	12,764,774
35	8	1,774,829	12,764,774	14,539,603	13,652,189	105,524	14,645,127
36	9	1,774,829	14,645,127	16,419,957	15,532,542	120,058	16,540,015
37	10	1,774,829	16,540,015	18,314,844	17,427,429	134,705	18,449,549
38	11	1,774,829	18,449,549	20,224,378	19,336,963	149,464	20,373,842
39	12	1,774,829	20,373,842	22,148,671	21,261,256	164,338	22,313,009
40	r	\$21,297,950				\$1,015,059	\$22,313,009

<sup>41</sup> NOTE: AFUDC IS BASED ON THE ANNUAL RATE OF RETURN (SCHEDULE NO. 8) DISCOUNTED TO

<sup>42</sup> A MONTHLY RATE OF 0.7729457%

# NORTH SUMTER UTILITY COMPANY ORIGINAL CERTIFICATE APPLICATION PROFORMA COST OF CAPITAL RECONCILED TO RATE BASE WHEN SYSTEMS ARE OPERATING AT 80% OF DESIGNED CAPACITY

			COST OF							
LINE			ESTIMATED	PERCENT	EACH	WEIGHTED				
NO		CAPITAL STRUCTURE	BALANCE	RATIO	PERCENT	COST				
1	EQUITY		\$4,524,026	40	9.94	3.98				
2	DEBT		6,786,038	60	9.50	5.70				
3	TOTAL		\$11,310,064	100	_	9.68				

- 4 NOTE. A PROFORMA CAPITAL STRUCTURE CONSISTING OF 40% EQUITY AND 60% DEBT IS PROPOSED
- 5 IN ORDER THAT THE INITIAL RATES ESTABLISHED IN THIS PROCEEDING WILL PROVIDE ADEQUATE
- 6 FINANCIAL RESOURCES.
- 7 EQUITY CONTRIBUTIONS WILL BE MADE AS REQUIRED BY THE STOCKHOLDERS TO FINANCE
- 8 THE OPERATIONS OF THE UTILITY IN THE INITIAL YEARS OF DEVELOPMENT.
- 9 DEBT FINANCING WILL BE IN THE FORM OF CONSTRUCTION LOANS FROM BANKS. THE COST SHOWN
- 10 ABOVE IS BASED ON THE EXPERIENCE FOR SIMILAR LOANS RECEIVED BY A RELATED COMPANY.

## NORTH SUMTER UTILITY COMPANY ORIGINAL CERTIFICATE APPLICATION CALCULATION OF PROPOSED SERVICE AVAILABILITY CHARGES MAIN EXTENSION CHARGE & METER & INSTALLATION FEE

		RECOVERABLE		MAIN EXTENSION
LINE		ESTIMATED	CAPACITY	CHARGE PER
NO.	DESCRIPTION	COSTS	(ERC'S)	ERC
	MAIN EXTENSION CHARGES			
1	WATER			
2	TRANSMISSION & DISTRIBUTION MAINS	\$9,549,504	17,504	\$546
3	SERVICES	5,142,041	17,504	294
4		\$14,691,545		\$839
5	TOTAL			
6	WASTEWATER			
7	COLLECTION SEWERS - FORCE	\$1,450,447	15,276	\$95
8	COLLECTION SEWERS - GRAVITY	14,280,224	15,276	935
9	SERVICES TO CUSTOMERS	4,239,573	15,276	278
10	RECEIVING WELLS ( LIFT STATIONS )	2,342,765	15,276	153
11	TOTAL	\$22,313,009		\$1,461
12	METER & INSTALLATION FEE (5/8 X 3/4)			
13	COST OF METER & FITTINGS	\$50		
14	METER BOX	20		
15	INSTALLATION ( 1/2 HR. @ \$16)	8_		
		78		
16	0VERHEAD @ 15%	12		
17	ADMINISTRATION ( 1/2 HR @ \$20)	10		
18	TOTAL	\$100		

<sup>19</sup> NOTE: THE REQUESTED MAIN EXTENSION CHARGES ARE DESIGNED TO CONFORM TO THE MINIMUM

<sup>20</sup> GUIDELINE LEVELS SET FORTH IN RULE 25-30.580 F.A.C.

## NORTH SUMTER UTILITY COMPANY ORIGINAL CERTIFICATE APPLICATION CIAC AND ACCUMULATED AMORTIZATION OF CIAC WHEN SYSTEM IS OPERATING AT 80% OF DESIGNED CAPACITY

			NO. OF			FACTOR FOR	
LINE			NEW	CIAC	AMORTIZATION		ACCUMULATED
NO.	YEAR	DESCRIPTION	ERC'S	COLLECTIONS	RATE	BUILDOUT	AMORTIZATION
1	WATER 1	MAIN EXTENSION CHARGE	624	\$523,536	2.39%	7.50	\$93,844
2		METER FEES	624	62,400	5.00%	7.50	23,400
3	2	MAIN EXTENSION CHARGE	1,259	1,056,301	2.39%	6.50	164,096
4		METER FEES	1,259	125,900	5.00%	6.50	40,918
5	3	MAIN EXTENSION CHARGE	1,662	1,394,418	2.39%	5.50	183,296
6		METER FEES	1,662	166,200	5.00%	5.50	45,705
_							
7	4	MAIN EXTENSION CHARGE	1,890	1,585,710	2.39%	4.50	170,543
8		METER FEES	<b>1</b> ,890	189,000	5.00%	4.50	42,525
9	5	MAIN EXTENSION CHARGE	2,470	2,072,330	2.39%	3.50	173,350
10		METER FEES	2,470	247,000	5.00%	3.50	43,225
11	6	MAIN EYTENSION CHARGE	1 000	1 660 610	2 200/	2.50	00.750
11 12	0	MAIN EXTENSION CHARGE METER FEES	1,990 1,990	1,669,610 199,000	2.39% 5.00%	2.50 2.50	99,759 24,875
			1,000	, , , , ,	0.0070		21,010
13	7	MAIN EXTENSION CHARGE	2,230	1,870,970	2.39%	1.50	67,074
14		METER FEES	2,230	223,000	5.00%	1.50	16,725
15	8	MAIN EXTENSION CHARGE	1,878	1,575,642	2.39%	0.50	18,829
16	J	METER FEES	1,878	187,800	5.00%	0.50	4,695
17		TOTAL	14,003	\$13,148,817	:		\$1,212,860
18	SEWER						
19	1	MAIN EXTENSION CHARGE	579	\$845,919	2.49%	7.50	\$157,975
				,			. ,
20	2	MAIN EXTENSION CHARGE	1,206	1,761,966	2.49%	6.50	285,174
21	3	MAIN EXTENSION CHARGE	1,593	2,327,373	2.49%	5.50	318,734
21	3	WAIN EXTENSION SHAREE	1,000	2,021,010	2.4370	0.00	310,734
22	4	MAIN EXTENSION CHARGE	1,779	2,599,119	2.49%	4.50	291,231
	_		0.400		0.400/		
23	5	MAIN EXTENSION CHARGE	2,139	3,125,079	2.49%	3.50	272,351
24	6	MAIN EXTENSION CHARGE	1,079	1,576,419	2.49%	2.50	98,132
	-		, -	. ,			,,,
25	7	MAIN EXTENSION CHARGE	2,008	2,933,688	2.49%	1.50	109,573
26	8	MAIN EXTENSION CHARGE	1,838	2,685,318	2.49%	0.50	33,432
07		TOTAL	40 004	\$17.0E4.004			<b>64</b> F66 600
27		TOTAL	12,221	\$17,854,881	=		\$1,566,603

<sup>28</sup> NOTE: CIAC IS BASED ON MAIN EXTENSION CHARGES OF \$904 AND \$1,160 FOR WATER AND WASTEWATER

<sup>29</sup> RESPECTIVELY THE FACTOR FOR AMORTIZATION IS BASED ON THE HALF YEAR CONVENTION.

# NORTH SUMTER UTILITY COMPANY ORIGINAL CERTIFICATE APPLICATION PROFORMA STATEMENTS OF OPERATION WHEN PLANTS ARE OPERATING AT 80% OF DESIGNED CAPACITY

LINE NO.	DESCRIPTION	ESTIMATED COSTS	PROFORMA ADJUSTMENTS		PROFORMA AMOUNTS	SCHEDULE REFERENCE
1	WATER		ADJUSTNENTS		AMOUNTS	KEFEKENCE
2	OPERATING REVENUE		\$2,257,359	(C)	\$2,257,359	
3	OPERATING EXPENSES:		Ψ2,237,339	(0)	\$2,237,339	
4	OPERATION & MAINTENANCE (O&M)	\$1,297,680			1,297,680	12
5	DEPRECIATION	623,048	(458,732)	(A)	164,316	4
6	TAXES OTHER THAN INCOME	020,010	428,432	٠,	428,432	•
7		1,920,728	(30,299)	. (2)	1,890,429	
				•		
8	OPERATING INCOME (LOSS)	(\$1,920,728)	\$2,287,658		\$366,930	
				•		
9	RATE BASE	\$3,790,601			\$3,790,601	2
10	RATE OF RETURN	-50.67%			9.68%	8
				•		
11	SEWER					
12	OPERATING REVENUE		\$4,237,507	(C)	\$4,237,507	
13	OPERATING EXPENSES:			•		
14	OPERATION & MAINTENANCE (O&M)	\$2,296,860			2,296,860	13
15	DEPRECIATION	1,204,411	(676,269)	(A)	528,142	4
16	TAXES OTHER THAN INCOME		684,621	(B)	684,621	
17		3,501,271	8,352		3,509,623	
18	OPERATING INCOME (LOSS)	(\$3,501,271)	\$4,229,155		\$727,884	
19	RATE BASE	\$7,519,462			\$7,519,462	2
		7.1-1-1/2		•		_
20	RATE OF RETURN	-46.56%			9.68%	8

## NORTH SUMTER UTILITY COMPANY ORIGINAL CERTIFICATE APPLICATION ADJUSTMENTS TO PROFORMA STATEMENTS OF OPERATIONS WHEN PLANTS ARE OPERATING AT 80% OF DESIGNED CAPACITY

LINE			
NO.	DESCRIPTION	WATER	SEWER
1	(A) DEPRECIATION EXPENSE		
2	NON-USED & USEFUL DEPRECIATION EXPENSE	\$107,927	\$231,682
3	ADJUSTMENT FOR CIAC AMORTIZATION:		
4	TOTAL MAIN EXTENSION CHARGES	11,748,517	17,854,881
5	COMPOSITE AMORTIZATION RATE	2.39%	2.49%
6		280,790	444,587
7	TOTAL METER FEES	1,400,300	
8	AMORTIZATION RATE	5.00%	
9		70,015	
10	TOTAL CIAC AMORTIZATION	350,805	444,587
11	TOTAL DEPRECIATION EXPENSE ADJUSTMENT	\$458,732	\$676,269
12	NOTE. SEE SCHEDULE NO. 4 FOR COMPUTATION OF COMPO	SITE AMORTIZAT	TION RATES.
13	(B) TAXES OTHER THAN INCOME		
14	(1) REAL ESTATE TAXES:		
15	COST OF LAND	\$9,180	\$144,450
16	FACTOR FOR SUMTER COUNTY MILLAGE RATE (21 MILLS)	0.0210	0.0210
	•		
17	ESTIMATED REAL ESTATE TAXES	193	3,033
18	(2) PERSONAL PROPERTY TAXES:		
19	TOTAL USED & USEFUL PLANT @ 80% LEVEL		
20	OF OPERATION (SCHEDULE NO.5)	18,142,240	29,359,099
21	ACCUMULATED DEPRECIATION @ 80% LEVEL		
22	OF OPERATION (SCHEDULE NO.4)	(2,587,072)	(5,982,916)
23	ESTIMATED USED & USEFUL ASSESSED VALUE	15,555,168	23,376,183
24	SUMTER COUNTY MILLAGE RATE (21 MILLS)	0.0210	0.0210
25	ESTIMATED PERSONAL PROPERTY TAXES	326,659	400.000
25	ESTIMATED PERSONAL PROPERTY TAXES	320,039	490,900
26	TOTAL PROPERTY TAXES	326,851	493,933
27	(3) REGULATORY ASSESSMENT FEES (RAF'S):		
28	TOTAL REVENUE REQUESTED	2 257 250	4 227 507
20 29	RAF RATE	2,257,359	4,237,507
29	RAF RATE	4.50%	4.50%
30	TOTAL RAF'S	101,581	190,688
31	TOTAL TAXES OTHER THAN INCOME	\$428,432	\$684,621
32	(C) OPERATING REVENUE		
33	OPERATING REVENUE REQUIRED TO REALIZE A		
34	9.68% RATE OF RETURN WHEN OPERATING		
35	@ 80% OF DESIGNED CAPACITY	\$2,257,359	\$4,237,507
50	@ 3370 G. BEGIGITES G. 11 / 1011 1	Ψε,ευ,,υυυ	Ψ¬,ευ,,υυ/

# NORTH SUMTER UTILITY COMPANY ORIGINAL CERTIFICATE APPLICATION OPERATION & MAINTENANCE EXPENSE WHEN PLANTS ARE OPERATING AT 80% OF DESIGNED CAPACITY

LINE	NARUC	BECODIFIEN	PROFORMA
NO.		DESCRIPTION	AMOUNT
1	WATER		
2	632	CONTRACTUAL SERVICES - ACCOUNTING	\$11,400
3	633	CONTRACTUAL SERVICES - LEGAL	2,700
4	634	CONTRACTUAL SERVICES - MANAGEMENT	46,100
5	634.1	CONTRACTUAL SERVICES - BILLING, COLLECTIONS,	
6		REGULATORY REPORTING, CUSTOMER SERVICE	50,400
7	636	CONTRACTUAL SERVICES - OTHER (THIRD PARTY CONTRACT	
8		FOR TOTAL OPERATION & MAINTENANCE OF PLANT ) -	
9		BREAKDOWN IS AS FOLLOWS:	
10		LABOR & BENEFITS	696,840
11		CHEMICALS	32,460
12		ELECTRIC POWER	105,480
13		REPAIRS & MAINTENANCE	48,360
14		LABORATORY TESTING	54,840
15		TRANSPORTATION EXPENSE	58,080
16		MATERIALS & SUPPLIES	59,340
17		MISCELLANEOUS	127,680
18		TOTAL CONTRACT SERVICES - OTHER	1,183,080
19	657	INSURANCE - PHYSICAL DAMAGE & GENERAL LIABILITY	4,000
20		TOTAL OPERATION & MAINTENANCE EXPENSE	\$1,297,680

# NORTH SUMTER UTILITY COMPANY ORIGINAL CERTIFICATE APPLICATION OPERATION & MAINTENANCE EXPENSE WHEN PLANTS ARE OPERATING AT 80% OF DESIGNED CAPACITY

LINE NO.	NARUC ACCOUNT	DESCRIPTION	PROFORMA AMOUNT
1	SEWER	DECOMI HON	AMOUNT
2	732	CONTRACTUAL SERVICES - ACCOUNTING	\$11,400
3	733	CONTRACTUAL SERVICES - LEGAL	2,700
4	734	CONTRACTUAL SERVICES - MANAGEMENT	46,100
5	734.1	CONTRACTUAL SERVICES - BILLING, COLLECTIONS,	
6		REGULATORY REPORTING, CUSTOMER SERVICE	50,400
7	736	CONTRACTUAL SERVICES - OTHER (THIRD PARTY CONTRACT	
8		FOR TOTAL OPERATION & MAINTENANCE OF PLANT ) -	
9		BREAKDOWN IS AS FOLLOWS:	
10		LABOR & BENEFITS	931,980
11		CHEMICALS	93,480
12		ELECTRIC POWER	412,740
13		REPAIRS & MAINTENANCE	112,920
14		LABORATORY TESTING	66,120
15		TRANSPORTATION EXPENSE	106,440
16		MATERIALS & SUPPLIES	120,660
17		MISCELLANEOUS	119,880
18		SLUDGE REMOVAL	218,040
19		TOTAL CONTRACT SERVICES - OTHER	2,182,260
20	757	INSURANCE - PHYSICAL DAMAGE & GENERAL LIABILITY	4,000
21		TOTAL OPERATION & MAINTENANCE EXPENSE	\$2,296,860

# NORTH SUMTER UTILITY COMPANY SCHEDULE OF ERC'S BY METER SIZE AND CUSTOMER CLASSIFICATION WHEN SYSTEMS ARE OPERATING AT 80% OF DESIGNED CAPACITY

LINE		NO, OF	ERC'S
NO.	CUSTOMER CLASS & METER SIZE	WATER	SEWER
1	RESIDENTIAL:		
2	5/8 X 3/4"	10,160	10,160
3	COMMERCIAL:		
4	5/8 X 3/4"	224	120
5	1"	1,345	721
6	1-1/2"	512	274
7	2"	576	309
8	3"	704	378
9	4"	482	259
10		3,843	2,061
11	TOTAL	14,003	12,221

EXHIBIT "H"

#### WATER TARIFF

### NORTH SUMTER UTILITY COMPANY, LLC NAME OF COMPANY

FILED WITH

FLORIDA PUBLIC SERVICE COMMISSION

#### WATER TARIFF

### NORTH SUMTER UTILITY COMPANY, LLC NAME OF COMPANY

1100 Main Street

The Villages, Florida 32159 (ADDRESS OF COMPANY)

352-753-2270
(Business & Emergency Telephone Numbers)

FILED WITH

FLORIDA PUBLIC SERVICE COMMISSION

H. G. MORSE ISSUING OFFICER

PRESIDENT TITLE

#### WATER TARIFF

#### Table of Contents

#### Sheet Number

Communities Served Listing "Held for Future Use"4.0
Description of Territory Served
Index of
Rates and Charges Schedules11.0
Rules and Regulations6.0 - 6.1
Service Availability Policy23.0
Standard Forms18.0
Technical Terms and Abbreviations
Territory Served

H. G. MORSE ISSUING OFFICER

Certificate

NAME OF COMPANY: NORTH SUMTER UTILITY COMPANY, LLC

WATER TARIFF

#### TERRITORY SERVED

CERTIFICATE NUMBER -

<u>COUNTY</u> - Sumter

COMMISSION ORDER(s) APPROVING TERRITORY SERVED -

Order Number Date Issued Docket Number Filing Type

PSC-01-XXXX-FOF-WS Original

(Continued to Sheet No. 3.1)

H. G. MORSE ISSUING OFFICER

PRESIDENT TITLE

WATER TARIFF

(Continued from Sheet No. 3.0)

#### DESCRIPTION OF TERRITORY SERVED

A PARCEL OF LAND LYING WITHIN SECTIONS 13, 14, 15, 16, 17, 22, 23, 24, 26, 27, 28, 33, 34 AND 35, TOWNSHIP 18 SOUTH, RANGE 23 EAST, AND WITHIN SECTIONS 2, 3 AND 4, TOWNSHIP 19 SOUTH, RANGE 23 EAST, SUMTER COUNTY, FLORIDA, DESCRIBED AS FOLLOWS:

BEGIN AT THE INTERSECTION OF THE NORTH RIGHT-OF-WAY LINE OF COUNTY ROAD 466-A WITH THE WEST LINE OF THE EAST 3/4 OF SECTION 3, TOWNSHIP 19 SOUTH, RANGE 23 EAST, SUMTER COUNTY, FLORIDA: THENCE RUN EASTERLY ALONG THE NORTH RIGHT-OF-WAY LINE OF COUNTY ROAD 466-A TO THE WEST LINE OF THE SE1/4 OF THE NE1/4 OF SECTION 3; THENCE RUN NORTHERLY TO THE NORTHWEST CORNER OF SAID SE1/4 OF NE1/4; THENCE RUN EASTERLY TO THE NORTHEAST CORNER OF SAID SE1/4 OF NE1/4; THENCE ALONG THE EAST LINE OF SAID SEI/4 OF NEI/4 RUN SOUTHERLY TO THE NORTH RIGHT-OF-WAY LINE OF COUNTY ROAD 466-A; THENCE ALONG SAID RIGHT-OF-WAY LINE RUN EASTERLY TO THE WEST LINE OF THE EAST 70 YARDS OF THE SW1/4 OF THE NW1/4 OF SECTION 2; THENCE RUN NORTHERLY TO THE NORTHWEST CORNER OF THE SOUTH 140 YARDS OF THE SW 1/4 OF THE NW 1/4 OF SECTION 2: THENCE ALONG THE NORTH LINE OF SAID SOUTH 140 YARDS OF SW 1/4 OF NW 1/4 RUN EASTERLY TO THE EAST LINE OF SAID SW 1/4 OF THE NW 1/4; THENCE ALONG SAID EAST LINE RUN SOUTHERLY TO THE NORTH RIGHT-OF-WAY LINE OF COUNTY ROAD 466-A: THENCE ALONG SAID RIGHT-OF-WAY LINE RUN EASTERLY TO THE EAST LINE OF THE NW 1/4 OF SECTION 2; THENCE RUN NORTHERLY TO THE SOUTHEAST CORNER OF THE W1/2 OF SECTION 35; THENCE CONTINUE NORTHERLY TO THE SOUTHEAST CORNER OF THE W1/2 OF SECTION 26; THENCE CONTINUE NORTHERLY TO THE SOUTHWEST CORNER OF THE SE1/4 OF SECTION 23; THENCE RUN EASTERLY TO THE SOUTHWEST CORNER OF SECTION 24; THENCE CONTINUE EASTERLY TO THE SOUTHEAST CORNER OF THE W/12 OF THE SW1/4 OF SECTION 24: THENCE ALONG THE EAST LINE OF SAID W1/2 OF SW1/4 RUN NORTHERLY TO NORTH LINE OF OLD DIRT ROAD; THENCE ALONG SAID NORTH LINE RUN NORTHEASTERLY TO THE EAST LINE OF THE W1/2 OF SE1/4 OF SW1/4 OF SECTION 24; THENCE RUN NORTHERLY TO THE SOUTHWEST CORNER OF THE E1/2 OF THE NE1/4 OF THE SW1/4 OF SECTION 24; THENCE RUN EASTERLY TO THE SOUTHEAST CORNER OF SAID E1/2 OF NE1/4 OF SW1/4; THENCE RUN NORTHERLY TO THE SOUTHWEST CORNER OF THE SW1/4 OF THE NW1/4 OF THE NE1/4 OF SECTION 24: THENCE RUN EASTERLY TO THE SOUTHEAST CORNER OF THE E1/2 OF THE NW1/4 OF THE NE1/4 OF SECTION 24; THENCE RUN NORTHERLY TO THE NORTHEAST CORNER OF SAID E1/2 OF NW1/4 OF NE1/4 OF SECTION 24; THENCE RUN EASTERLY ALONG THE SOUTH LINE OF THE SEI/4 OF SECTION 13 TO THE SOUTHWESTERLY RIGHT-OF-WAY LINE OF COUNTY ROAD 466; THENCE ALONG SAID RIGHT-OF-WAY LINE RUN NORTHWESTERLY AND WESTERLY TO THE EAST LINE OF SECTION 14; THENCE CONTINUING ALONG SAID RIGHT-OF-WAY LINE RUN WESTERLY TO THE WEST LINE OF SECTION 14; THENCE CONTINUING ALONG SAID RIGHT-OF-WAY LINE RUN WESTERLY, NORTHWESTERLY AND WESTERLY TO THE WEST LINE OF SECTION 15: THENCE CONTINUING ALONG THE SOUTH RIGHT-OF-WAY LINE OF COUNTY ROAD 466 RUN WESTERLY TO THE WEST LINE OF THE E1/2 OF THE SW 1/4 OF THE NE1/4 OF SECTION 16; THENCE ALONG SAID WEST LINE RUN SOUTHERLY TO THE NORTH LINE OF THE NW1/4 OF THE SW1/4 OF SECTION 16: THENCE RUN WESTERLY TO THE EAST 1/4 SECTION CORNER OF SECTION 17: THENCE NORTH ALONG SECTION LINE 218.50 FEET; THENCE WEST PARALLEL WITH EAST-WEST MID-SECTION LINE TO THE EAST LINE

(Continued on Sheet No. 3.2)

H. G. MORSE ISSUING OFFICER

WATER TARIFF

(Continued from Sheet No. 3.1)

#### DESCRIPTION OF TERRITORY SERVED CONTINUED

OF THE WEST 660. FEET OF THE NEI/4 OF SECTION 17; THENCE SOUTH 218.50 FEET; THENCE WEST ALONG SECTION LINE 660. FEET TO THE NORTHWEST CORNER OF THE SE1/4 OF SECTION 17; THENCE SOUTH TO THE SOUTHWEST CORNER OF THE SE1/4 OF SECTION 17; THENCE RUN EASTERLY TO THE SOUTHWEST CORNER OF SECTION 16; THENCE CONTINUE EASTERLY TO THE NORTHWEST CORNER OF SECTION 22; THENCE ALONG THE WEST LINE OF SECTION 22 RUN SOUTHERLY TO THE WATERS ON THE NORTHERLY EDGE OF LAKE MIONA: THENCE RUN SOUTHWESTERLY TO THE INTERSECTION OF THE WEST LINE OF GOVERNMENT LOT 1 OF SECTION 28 WITH THE WATERS ON THE SOUTHERLY EDGE OF LAKE MIONA; THENCE RUN SOUTHERLY TO THE SOUTHWEST CORNER OF GOVERNMENT LOT 1; THENCE RUN EASTERLY TO THE SOUTHEAST CORNER OF GOVERNMENT LOT 1: THENCE RUN SOUTHERLY TO THE NORTHEAST CORNER OF THE SOUTH 1/4 OF SECTION 28; THENCE ALONG THE NORTH LINE OF SAID SOUTH 1/4 RUN WESTERLY TO THE EAST RIGHT-OF-WAY LINE OF COUNTY ROAD 121; THENCE RUN SOUTHERLY ALONG SAID RIGHT-OF-WAY LINE TO THE SOUTH LINE OF SECTION 28; THENCE RUN EASTERLY TO THE NORTHEAST CORNER OF SECTION 33; THENCE RUN SOUTHERLY TO THE NORTHEAST CORNER OF THE E1/2 OF THE SE1/4 OF SECTION 33; THENCE RUN WESTERLY TO THE NORTHWEST CORNER OF SAID E1/2 OF SE1/4; THENCE RUN SOUTHERLY TO THE SOUTHWEST CORNER OF SAID E1/2 OF SE1/4; THENCE RUN EASTERLY TO THE NORTHWEST CORNER OF THE E1/2 OF THE NE1/4 OF THE NE1/4 OF SECTION 4; THENCE RUN SOUTHERLY TO THE SOUTHWEST CORNER OF SAID E1/2 OF NE1/4 OF NE1/4 OF SECTION 4; THENCE RUN EASTERLY TO THE SOUTHEAST CORNER OF THE NWI/4 OF THE NWI/4 OF SECTION 3; THENCE ALONG THE WEST LINE OF THE E3/4 OF SECTION 3 RUN SOUTHERLY TO THE POINT OF BEGINNING.

#### TOGETHER WITH THE FOLLOWING-DESCRIBED PARCEL:

THAT PORTION OF THE NORTH 1/2 OF THE SOUTH 1/2 OF SECTION 28, TOWNSHIP 18 SOUTH, RANGE 23 EAST, SUMTER COUNTY, FLORIDA, LYING EASTERLY OF AND ADJOINING THE FOLLOWING-DESCRIBED LINE:

COMMENCE AT THE SOUTHEAST CORNER OF LOT 88, THE FAIRWAYS AT ROLLING HILLS, FIRST ADDITION, AS RECORDED IN PLAT BOOK 4, PAGES 126 AND 126-A, PUBLIC RECORDS OF SUMTER COUNTY, FLORIDA; THENCE ALONG THE SOUTH LINE OF AFORESAID NORTH 1/2 OF SOUTH 1/2 RUN N89°57'01"E 70.00 FEET TO THE POINT OF BEGINNING; THENCE N46°03'58"E 185.55 FEET; THENCE N07°00'05"E 90.00 FEET TO THE SOUTHEASTERLY CORNER OF LOT 87 OF AFORESAID PLAT OF THE FAIRWAYS AT ROLLING HILLS, FIRST ADDITION; THENCE ALONG SAID PLATTED BOUNDARY WITH THE FOLLOWING COURSES: N07°00'05"E 122.81 FEET; THENCE N09°52'33"E 212.94 FEET; THENCE N12°06'54"E 94.30 FEET; THENCE N19°58'25"E 95.90 FEET; THENCE N22°49'24"E 100.04 FEET; THENCE N36°40'10"E 92.46 FEET TO THE MOST EASTERLY CORNER OF LOT 81 OF THE FAIRWAYS AT ROLLING HILLS, FIRST ADDITION; THENCE DEPARTING SAID PLATTED BOUNDARY RUN N47°44'56"E 170.00 FEET; THENCE N00°04'19"W 310.00 FEET TO THE NORTH LINE OF AFORESAID NORTH 1/2 OF SECTION 28 TO END OF DESCRIPTION LINE. LESS THAT PORTION LYING WITHIN THE NORTH 10 FEET OF THE NW1/4 OF THE SE1/4 OF SAID SECTION 28.

H. G. MORSE ISSUING OFFICER

PRESIDENT TITLE

WATER TARIFF

#### COMMUNITIES SERVED LISTING

Rate

County Development Schedule(s)
Name Name Available Sheet No.

Sumter

The Villages of Sumter

> H. G. MORSE ISSUING OFFICER

PRESIDENT TITLE

### NAME OF COMPANY: NORTH SUMTER UTILITY COMPANY, LLC WATER TARIFF

#### TECHNICAL TERMS AND ABBREVIATIONS

- 1.0 "BFC" "BFC" is the abbreviation for "Base Facility Charge" which is the minimum amount the utility may charge to the Company's customers and is separate from the amount billed for water consumption on the utility's bills to its customers.
- 2.0 "CERTIFICATE" A document issued by the Commission authorizing the Company to provide water service in a specific territory.
- 3.0 <u>"COMMISSION"</u> "Commission" refers to the Florida Public Service Commission.
- 4.0 "COMMUNITIES SERVED" The group of customers who receive water service from the Company and whose service location is within a specific area or locality that is uniquely separate from another.
- 5.0 "COMPANY" NORTH SUMTER UTILITY COMPANY, LLC
- 6.0 "CUSTOMER" Any person, firm or corporation who has entered into an agreement to receive water service from the Company and who is liable for the payment of that water service.
- 7.0 "CUSTOMER'S INSTALLATION" All pipes, shut-offs, valves, fixtures and appliances or apparatus of every kind and nature which are located on the customer's side of the "Point of Delivery" and used in connection with or forming a part of the installation necessary for rendering water service to the customer's premises regardless of whether such installation is owned by the customer or used by the consumer under lease or other agreement.
- 8.0 "MAIN" A pipe, conduit, or facility used for conveying water service through individual services or through other mains.
- 9.0 "POINT OF DELIVERY" For water systems, "Point of Delivery" shall mean the outlet connection of the meter for metered service or the point at which the company's piping, fittings and valves connect with the customer's piping, fittings and valves for non-metered service.
- 10.0 "RATE" Amount which the utility may charge for water service which is applied to the customer's actual consumption.
- 11.0 "RATE SCHEDULE" The rate(s) or charge(s) for a particular classification of service plus the several provisions necessary for billing, including all special terms and conditions under which service shall be furnished at such rate or charge.

(Continued to Sheet No. 5.1)

H. G. MORSE ISSUING OFFICER

WATER TARIFF

(Continued from Sheet No. 5.0)

- 12.0 "SERVICE" Service, as mentioned in this tariff and in agreement with customers, shall be construed to include, in addition to all water service required by the customer the readiness and ability on the part of the Company to furnish water service to the customer. Service shall conform to the standards set forth in Section 367.111 of the Florida Statutes.
- 13.0 "SERVICE LINES" The pipe between the Company's mains and the point of delivery and shall include all of the pipe, fittings and valves necessary to make the connection to the customer's premises excluding the meter.
- 14.0 <u>"TERRITORY"</u> The geographical area described by metes and bounds with township, range and section in a certificate, which may be within or without the boundaries of an incorporated municipality and, may include areas in more than one county.

H. G. MORSE ISSUING OFFICER

### NAME OF COMPANY: NORTH SUMTER UTILITY COMPANY, LLC WATER TARIFF

INDEX OF RULES AND REGULATIONS	Sheet Number:	Rule <u>Number:</u>
Access to Premises	9.0	13.0
Adjustment of Bills	10.0	23.0
Adjustment of Bills for Meter Error	10.0	24.0
All Water Through Meter	10.0	22.0
Application	7.0	3.0
Applications by Agents	7.0	4.0
Change of Customer's Installation	8.0	10.0
Continuity of Service	8.0	8.0
Customer Billing	9.0	15.0
Delinquent Bills	9.0	16.0
Extensions	7.0	6.0
Filing of Contracts	10.0	26.0
General Information	7.0	1.0
Inspection of Customer's Installation	8.0	11.0
Limitation of Use	7.0	7.0
Meters	10.0	21.0

(Continued to Sheet No. 6.1)

H. G. MORSE ISSUING OFFICER

PRESIDENT TITLE

#### WATER TARIFF

(Continued from Sheet No. 6.0)

	Sheet <u>Number:</u>	Rule <u>Number:</u>
Meter Accuracy Requirements	10.0	25.0
Payment of Water and Wastewater Service Bills Concurrently	9.0	17.0
Policy Dispute	7.0	2.0
Protection of Company's Property	8.0	12.0
Refusal or Discontinuance of Service	7.0	5.0
Right of Way or Easements	9.0	14.0
Termination of Service	9.0	18.0
Type and Maintenance	8.0	9.0
Unauthorized Connections - Water	10.0	20.0

H. G. MORSE ISSUING OFFICER

PRESIDENT TITLE

NAME OF COMPANY: NORTH SUMTER UTILITY COMPANY, LLC WATER TARIFF

#### RULES AND REGULATIONS

1.0 <u>GENERAL INFORMATION</u> - These Rules and Regulations are a part of the rate schedules and applications and contracts of the Company and, in the absence of specific written agreement to the contrary, apply without modifications or change to each and every customer to whom the Company renders water service.

The Company shall provide water service to all customers requiring such service within its certificated territory pursuant to Chapter 25-30, Florida Administrative Code and Chapter 367, Florida Statutes.

- 2.0 <u>POLICY DISPUTE</u> Any dispute between the Company and the customer or prospective customer regarding the meaning or application of any provision of this tariff shall upon written request by either party be resolved by the Florida Public Service Commission.
- 3.0 <u>APPLICATION</u> In accordance with Rule 25-30.310, Florida Administrative Code, a signed application is required prior to the initiation of service.
- 4.0 <u>APPLICATIONS BY AGENTS</u> Applications for water service requested by firms, partnerships, associations, corporations, and others shall be rendered only by duly authorized parties or agents.
- 5.0 <u>REFUSAL OR DISCONTINUANCE OF SERVICE</u> The Company may refuse or discontinue water service rendered under application made by any member or agent of a household, organization, or business in accordance with Rule 25-30.320, Florida Administrative Code.
- 6.0 <u>EXTENSIONS</u> Extensions will be made to the Company's facilities in compliance with Commission Rules and Orders and the Company's tariff.

<u>LIMITATION OF USE</u> - Water service purchased from the Company shall be used

by the customer only for the purposes specified in the application for water service and the customer shall not sell or otherwise dispose of such water service supplied by the company. In no case shall a customer, except with the written consent of the company, extend his lines across a street, alley, lane, court, property line, avenue, or other way in order to furnish water service to the adjacent property through one meter even though such adjacent property may be owned by him. In case of such unauthorized extension, sale, or disposition of service, the customer's water service will be subject to discontinuance until such unauthorized extension, remetering, sale or disposition of service is discontinued and full payment is made to the Company for water service rendered by the Company (calculated on proper classification and rate schedules) and until reimbursement in full is made in full to the Company for all extra expenses incurred for clerical work, testing, and inspections.

(Continued to Sheet No. 8.0)

7.0

H. G. MORSE ISSUING OFFICER (Continued from Sheet No. 7.0)

- 8.0 CONTINUITY OF SERVICE In accordance with Rule 25-30.250, Florida Administrative Code, the company will at all times use reasonable diligence to provide continuous water service and, having used reasonable diligence, shall not be liable to the customer for failure or interruption of continuous water service.

  If at any time the Company shall interrupt or discontinue its service, all customers affected by said interruption or discontinuance shall be given not less than 24 hours written notice.
- 9.0 TYPE AND MAINTENANCE In accordance with Rule 25-30.545, Florida Administrative Code, the customer's pipes, apparatus and equipment shall be selected, installed, used and maintained in accordance with standard practice and shall conform with the Rules and Regulations of the Company and shall comply with all Laws and Governmental Regulations applicable to same. The Company shall not be responsible for the maintenance and operation of the customer's pipes and facilities. The customer expressly agrees not to utilize any appliance or device which is not properly constructed, controlled and protected or which may adversely affect the water service; the Company reserves the right to discontinue or withhold water service to such apparatus or device.
- 10.0 CHANGE OF CUSTOMER'S INSTALLATION No changes or increases in the customer's installation, which will materially affect the proper operation of the pipes, mains, or stations of the Company, shall be made without written consent of the Company. The customer shall be liable for any change resulting from a violation of this Rule.
- 11.0 INSPECTION OF CUSTOMER'S INSTALLATION All customer's water service installations or changes shall be inspected upon completion by a competent authority to ensure that the customer's piping, equipment, and devices have been installed in accordance with accepted standard practice and local Laws and Governmental Regulations. Where Municipal or other Governmental inspection is required by local Rules and Ordinances, the Company cannot render water service until such inspection has been made and a formal notice of approval from the inspecting authority has been received by the Company.

  Not withstanding the above, the Company reserves the right to inspect the customer's installation prior to rendering water service, and from time to time thereafter, but assumes no responsibility whatsoever for any portion
- 12.0 <u>PROTECTION OF COMPANY'S PROPERTY</u> The customer shall exercise reasonable diligence to protect the Company's property. If the customer is found to have tampered with any utility property or refuses to correct any problems reported by the utility, service may be discontinued in accordance with Rule 25-30.320, Florida Administrative Code.

(Continued to Sheet No. 9.0)

thereof.

H. G. MORSE ISSUING OFFICER (Continued from Sheet No. 8.0)

In the event of any loss or damage to property of the Company caused by or arising out of carelessness, neglect, or misuse by the customer, the cost of making good such loss or repairing such damage shall be paid by the customer.

- 13.0 ACCESS TO PREMISES In accordance with Rule 25-30.320(2)(f), Florida Administrative Code, the company shall provide the duly authorized agents of the Company access at all reasonable hours to its property. If reasonable access is not provided, service may be discontinued pursuant to the above rule.
- 14.0 <u>RIGHT OF WAY OR EASEMENTS</u> The customer shall grant or cause to be granted to the Company, and without cost to the Company, all rights, easements, permits, and privileges which are necessary for the rendering of water service.
- 15.0 <u>CUSTOMER BILLING</u> Bills for water service will be rendered Monthly, Bimonthly, or Quarterly as stated in the rate schedule.

  In accordance with Rule 25-30.335, Florida Administrative Code, the utility may not consider a customer delinquent in paying his or her bill until the twenty-first day after the utility has mailed or presented the bill for payment.

A municipal or county franchise tax levied upon a water or wastewater public utility shall not be incorporated into the rate for water or wastewater service but shall be shown as a separate item on the utility's bills to its customers in such Municipality or County.

If a utility utilizes the base facility and usage charge rate structure and does not have a Commission authorized vacation rate, the utility shall bill the customer the base facility charge regardless of whether there is any usage.

- 16.0 <u>DELINQUENT BILLS</u> When it has been determined that a customer is delinquent in paying any bill, water service may be discontinued after the Company has mailed or presented a written notice to the customer in accordance with Rule 25-30.320, Florida Administrative Code.
- 17.0 PAYMENT OF WATER AND WASTEWATER SERVICE BILLS CONCURRENTLY In accordance with Rule 25-30.320(2)(g), Florida Administrative Code, when both water and wastewater service are provided by the Company, payment of any water service bill rendered by the Company to a customer shall not be accepted by the Company without the simultaneous or concurrent payment of any wastewater service bill rendered by the Company.
- 18.0 <u>TERMINATION OF SERVICE</u> When a customer wishes to terminate service on any premises where water service is supplied by the Company with water service, the Company may require reasonable notice to the Company in accordance with Rule 25-30.325, Florida Administrative Code.

(Continued to Sheet No. 10.0)

H. G. MORSE ISSUING OFFICER

PRESIDENT TITLE

WATER TARIFF

(Continued from Sheet No. 9.0)

- 20.0 <u>UNAUTHORIZED CONNECTIONS</u> <u>WATER</u> Any unauthorized connections to the customer's water service shall be subject to immediate discontinuance without notice, in accordance with Rule 25-30.320, Florida Administrative Code.
- 21.0 <u>METERS</u> All water meters shall be furnished by and remain the property of the Company and shall be accessible and subject to its control, in accordance with Rule 25-30.230, Florida Administrative Code.
- 22.0 <u>ALL WATER THROUGH METER</u> That portion of the customer's installation for water service shall be so arranged to ensure that all water service shall pass through the meter. No temporary pipes, nipples or spaces are permitted and under no circumstances are connections allowed which may permit water to by-pass the meter or metering equipment.
- 23.0 <u>ADJUSTMENT OF BILLS</u> When a customer has been undercharged as a result of incorrect application of the rate schedule, incorrect reading of the meter, incorrect connection of the meter, or other similar reasons, the amount may be billed to the customer as the case may be pursuant to Rule 25-30.350, Florida Administrative Code.
- 24.0 ADJUSTMENT OF BILLS FOR METER ERROR When meter tests are made by the Commission or by the Company, the accuracy of registration of the meter and its performance shall conform with Rule 25-30.262, Florida Administrative Code, and any adjustment of a bill due to a meter found to be in error as a result of any meter test performed whether for unauthorized use or for a meter found to be fast, slow, non-registering, or partially registering, shall conform with Rule 25-30.340, Florida Administrative Code.
- 25.0 <u>METER ACCURACY REQUIREMENTS</u> All meters used by the company should conform to the provisions of Rule 25-30.262, Florida Administrative Code.
- Guaranteed Revenue Contract, or Special Contract or Agreement is entered into by the Company for the sale of its product or services in a manner not specifically covered by its Rules and Regulations or approved Rate Schedules, a copy of such contracts or agreements shall be filed with the Commission prior to its execution in accordance with Rule 25-9.034 and Rule 25-30.550, Florida Administrative Code. If such contracts or agreements are approved by the Commission, a conformed copy shall be placed on file with the Commission within 30 days of execution.

H. G. MORSE ISSUING OFFICER

WATER TARIFF

#### INDEX OF RATES AND CHARGES SCHEDULES

	Sheet Number
Customer Deposits	14.0
General Service, GS	12.0
Meter Test Deposit	15.0
Miscellaneous Service Charges	16.0
Residential Service, RS	13.0
Service Availability Fees and Charges	17.0

H. G. MORSE ISSUING OFFICER

PRESIDENT TITLE

WATER TARIFF

### GENERAL SERVICE

### RATE SCHEDULE GS

AVAILABILITY - Available throughout the area served by the Company.

APPLICABILITY - For water service to all customers for which no other schedule

applies.

<u>LIMITATIONS</u> - Subject to all of the Rules and Regulations of this tariff and

General Rules and Regulations of the Commission.

BILLING PERIOD - Monthly

RATE -

<u>Meter Size</u>	Base F	acility	Charge
5/8 x 3/4"  Full 3/4"  1"  2"  3"  4"	\$	7.18 10.77 17.95 57.44 114.88	- "
4" 6"		179.50	
		359.00	
8"		574.40	
10"		825.70	
GALLONAGE CHARGE - (Per 1,000 Gallons) First 8,500 gallons Over 8,500 gallons	\$ <del>1</del> \$2	1.64 3.29	

MINIMUM CHARGE - Equals Base Facility Charge above

TERMS OF PAYMENT

Bills are due and payable when rendered and become delinquent if not paid within twenty (20) days. After five (5) working days written notice is mailed to the customer separate and apart from any other bill, service may then be discontinued.

EFFECTIVE DATE -

TYPE OF FILING - Original Certificate

H. G. MORSE ISSUING OFFICER

WATER TARIFF

### RESIDENTIAL SERVICE

### RATE SCHEDULE RS

AVAILABILITY - Available throughout the area served by the Company.

APPLICABILITY - For water service for all purposes in private

residences and individually metered apartment units.

LIMITATIONS - Subject to all of the Rules and Regulations of this Tariff and

General Rules and Regulations of the Commission.

BILLING PERIOD - Monthly

RATE -

Meter Size	Base	Facility	Charge
5/8 x 3/4" Full 3/4" 1"	\$	7.18 10.77 17.95	
2" 3"		57.44	
- 4 "		114.88 179.50	
6" 8"		359.00 574.40	
10"		825.70	
GALLONAGE CHARGE - (Per 1,000 Gallons) First 8,500 gallons	\$	1.64	

MINIMUM CHARGE - Equals Base Facility Charge above

Over 8,500 gallons

TERMS OF PAYMENT

Bills are due and payable when rendered and become delinquent if not paid within twenty (20) days. After five (5) working days written notice is mailed to the customer separate and apart from any other bill, service may then be discontinued.

EFFECTIVE DATE -

TYPE OF FILING - Original Certificate

H. G. MORSE ISSUING OFFICER

WATER TARIFF

### PRIVATE FIRE PROTECTION CHARGES

AVAILABILITY - Available throughout the area served by the company.

APPLICABILITY - Applicable to all connections to the Utility's system for

private fire protection facilities.

<u>LIMITATIONS</u> - Subject to all the rules and regulations of this tariff and

general rules and regulations of the Commission.

<u>RATES</u> - (Monthly)

Meter Size	Base Facility Charge
2"	\$ 4.79
3 "	9.57
4"	14.96
6"	29.92
8 "	47.87
10"	68.81

TERMS OF PAYMENT

Bills are due and payable when rendered and become delinquent if not paid within twenty (20) days. After five (5) working days written notice is mailed to the customer separate and apart from any other bill, service may then be discontinued.

EFFECTIVE DATE -

TYPE OF FILING - Original Certificate

H. G. MORSE ISSUING OFFICER

WATER TARIFF

#### SCHEDULE OF CUSTOMER DEPOSITS

<u>ESTABLISHMENT OF CREDIT</u> - Before rendering water service, the Company may require an applicant for service to satisfactorily establish credit, but such establishment of credit shall not relieve the customer from complying with the Company's rules for prompt payment. Credit will be deemed so established if the customer complies with the requirements of Rule 25-30.311, Florida Administrative Code.

AMOUNT OF DEPOSIT - The amount of initial deposit shall be the following according to meter size:

	<u>Residential</u>	<u>General Service</u>
5/8" x 3/4"	\$ 27.00	\$ 27.00
1"	\$ 54.00	\$ 54.00
Over 1"	Two times average	estimated monthly bill

<u>ADDITIONAL DEPOSIT</u> - Under Rule 25-30.311(7), Florida Administrative Code, the Company may require a new deposit, where previously waived or returned, or an additional deposit in order to secure payment of current bills provided.

<u>INTEREST ON DEPOSIT</u> - The Company shall pay interest on customer deposits pursuant to Rule 25-30.311(4) and (4a). The Company will pay or credit accrued interest to the customers account during the month of <u>December</u> each year.

<u>REFUND OF DEPOSIT</u> - After a residential customer has established a satisfactory payment record and has had continuous service for a period of 23 months, the Company shall refund the customer's deposit provided the customer has met the requirements of Rule 25-30.311(5), Florida Administrative Code. The Company may hold the deposit of a non-residential customer after a continuous service period of 23 months and shall pay interest on the non-residential customer's deposit pursuant to Rule 25-30.311(4) and (5), Florida Administrative Code.

Nothing in this rule shall prohibit the Company from refunding a customer's deposit in less than 23 months.

EFFECTIVE DATE -

TYPE OF FILING - Original Certificate

ORIGINAL SHEET NO. 15.0

H. G. MORSE ISSUING OFFICER

WATER TARIFF

### METER TEST DEPOSITS

METER BENCH TEST REQUEST - If any customer requests a bench test of his or her water meter, in accordance with Rule 25-30.266, Florida Administrative Code, the Company may require a deposit to defray the cost of testing; such deposit shall not exceed the schedule of fees found in Rule 25-30.266, Florida Administrative Code.

METER SIZE	FEE
5/8" x 3/4" 1" and 1 1/2"	\$20.00 \$25.00
2"and above	Actual Cost

REFUND OF METER BENCH TEST DEPOSIT - The utility may refund the meter bench test deposit in accordance with Rule 25-30.266, Florida Administrative Code.

<u>METER FIELD TEST REQUEST</u> - A customer may request a field test in accordance with Rule 25-30.266, Florida Administrative Code.

H. G. MORSE ISSUING OFFICER

WATER TARIFF

### MISCELLANEOUS SERVICE CHARGES

The Company may charge the following miscellaneous service charges in accordance with the terms stated herein. If both water and wastewater services are provided, only a single charge is appropriate unless circumstances beyond the control of the Company requires multiple actions.

<u>INITIAL CONNECTION</u> - This charge would be levied for service initiation at a location where service did not exist previously.

 $\underline{\text{NORMAL RECONNECTION}}$  - This charge would be levied for transfer of service to a new customer account at a previously served location or reconnection of service subsequent to a customer requested disconnection.

<u>VIOLATION RECONNECTION</u> - This charge would be levied prior to reconnection of an existing customer after disconnection of service for cause according to Rule 25-30.320(2), Florida Administrative Code, including a delinquency in bill payment.

PREMISES VISIT CHARGE (IN LIEU OF DISCONNECTION) - This charge would be levied when a service representative visits a premises for the purpose of discontinuing service for nonpayment of a due and collectible bill and does not discontinue service because the customer pays the service representative or otherwise makes satisfactory arrangements to pay the bill.

## Schedule of Miscellaneous Service Charges

Initial Connection Fee	\$ 15.00
Normal Reconnection Fee	\$ 15.00
Violation Reconnection Fee	\$ 15.00
Premises Visit Fee (in lieu of disconnection)	\$ 10.00

EFFECTIVE DATE -

TYPE OF FILING - Original Certificate

H. G. MORSE ISSUING OFFICER

WATER TARIFF

SERVICE AVAILABILITY SO	CHEDULE OF FEES AND CHARGES	
DESCRIPTION	AMOUNT	REFER TO SHEET NO.
Meter Installation Fee		
5/8" x $3/4$ " metered service Larger than $5/8$ " x $3/4$ "		24.0 24.0
Guaranteed Revenue Charge With Prepayment of Service Avai Residential-per ERC/month ( All others-per gallon/month .	) GPD . \$ Min. monthly rate	N/A
Without Prepayment of Service A Residential-per ERC/month (	) GPD . \$ N/A	
Inspection Fee	Actual Cost [1]	
Main Extension Charge Residential-per ERC/month (12 All others-per gallon/day dem		24.0 24.0
Plan Review Charge	Actual Cost [1]	
Application Charge	N/A	N/A
Recording Charge	N/A	N/A
Legal Review Charge	N/A	N/A
Plant Capacity Charge Residential-per ERC () GPD All others-per gallon	O N/A N/A	N/A N/A
System Capacity Charge Residential-per ERC		N/A N/A
[1] Actual Cost is equal to the customer, plus appropriate over	ne total cost incurred for serv	

## EFFECTIVE DATE -

TYPE OF FILING - Original Certificate

H. G. MORSE ISSUING OFFICER

### ORIGINAL SHEET NO. 18.0

# NAME OF COMPANY: NORTH SUMTER UTILITY COMPANY, LLC WATER TARIFF

## INDEX OF STANDARD FORMS

	Sheet No.
APPLICATION FOR METER INSTALLATION	21.0
APPLICATION FOR WATER SERVICE	20.0
COPY OF CUSTOMER'S BILL	22.0
CUSTOMER'S GUARANTEE DEPOSIT RECEIPT	19.0

H. G. MORSE ISSUING OFFICER

WATER TARIFF

CUSTOMER'S GUARANTEE DEPOSIT RECEIPT

H. G. MORSE ISSUING OFFICER

WATER TARIFF

## APPLICATION FOR WATER SERVICE

H. G. MORSE ISSUING OFFICER

WATER TARIFF

## APPLICATION FOR METER INSTALLATION

"Held for Future Use"

H. G. MORSE ISSUING OFFICER

WATER TARIFF

COPY OF CUSTOMER'S BILL

H. G. MORSE ISSUING OFFICER

WATER TARIFF

## INDEX OF SERVICE AVAILABILITY

	Sheet Number	
Schedule of Fees and Charges	Go to Sheet No. 17.0	
Service Availability Policy	24.0	

H. G. MORSE ISSUING OFFICER

WATER TARIFF

### SERVICE AVAILABILITY POLICY

The Utility will construct all on-site, off-site and treatment facilities and will access main extension, meter installation and AFUDC charges as provided for elsewhere in this tariff.

H. G. MORSE ISSUING OFFICER

## WASTEWATER TARIFF

NORTH SUMTER UTILITY COMPANY, LLC
NAME OF COMPANY

FILED WITH

FLORIDA PUBLIC SERVICE COMMISSION

### WASTEWATER TARIFF

## NORTH SUMTER UTILITY COMPANY, LLC NAME OF COMPANY

1100 Main Street

The Villages, Florida 32159 (ADDRESS OF COMPANY)

352-753-2270 (Business & Emergency Telephone Numbers)

FILED WITH

FLORIDA PUBLIC SERVICE COMMISSION

H. G. MORSE ISSUING OFFICER

## WASTEWATER TARIFF

## Table of Contents

Sheet Number
Communities Served Listing
Description of Territory Served
Index of
Rates and Charges Schedules11.0
Rules and Regulations6.0 - 6.1
Service Availability Policy21.0
Standard Forms17.0
Technical Terms and Abbreviations
Territory Served

H. G. MORSE ISSUING OFFICER

WASTEWATER TARIFF

## TERRITORY SERVED

CERTIFICATE NUMBER -

COUNTY - SUMTER

COMMISSION ORDER(s) APPROVING TERRITORY SERVED -

Order Number Date Issued Docket Number Filing Type

PSC-01-xxxx-FOF-WS Original Certificate

(Continued to Sheet No. 3.1)

H. G. MORSE ISSUING OFFICER

WASTEWATER TARIFF

(Continued from Sheet No. 3.0)

### DESCRIPTION OF TERRITORY SERVED

A PARCEL OF LAND LYING WITHIN SECTIONS 13, 14, 15, 16, 17, 22, 23, 24, 26, 27, 28, 33, 34 AND 35, TOWNSHIP 18 SOUTH, RANGE 23 EAST, AND WITHIN SECTIONS 2, 3 AND 4, TOWNSHIP 19 SOUTH, RANGE 23 EAST, SUMTER COUNTY, FLORIDA, DESCRIBED AS FOLLOWS:

BEGIN AT THE INTERSECTION OF THE NORTH RIGHT-OF-WAY LINE OF COUNTY ROAD 466-A WITH THE WEST LINE OF THE EAST 3/4 OF SECTION 3, TOWNSHIP 19 SOUTH, RANGE 23 EAST, SUMTER COUNTY, FLORIDA; THENCE RUN EASTERLY ALONG THE NORTH RIGHT-OF-WAY LINE OF COUNTY ROAD 466-A TO THE WEST LINE OF THE SE1/4 OF THE NE1/4 OF SECTION 3; THENCE RUN NORTHERLY TO THE NORTHWEST CORNER OF SAID SE1/4 OF NE1/4: THENCE RUN EASTERLY TO THE NORTHEAST CORNER OF SAID SE1/4 OF NE1/4: THENCE ALONG THE EAST LINE OF SAID SE1/4 OF NE1/4 RUN SOUTHERLY TO THE NORTH RIGHT-OF-WAY LINE OF COUNTY ROAD 466-A; THENCE ALONG SAID RIGHT-OF-WAY LINE RUN EASTERLY TO THE WEST LINE OF THE EAST 70 YARDS OF THE SW1/4 OF THE NW1/4 OF SECTION 2; THENCE RUN NORTHERLY TO THE NORTHWEST CORNER OF THE SOUTH 140 YARDS OF THE SW1/4 OF THE NW1/4 OF SECTION 2; THENCE ALONG THE NORTH LINE OF SAID SOUTH 140 YARDS OF SW 1/4 OF NW 1/4 RUN EASTERLY TO THE EAST LINE OF SAID SW 1/4 OF THE NW 1/4; THENCE ALONG SAID EAST LINE RUN SOUTHERLY TO THE NORTH RIGHT-OF-WAY LINE OF COUNTY ROAD 466-A; THENCE ALONG SAID RIGHT-OF-WAY LINE RUN EASTERLY TO THE EAST LINE OF THE NW 1/4 OF SECTION 2: THENCE RUN NORTHERLY TO THE SOUTHEAST CORNER OF THE W1/2 OF SECTION 35; THENCE CONTINUE NORTHERLY TO THE SOUTHEAST CORNER OF THE W1/2 OF SECTION 26; THENCE CONTINUE NORTHERLY TO THE SOUTHWEST CORNER OF THE SE1/4 OF SECTION 23; THENCE RUN EASTERLY TO THE SOUTHWEST CORNER OF SECTION 24; THENCE CONTINUE EASTERLY TO THE SOUTHEAST CORNER OF THE W/12 OF THE SW1/4 OF SECTION 24; THENCE ALONG THE EAST LINE OF SAID W1/2 OF SW1/4 RUN NORTHERLY TO NORTH LINE OF OLD DIRT ROAD; THENCE ALONG SAID NORTH LINE RUN NORTHEASTERLY TO THE EAST LINE OF THE W1/2 OF SE1/4 OF SW1/4 OF SECTION 24; THENCE RUN NORTHERLY TO THE SOUTHWEST CORNER OF THE E1/2 OF THE NE1/4 OF THE SW1/4 OF SECTION 24; THENCE RUN EASTERLY TO THE SOUTHEAST CORNER OF SAID E1/2 OF NE1/4 OF SW1/4; THENCE RUN NORTHERLY TO THE SOUTHWEST CORNER OF THE SW1/4 OF THE NW1/4 OF THE NE1/4 OF SECTION 24; THENCE RUN EASTERLY TO THE SOUTHEAST CORNER OF THE E1/2 OF THE NW I/4 OF THE NE I/4 OF SECTION 24; THENCE RUN NORTHERLY TO THE NORTHEAST CORNER OF SAID E1/2 OF NW1/4 OF NE1/4 OF SECTION 24; THENCE RUN EASTERLY ALONG THE SOUTH LINE OF THE SE 1/4 OF SECTION 13 TO THE SOUTHWESTERLY RIGHT-OF-WAY LINE OF COUNTY ROAD 466; THENCE ALONG SAID RIGHT-OF-WAY LINE RUN NORTHWESTERLY AND WESTERLY TO THE EAST LINE OF SECTION 14: THENCE CONTINUING ALONG SAID RIGHT-OF-WAY LINE RUN WESTERLY TO THE WEST LINE OF SECTION 14; THENCE CONTINUING ALONG SAID RIGHT-OF-WAY LINE RUN WESTERLY, NORTHWESTERLY AND WESTERLY TO THE WEST LINE OF SECTION 15; THENCE CONTINUING ALONG THE SOUTH RIGHT-OF-WAY LINE OF COUNTY ROAD 466 RUN WESTERLY TO THE WEST LINE OF THE E1/2 OF THE SW1/4 OF THE NE1/4 OF SECTION 16; THENCE ALONG SAID WEST LINE RUN SOUTHERLY TO THE NORTH LINE OF THE NW1/4 OF THE SW1/4 OF SECTION 16; THENCE RUN WESTERLY TO THE EAST 1/4 SECTION CORNER OF SECTION 17; THENCE NORTH ALONG SECTION LINE 218.50 FEET; THENCE WEST PARALLEL WITH EAST-WEST MID-SECTION LINE TO THE EAST LINE OF THE WEST 660. FEET OF THE NE1/4 OF SECTION 17; THENCE SOUTH 218.50 FEET; THENCE WEST ALONG

(Continued on Sheet No. 3.2)

H. G. MORSE ISSUING OFFICER

WASTEWATER TARIFF

(Continued from Sheet No. 3.1)

#### DESCRIPTION OF TERRITORY SERVED CONTINUED

SECTION LINE 660. FEET TO THE NORTHWEST CORNER OF THE SE1/4 OF SECTION 17; THENCE SOUTH TO THE SOUTHWEST CORNER OF THE SE1/4 OF SECTION 17; THENCE RUN EASTERLY TO THE SOUTHWEST CORNER OF SECTION 16; THENCE CONTINUE EASTERLY TO THE NORTHWEST CORNER OF SECTION 22; THENCE ALONG THE WEST LINE OF SECTION 22 RUN SOUTHERLY TO THE WATERS ON THE NORTHERLY EDGE OF LAKE MIONA; THENCE RUN SOUTHWESTERLY TO THE INTERSECTION OF THE WEST LINE OF GOVERNMENT LOT 1 OF SECTION 28 WITH THE WATERS ON THE SOUTHERLY EDGE OF LAKE MIONA; THENCE RUN SOUTHERLY TO THE SOUTHWEST CORNER OF GOVERNMENT LOT 1; THENCE RUN EASTERLY TO THE SOUTHEAST CORNER OF GOVERNMENT LOT 1; THENCE RUN SOUTHERLY TO THE NORTHEAST CORNER OF THE SOUTH 1/4 OF SECTION 28; THENCE ALONG THE NORTH LINE OF SAID SOUTH 1/4 RUN WESTERLY TO THE EAST RIGHT-OF-WAY LINE OF COUNTY ROAD 121; THENCE RUN SOUTHERLY ALONG SAID RIGHT-OF-WAY LINE TO THE SOUTH LINE OF SECTION 28; THENCE RUN EASTERLY TO THE NORTHEAST CORNER OF SECTION 33; THENCE RUN SOUTHERLY TO THE NORTHEAST CORNER OF THE E1/2 OF THE SE1/4 OF SECTION 33; THENCE RUN WESTERLY TO THE NORTHWEST CORNER OF SAID E1/2 OF SE1/4; THENCE RUN SOUTHERLY TO THE SOUTHWEST CORNER OF SAID E1/2 OF SE1/4; THENCE RUN EASTERLY TO THE NORTHWEST CORNER OF THE E1/2 OF THE NE1/4 OF THE NE1/4 OF SECTION 4: THENCE RUN SOUTHERLY TO THE SOUTHWEST CORNER OF SAID E1/2 OF NE1/4 OF NE1/4 OF SECTION 4: THENCE RUN EASTERLY TO THE SOUTHEAST CORNER OF THE NW1/4 OF THE NW1/4 OF SECTION 3: THENCE ALONG THE WEST LINE OF THE E3/4 OF SECTION 3 RUN SOUTHERLY TO THE POINT OF BEGINNING.

#### TOGETHER WITH THE FOLLOWING-DESCRIBED PARCEL:

THAT PORTION OF THE NORTH 1/2 OF THE SOUTH 1/2 OF SECTION 28, TOWNSHIP 18 SOUTH, RANGE 23 EAST, SUMTER COUNTY, FLORIDA, LYING EASTERLY OF AND ADJOINING THE FOLLOWING-DESCRIBED LINE:

COMMENCE AT THE SOUTHEAST CORNER OF LOT 88, THE FAIRWAYS AT ROLLING HILLS, FIRST ADDITION, AS RECORDED IN PLAT BOOK 4, PAGES 126 AND 126-A, PUBLIC RECORDS OF SUMTER COUNTY, FLORIDA; THENCE ALONG THE SOUTH LINE OF AFORESAID NORTH 1/2 OF SOUTH 1/2 RUN N89°57'01"E 70.00 FEET TO THE POINT OF BEGINNING; THENCE N46°03'58"E 185.55 FEET; THENCE N07°00'05"E 90.00 FEET TO THE SOUTHEASTERLY CORNER OF LOT 87 OF AFORESAID PLAT OF THE FAIRWAYS AT ROLLING HILLS, FIRST ADDITION; THENCE ALONG SAID PLATTED BOUNDARY WITH THE FOLLOWING COURSES: N07°00'05"E 122.81 FEET; THENCE N09°52'33"E 212.94 FEET; THENCE N12°06'54"E 94.30 FEET; THENCE N19°58'25"E 95.90 FEET; THENCE N22°49'24"E 100.04 FEET; THENCE N36°40'10"E 92.46 FEET TO THE MOST EASTERLY CORNER OF LOT 81 OF THE FAIRWAYS AT ROLLING HILLS, FIRST ADDITION; THENCE DEPARTING SAID PLATTED BOUNDARY RUN N47°44'56"E 170.00 FEET; THENCE N00°04'19"W 310.00 FEET TO THE NORTH LINE OF AFORESAID NORTH 1/2 OF SECTION 28 TO END OF DESCRIPTION LINE. LESS THAT PORTION LYING WITHIN THE NORTH 10 FEET OF THE NW1/4 OF THE SE1/4 OF SAID SECTION 28.

H. G. MORSE ISSUING OFFICER

WASTEWATER TARIFF

## COMMUNITIES SERVED LISTING

County Name	Rate Development <u>Name</u>	Schedule(s) <u>Available</u>	Sheet No.
Sumter	The Villages of Sumter		

H. G. MORSE ISSUING OFFICER

## NAME OF COMPANY: NORTH SUMTER UTILITY COMPANY, LLC WASTEWATER TARIFF

### TECHNICAL TERMS AND ABBREVIATIONS

- 1.0 "BFC" "BFC" is the abbreviation for "Base Facility Charge" which is the minimum amount the Company may charge to the Company's customers and is separate from the amount billed for wastewater consumption on the utility's bills to its customers.
- 2.0 <u>"CERTIFICATE"</u> A document issued by the Commission authorizing the Company to provide service in a specific territory.
- 3.0 "COMMISSION" "Commission" refers to the Florida Public Service Commission.
- 4.0 <u>"COMMUNITIES SERVED"</u> The group of customers who receive wastewater service from the Company and whose service location is within a specific area or locality that is uniquely separate from another.
- 5.0 "COMPANY" NORTH SUMTER UTILITY COMPANY, LLC
- 6.0 "CUSTOMER" Any person, firm, or corporation who has entered into an agreement to receive wastewater service from the Company and who is liable for the payment of that wastewater service.
- 7.0 "CUSTOMER'S INSTALLATION" All pipes, shut-offs, valves, fixtures and appliances or apparatus of every kind and nature which are located on the customer's side of the "Point of Collection" and used in connection with or forming a part of the installation necessary for disposing of sewage collected from the customer's premises regardless of whether such installation is owned by the customer or used by the customer under lease or other agreement.
- 8.0 "MAIN" A pipe, conduit, or facility used for conveying wastewater service through individual services or through other mains.
- 9.0 "POINT OF COLLECTION" For wastewater systems, "point of collection" shall mean the point at which the Company's piping, fittings and valves connect with the customer's piping, fittings and valves.
- 10.0 "RATE" Amount which the utility may charge for wastewater service which is applied to the customer's water consumption.
- 11.0 <u>"RATE SCHEDULE"</u> The rate(s) or charge(s) for a particular classification of service plus the several provisions necessary for billing, including all special terms and conditions under which service shall be furnished at such rate or charge.

(Continued to Sheet No. 5.1)

H. G. MORSE ISSUING OFFICER

WASTEWATER TARIFF '

(Continued from Sheet No. 5.0)

- 12.0 "SERVICE" Service, as mentioned in this tariff and in agreement with customers, shall be construed to include, in addition to all wastewater service required by the customer the readiness and ability on the part of the Company to furnish wastewater service to the customer. Service shall conform to the standards set forth in Section 367.111 of the Florida Statutes.
- 13.0 "SERVICE LINES" The pipe between the Company's mains and the point of collection and shall include all of the pipe, fittings and valves necessary to make the connection to the customer's premises, excluding the meter.
- 14.0 "TERRITORY" The geographical area described by metes and bounds with township, range and section in a certificate, which may be within or without the boundaries of an incorporated municipality and, may include areas in more than one county.

H. G. MORSE ISSUING OFFICER

WASTEWATER TARIFF

<u>index of rules and regu<b>lations</b></u>	Sheet Number:	Rule <u>Number:</u>
Access to Premises	9.0	13.0
Adjustment of Bills	10.0	20.0
Application	7.0	3.0
Applications by Agents	7.0	4.0
Change of Customer's Installation	8.0	10.0
Continuity of Service	8.0	8.0
Customer Billing	9.0	15.0
Delinquent Bills	9.0	16.0
Evidence of Consumption	10.0	22.0
Extensions	7.0	6.0
Filing of Contracts	10.0	21.0
General Information	7.0	1.0
Inspection of Customer's Installation	8.0	11.0
Limitation of Use	7.0	7.0
Payment of Water and Wastewater Service Bills Concurrently	9.0	17.0
Policy Dispute	7.0	2.0
Protection of Company's Property	9.0	12.0
Refusal or Discontinuance of Service	7.0	5.0

(Continued to Sheet No. 6.1)

H. G. MORSE ISSUING OFFICER

## ORIGINAL SHEET NO. 6.1

## NAME OF COMPANY: NORTH SUMTER UTILITY COMPANY, LLC

### WASTEWATER TARIFF

(Continued from Sheet No. 6.0)

	Sheet <u>Number:</u>	Rule <u>Number:</u>
Right of Way or Easements	9.0	14.0
Termination of Service	10.0	18.0
Type and Maintenance	8.0	9.0
Unauthorized Connections - Wastewater	10.0	19.0

H. G. MORSE ISSUING OFFICER

## RULES AND REGULATIONS

- 1.0 GENERAL INFORMATION These Rules and Regulations are a part of the rate schedules and applications and contracts of the Company and, in the absence of specific written agreement to the contrary, apply without modifications or change to each and every customer to whom the Company renders wastewater service.

  The Company shall provide wastewater service to all customers requiring such service within its certificated territory pursuant to Chapter 25-30, Florida Administrative Code, and Chapter 367, Florida Statutes.
- 2.0 <u>POLICY DISPUTE</u> Any dispute between the Company and the customer or prospective customer regarding the meaning or application of any provision of this tariff shall upon written request by either party be resolved by the Florida Public Service Commission.
- 3.0 <u>APPLICATION</u> In accordance with Rule 25-30.310, Florida Administrative Code, a signed application is required prior to the initiation of service.
- 4.0 <u>APPLICATIONS BY AGENTS</u> Applications for wastewater service requested by firms, partnerships, association, corporations, and others shall be rendered only by duly authorized parties or agents.
- 5.0 <u>REFUSAL OR DISCONTINUANCE OF SERVICE</u> The Company may refuse or discontinue wastewater service rendered under application made by any member or agent of a household, organization, or business in accordance with Rule 25-30.320, Florida Administrative Code.
- 6.0 <u>EXTENSIONS</u> Extensions will be made to the Company's facilities in compliance with Commission Rules and Orders and the Company's tariff.
- <u>LIMITATION OF USE</u> Wastewater service purchased from the Company shall 7.0 be used by the customer only for the purposes specified in the application for wastewater service. Wastewater service shall be rendered to the customer for the customer's own use and shall be collected directly into the Company's main wastewater lines. In no case shall a customer, except with the written consent of the company, extend his lines across a street, alley, lane, court, property line, avenue, or other way in order to furnish wastewater service to the adjacent property even though such adjacent property may be owned by him. In case of such unauthorized extension, sale, or disposition of service, the customer's wastewater service will be subject to discontinuance until such unauthorized extension, remetering, sale or disposition of service is discontinued and full payment is made to the Company for wastewater service rendered by the Company (calculated on proper classification and rate schedules) and until reimbursement in full is made in full to the Company for all extra expenses incurred for clerical work, testing, and inspections.

(Continued to Sheet No. 8.0)

H. G. MORSE ISSUING OFFICER

WASTEWATER TARIFF

(Continued from Sheet No. 7.0)

8.0 <u>CONTINUITY OF SERVICE</u> - In accordance with Rule 25-30.250, Florida Administrative Code, the company will at all times use reasonable diligence to provide continuous wastewater service and, having used reasonable diligence, shall not be liable to the customer for failure or interruption of continuous wastewater service.

If at any time the Company shall interrupt or discontinue its service, all customers affected by said interruption or discontinuance shall be given not less than 24 hours written notice.

- 9.0 TYPE AND MAINTENANCE In accordance with Rule 25-30.545, Florida Administrative Code, the customer's pipes, apparatus and equipment shall be selected, installed, used and maintained in accordance with standard practice and shall conform with the Rules and Regulations of the Company and shall comply with all Laws and Governmental Regulations applicable to same. The Company shall not be responsible for the maintenance and operation of the customer's pipes and facilities. The customer expressly agrees not to utilize any appliance or device which is not properly constructed, controlled and protected or which may adversely affect the wastewater service; the Company reserves the right to discontinue or withhold wastewater service to such apparatus or device.
- 10.0 <u>CHANGE OF CUSTOMER'S INSTALLATION</u> No changes or increases in the customer's installation, which will materially affect the proper operation of the pipes, mains, or stations of the Company, shall be made without written consent of the Company. The customer shall be liable for any change resulting from a violation of this Rule.
- 11.0 INSPECTION OF CUSTOMER'S INSTALLATION All customer's wastewater service installations or changes shall be inspected upon completion by a competent authority to ensure that the customer's piping, equipment, and devices have been installed in accordance with accepted standard practice and local Laws and Governmental Regulations. Where Municipal or other Governmental inspection is required by local Rules and Ordinances, the Company cannot render wastewater service until such inspection has been made and a formal notice of approval from the inspecting authority has been received by the Company.

Not withstanding the above, the Company reserves the right to inspect the customer's installation prior to rendering wastewater service, and from time to time thereafter, but assumes no responsibility whatsoever for any portion thereof.

(Continued to Sheet No. 9.0)

H. G. MORSE ISSUING OFFICER

NAME OF COMPANY: NORTH SUMTER UTILITY COMPANY, LLC WASTEWATER TARIFF

(Continued from Sheet No. 8.0)

- 12.0 PROTECTION OF COMPANY'S PROPERTY The customer shall exercise reasonable diligence to protect the Company's property. If the customer is found to have tampered with any utility property or refuses to correct any problems reported by the utility, service may be discontinued in accordance with Rule 25-30.320, Florida Administrative Code. In the event of any loss or damage to property of the Company caused by or arising out of carelessness, neglect, or misuse by the customer, the cost of making good such loss or repairing such damage shall be paid by the customer.
- 13.0 <u>ACCESS TO PREMISES</u> In accordance with Rule 25-30.320(2)(f), Florida Administrative Code, the company shall provide the duly authorized agents of the Company access at all reasonable hours to its property. If reasonable access is not provided, service may be discontinued pursuant to the above rule.
- 14.0 <u>RIGHT OF WAY OR EASEMENTS</u> The customer shall grant or cause to be granted to the Company, and without cost to the Company, all rights, easements, permits, and privileges which are necessary for the rendering of wastewater service.
- 15.0 CUSTOMER BILLING Bills for wastewater service will be rendered Monthly, Bimonthly, or Quarterly as stated in the rate schedule.

  In accordance with Rule 25-30.335, Florida Administrative Code, the utility may not consider a customer delinquent in paying his or her bill until the twenty-first day after the utility has mailed or presented the bill for payment.

  A municipal or county franchise tax levied upon a water or wastewater public utility shall not be incorporated into the rate for water or wastewater service but shall be shown as a separate item on the utility's bills to its customers in such Municipality or County.

  If a utility utilizes the base facility and usage charge rate structure and does not have a Commission authorized vacation rate, the utility shall
- 16.0 <u>DELINQUENT BILLS</u> When it has been determined that a customer is delinquent in paying any bill, wastewater service may be discontinued after the Company has mailed or presented a written notice to the customer in accordance with Rule 25-30.320, Florida Administrative Code.

bill the customer the base facility charge regardless of whether there is

17.0 PAYMENT OF WATER AND WASTEWATER SERVICE BILLS CONCURRENTLY - In accordance with Rule 25-30.320(2)(g), Florida Administrative Code, when both water and wastewater service are provided by the Company, payment of any wastewater service bill rendered by the Company to a customer shall not be accepted by the Company without the simultaneous or concurrent payment of any water service bill rendered by the Company.

(Continued to Sheet No. 10.0)

any usage.

H. G. MORSE ISSUING OFFICER

## NAME OF COMPANY: NORTH SUMTER UTILITY COMPANY, LLC WASTEWATER TARIFF

(Continued from Sheet No. 9.0)

- 18.0 <u>TERMINATION OF SERVICE</u> When a customer wishes to terminate service on any premises where wastewater service is supplied by the Company with wastewater service, the Company may require reasonable notice to the Company in accordance with Rule 25-30.325, Florida Administrative Code.
- 19.0 <u>UNAUTHORIZED CONNECTIONS</u> <u>WASTEWATER</u> Any unauthorized connections to the customer's wastewater service shall be subject to immediate discontinuance without notice, in accordance with Rule 25-30.320, Florida Administrative Code.
- 20.0 <u>ADJUSTMENT OF BILLS</u> When a customer has been undercharged as a result of incorrect application of the rate schedule, incorrect reading of the meter, incorrect connection of the meter, or other similar reasons, the amount may be billed to the customer as the case may be pursuant to Rules 25-30.340 and 25-30.350, Florida Administrative Code.
- 21.0 <u>FILING OF CONTRACTS</u> Whenever a Developer Agreement or Contract, Guaranteed Revenue Contract, or Special Contract or Agreement is entered into by the Company for the sale of its product or services in a manner not specifically covered by its Rules and Regulations or approved Rate Schedules, a copy of such contracts or agreements shall be filed with the Commission prior to its execution in accordance with Rule 25-9.034 and Rule 25-30.550, Florida Administrative Code. If such contracts or agreements are approved by the Commission, a conformed copy shall be placed on file with the Commission within 30 days of execution.
- 22.0 <u>EVIDENCE OF CONSUMPTION</u> The initiation or continuation or resumption of water service to the customer's premises shall constitute the initiation or continuation or resumption of wastewater service to the customer's premises regardless of occupancy.

H. G. MORSE ISSUING OFFICER

## WASTEWATER TARIFF

## INDEX OF RATES AND CHARGES SCHEDULES

	Sheet Number
Customer Deposits	14.0
General Service, GS	12.0
Miscellaneous Service Charges	15.0
Residential Service, RS	13.0
Service Availability Fees and Charges	16.0

H. G. MORSE ISSUING OFFICER

WASTEWATER TARIFF

### GENERAL SERVICE

### RATE SCHEDULE GS

AVAILABILITY - Available throughout the area served by the Company.

<u>APPLICABILITY</u> - For wastewater service to all customers for which no

other schedule applies.

<u>LIMITATIONS</u> - Subject to all of the Rules and Regulations of this

Tariff and General Rules and Regulations of the

Commission.

BILLING PERIOD - Monthly

RATE

<u>Meter Size</u>	<u>Base</u>	<u>Facility</u>	Charge
5/8 x 3/4"	\$	12.73	
Full 3/4"		19.10	
1"		31.83	
2 "		101.84	
3 "		203.68	
4 "		319.25	
6"		636.50	
8"		1,018.40	
10"		1,463.95	

GALLONAGE CHARGE - \$ 4.71 (Per 1,000 Gallons)

MINIMUM CHARGE - Equals Base Facility Charge above

TERMS OF PAYMENT - Bills are due and payable when rendered and become delinquent if not paid within twenty (20) days. After

five (5) working days written notice is mailed to the customer separate and apart from any other bill,

service may then be discontinued.

EFFECTIVE DATE -

TYPE OF FILING - Original Application

H. G. MORSE ISSUING OFFICER

WASTEWATER TARIFF

### RESIDENTIAL SERVICE

### RATE SCHEDULE RS

AVAILABILITY - Available throughout the area served by the Company.

<u>APPLICABILITY</u> - For wastewater service for all purposes in private residences and individually metered apartment units.

<u>LIMITATIONS</u> - Subject to all of the Rules and Regulations of this

Tariff and General Rules and Regulations of the

Commission.

BILLING PERIOD - Monthly

RATE - Meter Size Rate\_\_\_

All Sizes \$12.73

GALLONAGE CHARGE - Per 1,000 Gallons \$ 4.01

(10,000 gallon maximum)

MINIMUM CHARGE - Equals Base Facility Charge above

TERMS OF PAYMENT - Bills are due and payable when rendered and become

delinquent if not paid within twenty (20) days. After five (5) working days written notice is mailed to the customer separate and apart from any other bill,

service may then be discontinued.

EFFECTIVE DATE -

TYPE OF FILING - Original Application

H. G. MORSE ISSUING OFFICER

WASTEWATER TARIFF

### IRRIGATION QUALITY WATER SERVICE

### RATE SCHEDULE

<u>AVAILABILITY</u> - Available to those areas within the certificated service territory of Service Company which are connected to the Utility's reuse system.

<u>APPLICABILITY</u> - To the extent of its capacity and wastewater flows, the Utility shall provide irrigation quality water using treated wastewater effluent.

<u>LIMITATIONS</u> - Subject to all the rules and regulations of this tariff and general rules and regulations of the Commission.

Base Facility Charge Gallonage Charge (Per 1,000 Gallons)

- 0 -

\$ 0.00

### BILLING CYCLE - Monthly

TERMS OF PAYMENT - Bills are due and payable when rendered and become delinquent if not paid within twenty (20) days. After five (5) working days written notice, separate and apart from any bill, service may then be discontinued.

EFFECTIVE DATE -

TYPE OF FILING - Original Application

H. G. MORSE ISSUING OFFICER

WASTEWATER TARIFF

### SCHEDULE OF CUSTOMER DEPOSITS

<u>ESTABLISHMENT OF CREDIT</u> - Before rendering wastewater service, the Company may require an applicant for service to satisfactorily establish credit, but such establishment of credit shall not relieve the customer from complying with the Company's rules for prompt payment. Credit will be deemed so established if the customer complies with the requirements of Rule 25-30.311, Florida Administrative Code.

AMOUNT OF DEPOSIT - The amount of the initial deposit shall be the following according to meter size:

Residential	General Service	
5/8" x 3/4"	\$ 56.00	\$ 56.00
1"	\$112.00	\$112.00
Over 1"	Two times ave	rage estimated monthly bill

<u>ADDITIONAL DEPOSIT</u> - Under Rule 25-30.311(7), Florida Administrative Code, the Company may require a new deposit, where previously waived or returned, or an additional deposit in order to secure payment of current bills provided.

<u>INTEREST ON DEPOSIT</u> - The Company shall pay interest on customer deposits pursuant to Rule 25-30.311(4) and (4a). The Company will pay or credit accrued interest to the customers account during the month of <u>December</u> each year.

<u>REFUND OF DEPOSIT</u> - After a residential customer has established a satisfactory payment record and has had continuous service for a period of 23 months, the Company shall refund the customer's deposit provided the customer has met the requirements of Rule 25-30.311(5), Florida Administrative Code. The Company may hold the deposit of a non-residential customer after a continuous service period of 23 months and shall pay interest on the non-residential customer's deposit pursuant to Rule 25-30.311(4) and (5), Florida Administrative Code.

Nothing in this rule shall prohibit the Company from refunding a customer's deposit in less than 23 months.

EFFECTIVE DATE -

TYPE OF FILING - Original Certificate

H. G. MORSE ISSUING OFFICER

NAME OF COMPANY: NORTH SUMTER UTILITY COMPANY, LLC WASTEWATER TARIFF

#### MISCELLANEOUS SERVICE CHARGE

The Company may charge the following miscellaneous service charges in accordance with the terms stated herein. If both water and wastewater services are provided, only a single charge is appropriate unless circumstances beyond the control of the Company requires multiple actions.

<u>INITIAL CONNECTION</u> - This charge would be levied for service initiation at a location where service did not exist previously.

NORMAL RECONNECTION - This charge would be levied for a transfer of service to a new customer account at a previously served location or reconnection of service subsequent to a customer requested disconnection.

 $\underline{\text{VIOLATION RECONNECTION}}$  - This charge would be levied prior to reconnection of an existing customer after disconnection of service for cause according to Rule 25-30.320(2), Florida Administrative Code, including a delinquency in bill payment.

<u>PREMISES VISIT CHARGE (IN LIEU OF DISCONNECTION)</u> - This charge would be levied when a service representative visits a premises for the purpose of discontinuing service for nonpayment of a due and collectible bill and does not discontinue service because the customer pays the service representative or otherwise makes satisfactory arrangements to pay the bill.

### Schedule of Miscellaneous Service Charges

Initial Connection Fee \$ 15.00

Normal Reconnection Fee \$ 15.00

Violation Reconnection Fee Actual Cost[1]

Premises Visit Fee \$ 10.00
(in lieu of disconnection)

[1] Actual Cost is equal to the total cost incurred for services.

EFFECTIVE DATE -

TYPE OF FILING - Original Certificate

H. G. MORSE ISSUING OFFICER

## NAME OF COMPANY: NORTH SUMTER UTILITY COMPANY, LLC WASTEWATER TARIFF

TYPE OF FILING - Original Certificate

## SERVICE AVAILABILITY SCHEDULE OF FEES AND CHARGES

DESCRIPTION	AMOUNT	REFER TO SHEET NO.
Customer Connection (Tap-in Charge)		
5/8 x 3/4" metered service	. \$ . \$	N/A N/A N/A N/A
Guaranteed Revenue Charge		N/A
Inspection Fee	. \$1,461.00	22.0 22.0
Plan Review Charge	. Actual Cost [1]	
Application Charge	. N/A	N/A
Recording Charge	. N/A	N/A
Legal Review Charge	. N/A	N/A
Plant Capacity Charge Residential-per ERC (350 GPD) All others-per gallon		N/A N/A
System Capacity Charge Residential-per ERC	. N/A . N/A	N/A
[1] Actual Cost is equal to the tota customer.	l cost incurred for ser	vices rendered by a
EFFECTIVE DATE -		

H. G. MORSE ISSUING OFFICER

# NAME OF COMPANY: NORTH SUMTER UTILITY COMPANY, LLC WASTEWATER TARIFF

## INDEX OF STANDARD FORMS

<u>.</u>	Sheet No.
APPLICATION FOR WASTEWATER SERVICE	19.0
COPY OF CUSTOMER'S BILL	20.0
CUSTOMER'S GUARANTEE DEPOSIT RECEIPT	18.0

H. G. MORSE ISSUING OFFICER

PRESIDENT TITLE

WASTEWATER TARIFF

CUSTOMER'S GUARANTEE DEPOSIT RECEIPT

H. G. MORSE ISSUING OFFICER

PRESIDENT TITLE

WASTEWATER TARIFF

## APPLICATION FOR WASTEWATER SERVICE

H. G. MORSE ISSUING OFFICER

PRESIDENT TITLE

WASTEWATER TARIFF

COPY OF CUSTOMER'S BILL

H. G. MORSE ISSUING OFFICER

PRESIDENT TITLE

WASTEWATER TARIFF

#### INDEX OF SERVICE AVAILABILITY

> H. G. MORSE ISSUING OFFICER

PRESIDENT TITLE NAME OF COMPANY: NORTH SUMTER UTILITY COMPANY, LLC WASTEWATER TARIFF

## SERVICE AVAILABILITY POLICY

The Utility will construct all on-site, off-site and treatment facilities and will access main extension and AFUDC charges as provided for elsewhere in this tariff.

H. G. MORSE ISSUING OFFICER

PRESIDENT TITLE

# NORTH SUMTER UTILITY COMPANY DESCRIPTION OF TERRITORY TO BE SERVED

A PARCEL OF LAND LYING WITHIN SECTIONS 13, 14, 15, 16, 17, 22, 23, 24, 26, 27, 28, 33, 34 AND 35, TOWNSHIP 18 SOUTH, RANGE 23 EAST, AND WITHIN SECTIONS 2, 3 AND 4, TOWNSHIP 19 SOUTH, RANGE 23 EAST, SUMTER COUNTY, FLORIDA, DESCRIBED AS FOLLOWS:

BEGIN AT THE INTERSECTION OF THE NORTH RIGHT-OF-WAY LINE OF COUNTY ROAD 466-A WITH THE WEST LINE OF THE EAST 3/4 OF SECTION 3, TOWNSHIP 19 SOUTH, RANGE 23 EAST, SUMTER COUNTY, FLORIDA; THENCE RUN EASTERLY ALONG THE NORTH RIGHT-OF-WAY LINE OF COUNTY ROAD 466-A TO THE WEST LINE OF THE SE1/4 OF THE NE1/4 OF SECTION 3; THENCE RUN NORTHERLY TO THE NORTHWEST CORNER OF SAID SE1/4 OF NE1/4; THENCE RUN EASTERLY TO THE NORTHEAST CORNER OF SAID SE1/4 OF NE1/4: THENCE ALONG THE EAST LINE OF SAID SE1/4 OF NE1/4 RUN SOUTHERLY TO THE NORTH RIGHT-OF-WAY LINE OF COUNTY ROAD 466-A; THENCE ALONG SAID RIGHT-OF-WAY LINE RUN EASTERLY TO THE WEST LINE OF THE EAST 70 YARDS OF THE SW1/4 OF THE NW1/4 OF SECTION 2; THENCE RUN NORTHERLY TO THE NORTHWEST CORNER OF THE SOUTH 140 YARDS OF THE SW1/4 OF THE NW1/4 OF SECTION 2; THENCE ALONG THE NORTH LINE OF SAID SOUTH 140 YARDS OF SW1/4 OF NW1/4 RUN EASTERLY TO THE EAST LINE OF SAID SW1/4 OF THE NW1/4; THENCE ALONG SAID EAST LINE RUN SOUTHERLY TO THE NORTH RIGHT-OF-WAY LINE OF COUNTY ROAD 466-A: THENCE ALONG SAID RIGHT-OF-WAY LINE RUN EASTERLY TO THE EAST LINE OF THE NW1/4 OF SECTION 2: THENCE RUN NORTHERLY TO THE SOUTHEAST CORNER OF THE W1/2 OF SECTION 35; THENCE CONTINUE NORTHERLY TO THE SOUTHEAST CORNER OF THE W1/2 OF SECTION 26; THENCE CONTINUE NORTHERLY TO THE SOUTHWEST CORNER OF THE SE1/4 OF SECTION 23; THENCE RUN EASTERLY TO THE SOUTHWEST CORNER OF SECTION 24; THENCE CONTINUE EASTERLY TO THE SOUTHEAST CORNER OF THE W/12 OF THE SW1/4 OF SECTION 24; THENCE ALONG THE EAST LINE OF SAID W1/2 OF SW1/4 RUN NORTHERLY TO NORTH LINE OF OLD DIRT ROAD; THENCE ALONG SAID NORTH LINE RUN NORTHEASTERLY TO THE EAST LINE OF THE W1/2 OF SE1/4 OF SW1/4 OF SECTION 24; THENCE RUN NORTHERLY TO THE SOUTHWEST CORNER OF THE E1/2 OF THE NE1/4 OF THE SW1/4 OF SECTION 24; THENCE RUN EASTERLY TO THE SOUTHEAST CORNER OF SAID E1/2 OF NE1/4 OF SW1/4: THENCE RUN NORTHERLY TO THE SOUTHWEST CORNER OF THE SW1/4 OF THE NW1/4 OF THE NE1/4 OF SECTION 24; THENCE RUN EASTERLY TO THE SOUTHEAST CORNER OF THE E1/2 OF THE NW1/4 OF THE NE1/4 OF SECTION 24: THENCE RUN NORTHERLY TO THE NORTHEAST



CORNER OF SAID E1/2 OF NW1/4 OF NE1/4 OF SECTION 24: THENCE RUN EASTERLY ALONG THE SOUTH LINE OF THE SE1/4 OF SECTION 13 TO THE SOUTHWESTERLY RIGHT-OF-WAY LINE OF COUNTY ROAD 466; THENCE ALONG SAID RIGHT-OF-WAY LINE RUN NORTHWESTERLY AND WESTERLY TO THE EAST LINE OF SECTION 14; THENCE CONTINUING ALONG SAID RIGHT-OF-WAY LINE RUN WESTERLY TO THE WEST LINE OF SECTION 14: THENCE CONTINUING ALONG SAID RIGHT-OF-WAY LINE RUN WESTERLY. NORTHWESTERLY AND WESTERLY TO THE WEST LINE OF SECTION 15: THENCE CONTINUING ALONG THE SOUTH RIGHT-OF-WAY LINE OF COUNTY ROAD 466 RUN WESTERLY TO THE WEST LINE OF THE E1/2 OF THE SW1/4 OF THE NE1/4 OF SECTION 16; THENCE ALONG SAID WEST LINE RUN SOUTHERLY TO THE NORTH LINE OF THE NW1/4 OF THE SW1/4 OF SECTION 16; THENCE RUN WESTERLY TO THE EAST 1/4 SECTION CORNER OF SECTION 17; THENCE NORTH ALONG SECTION LINE 218.50 FEET; THENCE WEST PARALLEL WITH EAST-WEST MID-SECTION LINE TO THE EAST LINE OF THE WEST 660. FEET OF THE NEI/4 OF SECTION 17; THENCE SOUTH 218.50 FEET; THENCE WEST ALONG SECTION LINE 660. FEET TO THE NORTHWEST CORNER OF THE SW1/4 OF SECTION 17; THENCE SOUTH TO THE SOUTHWEST CORNER OF THE SE1/4 OF SECTION 17; THENCE RUN EASTERLY TO THE SOUTHWEST CORNER OF SECTION 16: THENCE CONTINUE EASTERLY TO THE NORTHWEST CORNER OF SECTION 22; THENCE ALONG THE WEST LINE OF SECTION 22 RUN SOUTHERLY TO THE WATERS ON THE NORTHERLY EDGE OF LAKE MIONA: THENCE RUN SOUTHWESTERLY TO THE INTERSECTION OF THE WEST LINE OF GOVERNMENT LOT 1 OF SECTION 28 WITH THE WATERS ON THE SOUTHERLY EDGE OF LAKE MIONA: THENCE RUN SOUTHERLY TO THE SOUTHWEST CORNER OF GOVERNMENT LOT 1; THENCE RUN EASTERLY TO THE SOUTHEAST CORNER OF GOVERNMENT LOT 1; THENCE RUN SOUTHERLY TO THE NORTHEAST CORNER OF THE SOUTH 1/4 OF SECTION 28: THENCE ALONG THE NORTH LINE OF SAID SOUTH 1/4 RUN WESTERLY TO THE EAST RIGHT-OF-WAY LINE OF COUNTY ROAD 121; THENCE RUN SOUTHERLY ALONG SAID RIGHT-OF-WAY LINE TO THE SOUTH LINE OF SECTION 28: THENCE RUN EASTERLY TO THE NORTHEAST CORNER OF SECTION 33; THENCE RUN SOUTHERLY TO THE NORTHEAST CORNER OF THE E1/2 OF THE SE1/4 OF SECTION 33: THENCE RUN WESTERLY TO THE NORTHWEST CORNER OF SAID E1/2 OF SE1/4; THENCE RUN SOUTHERLY TO THE SOUTHWEST CORNER OF SAID E1/2 OF SE1/4; THENCE RUN EASTERLY TO THE NORTHWEST CORNER OF THE E1/2 OF THE NE1/4 OF THE NE1/4 OF SECTION 4; THENCE RUN SOUTHERLY TO THE SOUTHWEST CORNER OF SAID E1/2 OF NE1/4 OF NE1/4 OF SECTION 4; THENCE RUN EASTERLY TO THE SOUTHEAST CORNER OF THE NW1/4 OF THE NW1/4 OF SECTION 3; THENCE ALONG THE WEST LINE OF THE E3/4 OF SECTION 3 RUN SOUTHERLY TO THE POINT OF BEGINNING.

## TOGETHER WITH THE FOLLOWING-DESCRIBED PARCEL:

THAT PORTION OF THE NORTH 1/2 OF THE SOUTH 1/2 OF SECTION 28, TOWNSHIP 18 SOUTH, RANGE 23 EAST, SUMTER COUNTY, FLORIDA, LYING EASTERLY OF AND ADJOINING THE FOLLOWING-DESCRIBED LINE:

COMMENCE AT THE SOUTHEAST CORNER OF LOT 88, THE FAIRWAYS AT ROLLING HILLS, FIRST ADDITION, AS RECORDED IN PLAT BOOK 4, PAGES 126 AND 126-A, PUBLIC RECORDS OF SUMTER COUNTY, FLORIDA; THENCE ALONG THE SOUTH LINE OF AFORESAID NORTH 1/2 OF SOUTH 1/2 RUN N89º57'01"E 70.00 FEET TO THE POINT OF BEGINNING: THENCE N46903'58"E 185.55 FEET: THENCE N07º00'05"E 90.00 FEET TO THE SOUTHEASTERLY CORNER OF LOT 87 OF AFORESAID PLAT OF THE FAIRWAYS AT ROLLING HILLS, FIRST ADDITION; THENCE ALONG SAID PLATTED BOUNDARY WITH THE FOLLOWING COURSES: N07º00'05"E 122.81 FEET; THENCE N09º52'33"E 212.94 FEET; THENCE N12º06'54"E 94.30 FEET: THENCE N19°58'25"E 95.90 FEET: THENCE N22°49'24"E 100.04 FEET: THENCE N36º40'10"E 92.46 FEET TO THE MOST EASTERLY CORNER OF LOT 81 OF THE FAIRWAYS AT ROLLING HILLS, FIRST ADDITION; THENCE DEPARTING SAID PLATTED BOUNDARY RUN N47º44'56"E 170.00 FEET; THENCE N00º04'19"W 310.00 FEET TO THE NORTH LINE OF AFORESAID NORTH 1/2 OF SECTION 28 TO END OF DESCRIPTION LINE. LESS THAT PORTION LYING WITHIN THE NORTH 10 FEET OF THE NW1/4 OF THE SE1/4 OF SAID SECTION 28.

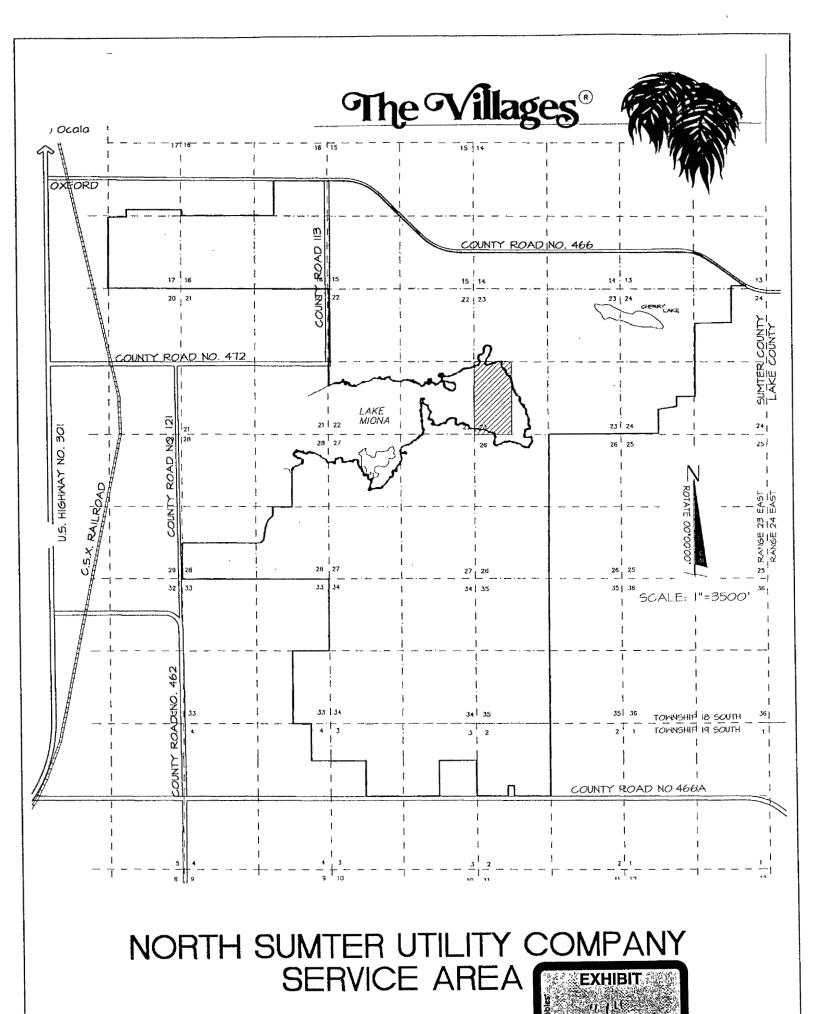


EXHIBIT 1

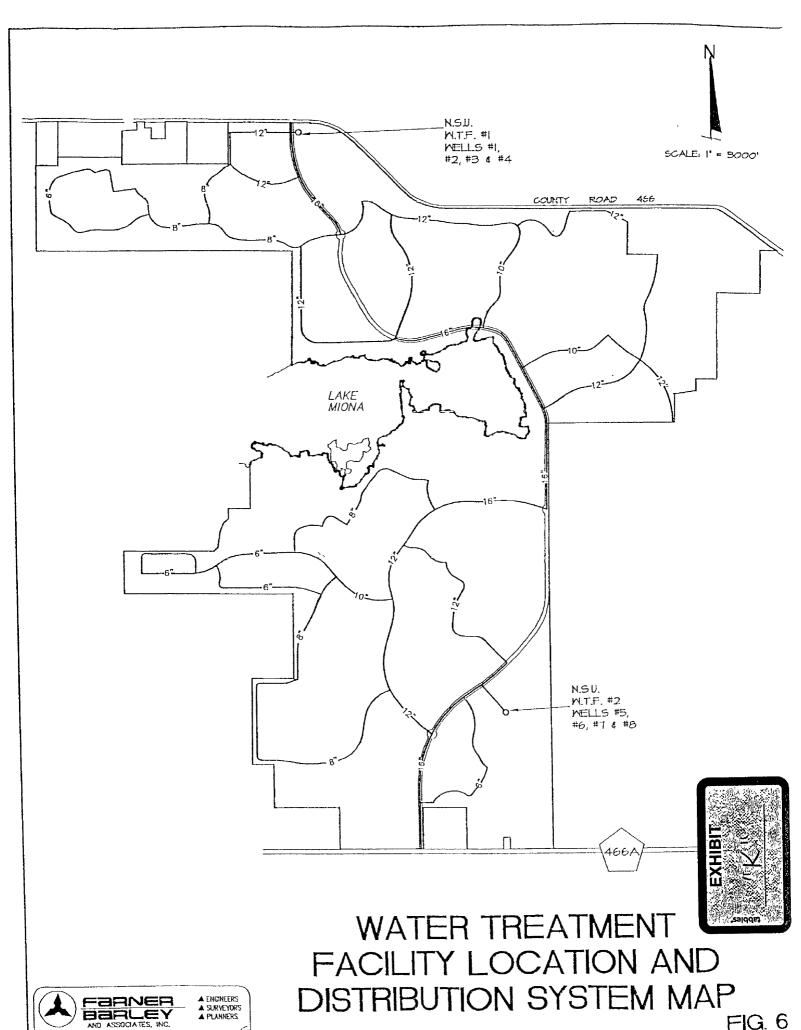
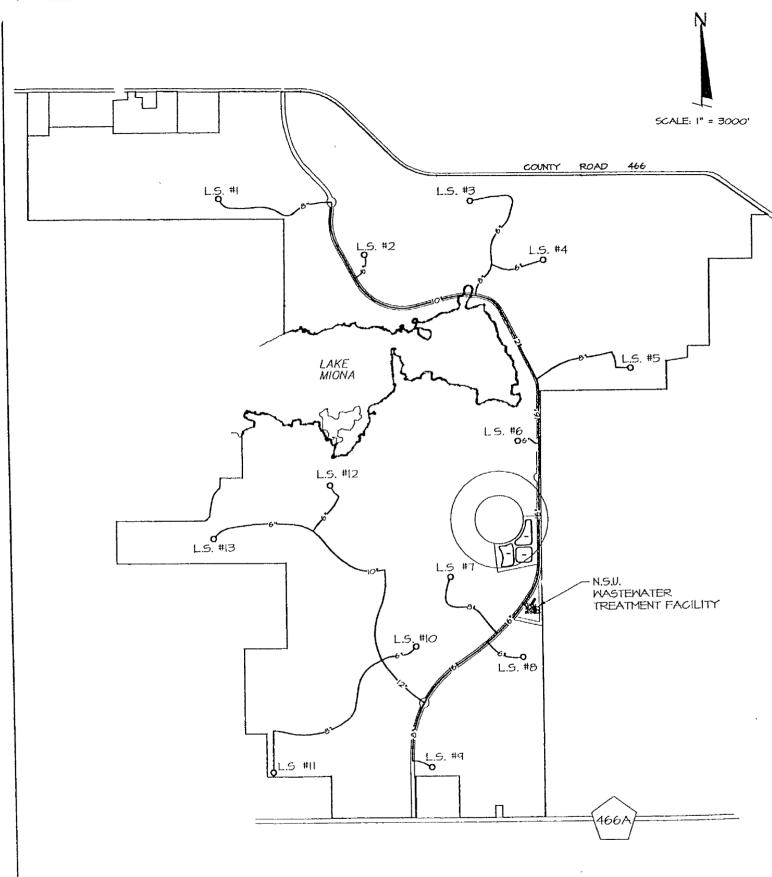


FIG. 6



WASTEWATER TREATMENT FACILITY LOCATION AND TRANSMISSION SYSTEM MAP



AFFIDAVIT OF MAILING

STATE OF FLORIDA

**COUNTY OF LEON** 

Before me, the undersigned authority, authorized to administer oaths and

take acknowledgments, personally appeared BRONWYN S. REVELL MODERAU, who,

after being duly sworn on oath, did depose on oath and say that she is the secretary of

Martin S. Friedman, attorney for North Sumter Utility Company, LLC and that on June

18, 2001, she did send by certified mail, return receipt requested, a copy of the notice

attached hereto to each of the utilities, governmental bodies, agencies, or municipali-

ties, in accordance with the list provided by the Florida Public Service Commission,

which is also attached hereto.

FURTHER AFFIANT SAYETH NAUGHT.

Bronwin & Kevell Modelau
Bronwyn & Revell Moderau

Sworn to and subscribed before me this 18th day of June, 2001, by Bronwyn S. Revell

Moderau, who is personally known to me.

Print Marne

NOTARY PUBLIC

My Commission Expires:

EXHIBIT "L"

Tonya M. Graham

MY COMMISSION # CC874089 EXPIRES

April 13, 2902

BONDED THRU TROY FAIN INSURANCE, INC.

# NOTICE OF APPLICATION FOR AN INITIAL CERTIFICATE OF AUTHORIZATION FOR WATER AND WASTEWATER CERTIFICATES

June 18, 2001

North Sumter Utility Company, LLC, 1100 Main Street, The Villages, Florida 32159, pursuant to Sections 367.031 and 367.045, Florida Statutes, hereby notices its intent to apply to the Florida Public Service Commission for a certificate to provide water and wastewater service to the following described property in Sumter County, Florida:

A PARCEL OF LAND LYING WITHIN SECTIONS 13, 14, 15, 16, 17, 22, 23, 24, 26, 27, 28, 33, 34 AND 35, TOWNSHIP 18 SOUTH, RANGE 23 EAST, AND WITHIN SECTIONS 2, 3 AND 4, TOWNSHIP 19 SOUTH, RANGE 23 EAST, SUMTER COUNTY, FLORIDA, DESCRIBED AS FOLLOWS:

BEGIN AT THE INTERSECTION OF THE NORTH RIGHT-OF-WAY LINE OF COUNTY ROAD 466-A WITH THE WEST LINE OF THE EAST 3/4 OF SECTION 3, TOWNSHIP 19 SOUTH, RANGE 23 EAST, SUMTER COUNTY, FLORIDA; THENCE RUN EASTERLY ALONG THE NORTH RIGHT-OF-WAY LINE OF COUNTY ROAD 466-A TO THE WEST LINE OF THE SE1/4 OF THE NE1/4 OF SECTION 3; THENCE RUN NORTHERLY TO THE NORTHWEST CORNER OF SAID SE1/4 OF NE1/4; THENCE RUN EASTERLY TO THE NORTHEAST CORNER OF SAID SE1/4 OF NE1/4: THENCE ALONG THE EAST LINE OF SAID SE1/4 OF NE1/4 RUN SOUTHERLY TO THE NORTH RIGHT-OF-WAY LINE OF COUNTY ROAD 466-A; THENCE ALONG SAID RIGHT-OF-WAY LINE RUN EASTERLY TO THE WEST LINE OF THE EAST 70 YARDS OF THE SW1/4 OF THE NW1/4 OF SECTION 2; THENCE RUN NORTHERLY TO THE NORTHWEST CORNER OF THE SOUTH 140 YARDS OF THE SW1/4 OF THE NW1/4 OF SECTION 2: THENCE ALONG THE NORTH LINE OF SAID SOUTH 140 YARDS OF SW1/4 OF NW1/4 RUN EASTERLY TO THE EAST LINE OF SAID SW1/4 OF THE NW1/4; THENCE ALONG SAID EAST LINE RUN SOUTHERLY TO THE NORTH RIGHT-OF-WAY LINE OF COUNTY ROAD 466-A; THENCE ALONG SAID RIGHT-OF-WAY LINE RUN EASTERLY TO THE EAST LINE OF THE NW1/4 OF SECTION 2; THENCE RUN NORTHERLY TO THE SOUTHEAST CORNER OF THE W1/2 OF SECTION 35; THENCE CONTINUE NORTHERLY TO THE SOUTHEAST CORNER OF THE W1/2 OF SECTION 26; THENCE CONTINUE NORTHERLY TO THE SOUTHWEST CORNER OF THE SE1/4 OF SECTION 23; THENCE RUN EASTERLY TO THE SOUTHWEST CORNER OF SECTION 24; THENCE CONTINUE EASTERLY TO THE SOUTHEAST CORNER OF THE W/12 OF THE SW1/4 OF SECTION 24; THENCE ALONG THE EAST LINE OF SAID W1/2 OF SW1/4 RUN NORTHERLY TO NORTH LINE OF OLD DIRT ROAD; THENCE ALONG SAID NORTH LINE RUN NORTHEASTERLY TO THE EAST LINE OF THE W1/2 OF SE1/4 OF SW1/4 OF SECTION 24; THENCE RUN NORTHERLY TO THE SOUTHWEST CORNER OF THE E1/2 OF THE NE1/4 OF THE SW1/4 OF SECTION 24; THENCE RUN EASTERLY TO THE SOUTHEAST CORNER OF SAID E1/2 OF NE1/4 OF SW1/4; THENCE RUN NORTHERLY TO THE SOUTHWEST CORNER OF THE SW1/4 OF THE NW1/4 OF THE NE1/4 OF SECTION 24: THENCE RUN EASTERLY TO THE SOUTHEAST CORNER OF THE E1/2 OF THE NW1/4 OF THE NE1/4 OF SECTION 24; THENCE RUN NORTHERLY TO THE NORTHEAST CORNER OF SAID E1/2 OF NW1/4 OF NE1/4 OF SECTION 24; THENCE RUN EASTERLY ALONG THE SOUTH LINE OF THE SE1/4 OF SECTION 13 TO THE SOUTHWESTERLY RIGHT-OF-WAY LINE OF COUNTY ROAD 466; THENCE ALONG SAID RIGHT-OF-WAY LINE RUN NORTHWESTERLY AND WESTERLY TO THE EAST LINE OF SECTION 14; THENCE CONTINUING ALONG SAID RIGHT-OF-WAY LINE RUN WESTERLY TO THE WEST LINE OF SECTION 14: THENCE CONTINUING ALONG SAID RIGHT-OF-WAY LINE RUN WESTERLY, NORTHWESTERLY AND WESTERLY TO THE WEST LINE OF SECTION 15; THENCE CONTINUING ALONG THE SOUTH RIGHT-OF-WAY LINE OF COUNTY ROAD 466 RUN WESTERLY TO THE WEST LINE OF THE E1/2 OF THE SW1/4 OF THE NE1/4 OF SECTION 16; THENCE ALONG SAID WEST LINE RUN SOUTHERLY TO THE NORTH LINE OF THE NW1/4 OF THE SW1/4 OF SECTION 16; THENCE RUN WESTERLY TO THE EAST 1/4 SECTION CORNER OF SECTION 17; THENCE

NORTH ALONG SECTION LINE 218.50 FEET; THENCE WEST PARALLEL WITH EAST-WEST MID-SECTION LINE TO THE EAST LINE OF THE WEST 660. FEET OF THE NE1/4 OF SECTION 17; THENCE SOUTH 218.50 FEET: THENCE WEST ALONG SECTION LINE 660. FEET TO THE NORTHWEST CORNER OF THE SE1/4 OF SECTION 17; THENCE SOUTH TO THE SOUTHWEST CORNER OF THE SE1/4 OF SECTION 17: THENCE RUN EASTERLY TO THE SOUTHWEST CORNER OF SECTION 16: THENCE CONTINUE EASTERLY TO THE NORTHWEST CORNER OF SECTION 22; THENCE ALONG THE WEST LINE OF SECTION 22 RUN SOUTHERLY TO THE WATERS ON THE NORTHERLY EDGE OF LAKE MIONA: THENCE RUN SOUTHWESTERLY TO THE INTERSECTION OF THE WEST LINE OF GOVERN-MENT LOT 1 OF SECTION 28 WITH THE WATERS ON THE SOUTHERLY EDGE OF LAKE MIONA; THENCE RUN SOUTHERLY TO THE SOUTHWEST CORNER OF GOVERNMENT LOT 1: THENCE RUN EASTERLY TO THE SOUTHEAST CORNER OF GOVERNMENT LOT 1; THENCE RUN SOUTHERLY TO THE NORTHEAST CORNER OF THE SOUTH 1/4 OF SECTION 28; THENCE ALONG THE NORTH LINE OF SAID SOUTH 1/4 RUN WESTERLY TO THE EAST RIGHT-OF-WAY LINE OF COUNTY ROAD 121: THENCE RUN SOUTHERLY ALONG SAID RIGHT-OF-WAY LINE TO THE SOUTH LINE OF SECTION 28: THENCE RUN EASTERLY TO THE NORTHEAST CORNER OF SECTION 33; THENCE RUN SOUTHERLY TO THE NORTHEAST CORNER OF THE E1/2 OF THE SE1/4 OF SECTION 33: THENCE RUN WESTERLY TO THE NORTHWEST CORNER OF SAID E1/2 OF SE1/4; THENCE RUN SOUTHERLY TO THE SOUTHWEST CORNER OF SAID E1/2 OF SE1/4: THENCE RUN EASTERLY TO THE NORTHWEST CORNER OF THE E1/2 OF THE NE1/4 OF THE NE1/4 OF SECTION 4; THENCE RUN SOUTHERLY TO THE SOUTHWEST CORNER OF SAID E1/2 OF NE1/4 OF NE1/4 OF SECTION 4; THENCE RUN EASTERLY TO THE SOUTHEAST CORNER OF THE NW1/4 OF THE NW1/4 OF SECTION 3: THENCE ALONG THE WEST LINE OF THE E3/4 OF SECTION 3 RUN SOUTHERLY TO THE POINT OF BEGINNING.

#### TOGETHER WITH THE FOLLOWING-DESCRIBED PARCEL:

THAT PORTION OF THE NORTH 1/2 OF THE SOUTH 1/2 OF SECTION 28, TOWNSHIP 18 SOUTH, RANGE 23 EAST, SUMTER COUNTY, FLORIDA, LYING EASTERLY OF AND ADJOINING THE FOLLOWING-DESCRIBED LINE:

COMMENCE AT THE SOUTHEAST CORNER OF LOT 88, THE FAIRWAYS AT ROLLING HILLS, FIRST ADDITION, AS RECORDED IN PLAT BOOK 4, PAGES 126 AND 126-A, PUBLIC RECORDS OF SUMTER COUNTY, FLORIDA; THENCE ALONG THE SOUTH LINE OF AFORESAID NORTH 1/2 OF SOUTH 1/2 RUN N89°57'01"E 70.00 FEET TO THE POINT OF BEGINNING; THENCE N46°03'58"E 185.55 FEET; THENCE N07°00'05"E 90.00 FEET TO THE SOUTHEASTERLY CORNER OF LOT 87 OF AFORESAID PLAT OF THE FAIRWAYS AT ROLLING HILLS, FIRST ADDITION; THENCE ALONG SAID PLATTED BOUNDARY WITH THE FOLLOWING COURSES: N07°00'05"E 122.81 FEET; THENCE N09°52'33"E 212.94 FEET; THENCE N12°06'54"E 94.30 FEET; THENCE N19°58'25"E 95.90 FEET; THENCE N22°49'24"E 100.04 FEET; THENCE N36°40'10"E 92.46 FEET TO THE MOST EASTERLY CORNER OF LOT 81 OF THE FAIRWAYS AT ROLLING HILLS, FIRST ADDITION; THENCE DEPARTING SAID PLATTED BOUNDARY RUN N47°44'56"E 170.00 FEET; THENCE N00°04'19"W 310.00 FEET TO THE NORTH LINE OF AFORESAID NORTH 1/2 OF SECTION 28 TO END OF DESCRIPTION LINE. LESS THAT PORTION LYING WITHIN THE NORTH 10 FEET OF THE NW1/4 OF THE SE1/4 OF SAID SECTION 28.

Any objections to the Application must be filed with the Director, Division of Records & Reporting, 2540 Shumard Oak Boulevard, Tallahassee, Florida 32399-0850, with a copy to Martin S. Friedman, Esquire, Rose, Sundstrom & Bentley, LLP, 2548 Blairstone Pines Drive, Tallahassee, Florida 32301, no later than 30 days after the last date that the Notice was mailed or published, whichever is later.

nsuc\original.not

# (VALID FOR 60 DAYS) 06/15/2001-08/13/2001

# UTILITY NAME MANAGER

#### LAKE COUNTY

AQUASOURCE UTILITY, INC (WS822)

% DQE. INC.
400 FAIRWAY DRIVE. SUITE 400
CORAOPOLIS, PA 15108-3190

BRENDENWOOD WATER SYSTEM (WU020)
PAUL E. DAY
P. O. BOX 350294

RICHARD S. HERSKOVITZ
(412) 393-3662

PAUL E. DAY
(352) 357-9466

 CENTURY ESTATES UTILITIES. INC. (WU725)
 JOSEPH LINARTAS

 P. 0. BOX 1234
 (352) 787-0732

GRAND ISLAND, FL 32735-0294

NORTHBROOK, IL 60062-6196

APOPKA, FL 32704-1234

CRYSTAL RIVER UTILITIES, INC. (WU766)

RICHARD S. HERSKOVITZ

\*\* DQE, INC.

400 FAIRWAY DRIVE, SUITE 400

CORAOPOLIS, PA 15108-3190

CWS COMMUNITIES LP (WU839)

14 CORAL STREET

CUSTIS, FL 32726-6710

JOSEPH H. SHERWOOD, III

(352) 589-1190

FLORIDA WATER SERVICES CORPORATION (WS227)
P. 0. BOX 609520
ORLANDO, FL 32860-9520

FREDERICK W. LEONHARDT
(407) 598-4152

HARBOR HILLS UTILITIES, L.P (WU727)

6538 LAKE GRIFFIN ROAD

LADY LAKE, FL 32159-2900

M. HUEY

(352) 753-7000

LAKE GROVES UTILITIES, INC. (WS641)
2335 SANDERS ROAD
CARL WENZ
(847) 498-6440

LAKE UTILITY COMPANY (WS619) EARL THIELE 25201 U.S. HIGHWAY 27 (352) 326-4170 LEESBURG. FL 34748-9099

LAKE UTILITY SERVICES, INC. (WU553)

200 WEATHERSFIELD AVENUE

ALTAMONTE SPRINGS, FL 32714-4027

DON RASMUSSEN

(407) 869-1919

# (VALID FOR 60 DAYS) 06/15/2001-08/13/2001

# <u>UTILITY NAME</u> <u>MANAGER</u>

# LAKE COUNTY (continued)

LAKE YALE TREATMENT ASSOCIATES, INC. (WS823) 38141 MAYWOOD BAY DRIVE LEESBURG, FL 34788-8134	LINDSEY THOMPSON (352) 483-1377
PENNBROOKE UTILITIES, INC. (WS677) 146 HORIZON COURT LAKELAND, FL 33813-1742	FRANK H. HAAS (863) 646-2904
PINE HARBOUR WATER UTILITIES (WU635) P. O. BOX 447 FRUITLAND PARK, FL 34731-0477	JIM C. BRANHAM (352) 787-2944
RAINTREE UTILITIES, INC. (WU663) 2100 LAKE EUSTIS DRIVE TAVARES, FL 32778-2064	KEITH J. SHAMROCK (352) 343-6677
SHANGRI-LA BY THE LAKE UTILITIES. INC. (WS728) 1214 WEST ROUTE 72 LEAF RIVER. IL 61047	MERTIS L. WERNER (616) 887-8888
SOUTHLAKE UTILITIES, INC. (WS638) P. O BOX 6209 TALLAHASSEE, FL 32314-6209	ROBERT L. CHAPMAN, III (888) 876-3569
SUN COMMUNITIES FINANCE, LLC D/B/A WATER OAK UTILITY (WS755) 31700 MIDDLEBELT ROAD, SUITE 145 FARMINGTON HILLS, MI 48334-2321	LORI RUMER (941) 466-7062
W.B.B. UTILITIES, INC. (WU639) 4116 BAIR AVENUE FRUITLAND PARK, FL 34731-5616	RICHARD E. BAIR (352) 787-4347

# (VALID FOR 60 DAYS) 06/15/2001-08/13/2001

## <u>UTILITY NAME</u> MANAGER

#### GOVERNMENTAL AGENCIES

ADMINISTRATOR, CITY OF UMATILLA P O. BOX 2286 UMATILLA, FL 32784-2286

CLERK, 80ARD OF COUNTY COMMISSIONERS, LAKE COUNTY P 0 BOX 7800
TAVARES, FL 32778-7800

DEP CENTRAL DISTRICT
3319 MAGUIRE BLVD., SUITE 232
ORLANDO, FL 32803-3767

DEP SOUTHWEST DISTRICT 3804 COCONUT PALM DRIVE TAMPA, FL 33618-8318

EAST CENTRAL FLORIDA PLANNING COUNCIL 1011 WYMORE ROAD, SUITE 105 · WINTER PARK, FL 32789

MAYOR, CITY OF CLERMONT P 0. BOX 120219 CLERMONT. FL 32712-0219

MAYOR. CITY OF EUSTIS P. O DRAWER 68 EUSTIS, FL 32727-0068

MAYOR, CITY OF FRUITLAND PARK 506 WEST BERCKMAN STREET FRUITLAND PARK, FL 34731-3200

MAYOR, CITY OF GROVELAND 156 SOUTH LAKE AVENUE GROVELAND, FL 34736-2597

# (VALID FOR 60 DAYS) 06/15/2001-08/13/2001

UTILITY NAME MANAGER

MAYOR, CITY OF LEESBURG P O BOX 490630 LEESBURG, FL 32749-0630

MAYOR, CITY OF MASCOTTE P. O. BOX 56 MASCOTTE, FL 34753-0056

MAYOR, CITY OF MINNEOLA P. O. BOX 678 MINNEOLA, FL 34755-0678

MAYOR, CITY OF MOUNT DORA
P. O BOX 176
MOUNT DORA, FL 32756-0176

MAYOR, CITY OF TAVARES
P. O. BOX 1068
TAVARES, FL 32778-1068

MAYOR, TOWN OF ASTATULA P. O. BOX 609 ASTATULA, FL 34705-0609

MAYOR, TOWN OF HOWEY-IN-THE-HILLS P. O. BOX 67 HOWEY-IN-THE-HILLS, FL 34737-0067

MAYOR, TOWN OF LADY LAKE 409 FENNELL BLVD. LADY LAKE. FL 32159-3159

MAYOR, TOWN OF MONTVERDE P. O. BOX 560008 MONTVERDE, FL 34729-0008

# (VALID FOR 60 DAYS) 06/15/2001-08/13/2001

#### UTILITY NAME MANAGER

ST JOHNS RIVER WTR MANAGEMENT DISTRICT P.O. BOX 1429
PALATKA, FL 32178-1429

## STATE OFFICIALS

STATE OF FLORIDA PUBLIC COUNSEL C/O THE HOUSE OF REPRESENTATIVES THE CAPITOL TALLAHASSEE, FL 32399-1300

DIVISION OF RECORDS AND REPORTING FLORIDA PUBLIC SERVICE COMMISSION 2540 SHUMARD OAK BOULEVARD TALLAHASSEE, FL 32399-0850

# (VALID FOR 60 DAYS) 06/15/2001-08/13/2001

# UTILITY NAME MANAGER

#### SUMTER COUNTY

CONTINENTAL UTILITY, INC. (WS606) BOB HUNT 50 CONTINENTAL BLVD. (352) 748-0100 WILDWOOD, FL 34785-8147 CRYSTAL RIVER UTILITIES, INC. (WS768) RICHARD S. HERSKOVITZ % DQE. INC (412) 393-3662 400 FAIRWAY DRIVE, SUITE 400 CORAOPOLIS, PA 15108-3190 LITTLE SUMTER UTILITY COMPANY (WS762) H. GARY MORSE 1100 MAIN STREET THE VILLAGES, FL 32159-7719 MAGNOLIA MANOR WATER WORKS (WU547) RICHARD S. HERSKOVITZ % DQE, INC. (412) 393-3662 400 FAIRWAY DRIVE, SUITE 400 CORAOPOLIS, PR 15108-3190 SPRUCE CREEK SOUTH UTILITIES, INC (SU653) JAY A. THOMPSON 8501 S.E. 140TH LANE ROAD (352) 347-0038 SUMMERFIELD, FL 34491-7944 SPRUCE CREEK SOUTH UTILITIES, INC. (WU591) JAY A. THOMPSON 8501 S.E. 140TH LANE ROAD (352) 347-0038 SUMMERFIELD, FL 34491-7944

# (VALID FOR 60 DAYS) 06/15/2001-08/13/2001

## UTILITY NAME MANAGER

#### **GOVERNMENTAL AGENCIES**

CLERK, BOARD OF COUNTY COMMISSIONERS, SUMTER COUNTY SUMTER COUNTY COURTHOUSE 209 NORTH FLORIDA STREET BUSHNELL, FL 33513-6127

DEP SOUTHWEST DISTRICT 3804 COCONUT PALM DRIVE TAMPA, FL 33618-8318

MAYOR, CITY OF BUSHNELL P. O. BOX 115 BUSHNELL, FL 33513-0115

MAYOR, CITY OF CENTER HILL P. O. BOX 649 CENTER HILL, FL 33514-0649

MAYOR, CITY OF COLEMAN WEST CENTRAL AVENUE P 0. BOX 456 COLEMAN, FL 33521-0456

MAYOR, CITY OF WEBSTER P. 0 BOX 28 WEBSTER, FL 33597-0028

MAYOR, CITY OF WILDWOOD 100 NORTH MAIN STREET WILDWOOD, FL 34785-4047

S.W. FLORIDA WATER MANAGEMENT DISTRICT 2379 BROAD STREET BROOKSVILLE, FL 34609-6899

# (VALID FOR 60 DAYS) 06/15/2001-08/13/2001

# <u>UTILITY NAME</u> <u>MANAGER</u>

WITHLACOOCHEE PLANNING COUNCIL 1241 S W 10TH STREET OCALA, FL 34474-2798

#### STATE OFFICIALS

STATE OF FLORIDA PUBLIC COUNSEL C/O THE HOUSE OF REPRESENTATIVES THE CAPITOL TALLAHASSEE. FL 32399-1300

DIVISION OF RECORDS AND REPORTING FLORIDA PUBLIC SERVICE COMMISSION 2540 SHUMARD OAK BOULEVARD TALLAHASSEE, FL 32399-0850 EXHIBIT "M"

will be late filed.

EXHIBIT "N"

will be late filed.