A Touchstone EnergySM Partner



P.O. Box 127 Graceville, FL 32440-0127 (850) 263-3231 Toll Free Florida: 1-800-342-7400 Web Address: www.wfeca.net P.O. Box 37 Bonifay, FL 32425-0037 (850) 547-9325

P.O. Box 1100 Sneads, FL 32460-1100 (850) 593-6491

July 30, 2001

Blanca S. Bayo, Director Division of the Commission Clerk and Administrative Services Florida Public Service Commission 2540 Shumard Oak Blvd. Tallahassee, FL 32399-0985

RE: Docket No.: 010441-EU

Dear Ms. Bayo:

Enclosed is the original and 15 copies of the Direct Testimony of the following individuals:

William S. Rimes - 09271-01

Russell L. Dunaway - 09272-01

Gary F. Clark - 09273-01

Joseph E. Perry, III P.E. 09274-01

Jeff Parish 09275-01

Damon Morgan Oall-Ol

James A. Brook 09277-01

Also, enclosed herewith the direct testimonies is a self-addressed stamped envelope and a copy of this letter. Will you kindly date stamp and return the copy to the address printed on the envelope.

If you have any questions, please call.

Sincerely.

Gary F. Clark, C.E.M.

Vice President, Member Services

/bma

Enclosure

XC:

John H. Haswell, Esquire Jeffrey A. Stone, Esquire

FPSC-BUREAU OF RECORDS

The power of human connections

RECEIVED & FILED

APP
CAF
CMP
COM 3th y
CTR
ECR
LEG
OPC
PAI
RGO
SEC
SER

OTH

BEFORE THE FLORIDA PUBLIC SERVICE COMMISSION

In Re: Territorial Dispute Between West Florida Electric Cooperative Association, Inc. and Gulf Power Company in Washington County,

Florida.

Docket No.: 010441-EU

Date Filed: July 30, 2001

DIRECT PREFILED TESTIMONY

OF

GARY F. CLARK

FOR

WEST FLORIDA ELECTRIC COOPERATIVE ASSOCIATION, INC.

DOCUMENT NUMBER-DATE
09273 JUL 30 5

PPAC-COMMUSSION CLERK

1	West Florida Electric Cooperative Association, Inc.			
2	Before the Florida Public Service Commission			
3		Prepared Direct Testimony of		
4		Gary F. Clark		
5		Docket No. 010441-EU		
6		Date of Filing: July 30, 2001		
7				
8	Q.	Would you please state your name and business address?		
9	A.	My name is Gary F. Clark and my business address is 5282		
10		Peanut Road, Post Office Box 127, Graceville, Florida 32440.		
11	Q.	What is your current occupation?		
12	A.	I am the Vice President of Marketing and Member Services for		
13		West Florida Electric Cooperative Association, Inc., with		
14		headquarters in Graceville, Florida. I have been employed by		
15		West Florida since August 1988.		
16	Q.	Please summarize your educational and professional background.		
17	A.	I have an Associates Degree from Chipola Jr. College. I have 13		
18		years experience in the electric utility business, 10 of those years		
19		at management level. I am a Certified Energy Manager through		
20		the National Association of Energy Engineers. I am a member of		
21		the Association of Energy Engineers. In addition, I am also a		
22		member of several other professional associations. I am an		
23		elected official serving on the Washington County School Board. I		
24		am also a local business owner, as a managing partner in a chain		
25		of 14 fast food restaurants. I have served for 11 years on the		

- 1 Board of Directors of the Washington County Chamber of
- 2 Commerce. Three years as President, and currently as the
- 3 Chairman of the Economic Development Committee. I also
- 4 currently serve as the Chairman of the Board of Trustees of
- 5 Chipola Jr. College.
- 6 Q. What are your current responsibilities as Vice President of
- 7 Marketing and Member Services?
- 8 A. I oversee and direct the day-to-day operations of marketing,
- 9 member services, communications, public relations, governmental
- affairs and economic development. In addition, I work closely with
- other senior management staff to develop policy and corporate
- strategy in the best interest of our 20,000 member owners.
- 13 Q. What is the purpose of your testimony?
- 14 A. To testify as to the nature of the service area involved in the
- 15 dispute with Gulf Power Company, to describe the historic service
- area of the two utilities involved, the nature of the dispute, the
- events that lead to this dispute, attempts at resolutions to this
- dispute prior to the filing of any litigation, and other issues as
- 19 called upon.
- 20 Q. You are familiar, of course, with the Petition filed by West Florida
- 21 in Docket No. 010441-EU to resolve a dispute with Gulf Power
- 22 Company over electric service to a gas compression station near
- 23 Hinson's Crossroads.
- 24 A. Yes, I am, and I have provided some of the information that is
- 25 contained in the Petition.

- 1 Q. What has been your role in the dispute?
- 2 A. I have acted as the primary contact between all of the parties
- 3 involved in the dispute.
- 4 Q. And, who would those parties be?
- 5 A. West Florida Electric Cooperative Association, Inc., Gulf Power
- 6 Company, Alabama Electric Cooperative, Inc., Enron, and Florida
- 7 Gas Transmission.
- 8 Q. Would you please relate the events that lead to this dispute?
- 9 A. Yes. The events leading up to this dispute begin in 1995 when
- 10 West Florida was contacted by Enron about a new compressor
- 11 load that they were evaluating to use at the Hinson Crossroads
- 12 Station, which they identified as Station 13.
- 13 Q. How familiar are you with service to the Compressor Station 13?
- 14 A. Quite familiar. First, since 1995, I have served as the Manager of
- 15 Marketing and Development and have had responsibilities in the
- area of economic development. Due to the fact that I live in
- 17 Washington County, most issues that came up in the Washington
- 18 County area I had first hand knowledge of and was kept informed
- of, by then, General Manager Jerry Smith. In addition, I have
- 20 researched all of the Cooperative's files regarding our proposal in
- 21 1996 to Enron/FGT and have kept those documents in my custody
- 22 at the Cooperative.
- 23 Q. The documents you referred to are business records of West
- 24 Florida?
- 25 A. Yes. They are business records of West Florida, and I am a

Witness: Gary F. Clark

- 1 custodian of those records.
- 2 Q. Please continue with your summary?
- 3 A. West Florida and Alabama Electric Cooperative, Inc.
- 4 corresponded with FGT for several months regarding the proposal
- 5 and then in June of 1996 discussion ceased. As I recall, Enron
- 6 indicated that they needed electricity in the two cent per kWh
- 7 range in order to make this project feasible. It was not until
- 8 November of 2000 that we became aware that Enron had decided
- 9 to pursue this option again. At this point I called Jim Brook at
- 10 Alabama Electric Cooperative, Inc. and asked if he had heard
- from them regarding power for the station. Russell Dunaway will
- 12 address in greater detail events between 1995 and November
- 13 2000. My primary responsibility is to address matters that
- occurred from November 2000 to the date of filing of the Petition
- 15 to resolve the dispute.
- 16 Q. Why did you call Alabama Electric Cooperative, Inc. to see if
- 17 Enron had requested power from you?
- 18 A. First, you must understand the relationship between Alabama
- 19 Electric Cooperative, Inc. and West Florida. West Florida is one
- of 16 cooperatives in northwest Florida and south Alabama that
- 21 owns Alabama Electric Cooperative, Inc. Alabama Electric
- 22 Cooperative, Inc. is wholly owned by the members it serves just
- as West Florida is wholly owned by its 20,000 member owners.
- West Florida and the other cooperatives each have two
- 25 designated seats on the board of directors at Alabama Electric

Cooperative, Inc. Because it is not feasible for each of the cooperatives to have staff designated to specific responsibilities and experts in every subject area, we pool our resources and utilize staff at Alabama Electric Cooperative, Inc. for certain functions. They operate in many cases as an extension of West Florida's staff. For example, Alabama Electric Cooperative, Inc. has 4 staff persons devoted to full-time economic development for the cooperatives. When we have a large project we simply pick up the phone and call Alabama Electric Cooperative, Inc. and they put a person on the project on our behalf, full-time, if necessary. Alabama Electric Cooperative, Inc. has been assisting the cooperatives with economic development since the late '80's. I knew that Jim Brook had been involved in the initial proposal to Enron and that Alabama Electric had numerous contacts at Enron because of other gas deals. I thought that since they had communicated with Jim in the past, and that they knew our relationship, that they might contact him again.

18 Q. Please continue with your summary.

1

2

3

4

5

6

7

8

9

10

11

12

13

14

15

16

17

19

20

21

22

23

24

25

A.

In November of 2000 a friend of mine informed me that he was working at the Hinson Crossroads surveying a new right-of-way for a Gulf Power transmission line to the Hinson Crossroads. Further investigation revealed that indeed Gulf Power was attempting to acquire right-of-way in this area. After discussing this with our staff and board, I called Jim Brook with AEC and asked him if he had been contacted by FGT about their expansion

plans. Jim was surprised that the issue had come up again and
informed me that no one had contacted him. He advised me that
he would make a few calls and see what he could find out. The
reason I called Jim Brook was because I remembered that he had
worked on this project in 1996 with WFEC former manager Jerry
Smith, when we made a proposal to serve this facility. Jim said
that he had received no contact from FGT/Enron, but that he
would call Mark Knippa and ask him what was going on. I then
asked Jim if he would assist WFEC in finding out why we were not
contacted and see if FGT/Enron was willing to discuss it's plans
with the cooperative. On December 6 th I received an e-mail from
Jim Brook indicating that he had called Mark and that he had not
received a response. Later that morning I received another e-mail
from Jim stating that he had communicated with Frank diMont with
Enron and that they were planning an upgrade that consisted of 2-
12000 hp motors with a capacity factor of 1. Jim's memo also
indicated that according to Mr. DiMont, Gulf Power would be
serving the facility. On December 7 th I received another e-mail
from Jim Brook indicating that John Gordon had called him back
and left information regarding the pumping station. This
information only added the estimated annual load factor to the
other information. On December 18 th WFEC sent a certified letter
to FTG's Regional Manager, informing him that we needed more
information. Fearing that there might be a communication
breakdown we sent a similar letter to Mark Knippa on December

27 th . Damon Morgan called me the first week in January and
played a recorded message that was left for him by David Fairley
of Enron. David's message indicated that a deal had already
been cut with Gulf and that it was a twenty year deal and that they
made a mistake by circumventing WFEC. On January 29 th , I sent
a follow up letter to Mark Knippa advising him that we had still not
received enough information about the motors and load and that
we assumed by the lack of response that they had no intention of
supplying this information. It was also at this point that we put
them on notice of our intent to file a territorial dispute. Copies of
this letter were also sent to GPC. At this point we asked AEC to
assist us in trying to work with FGT/Enron since they had contacts
with the company and since any information needed would be
used by them as well. Damon Morgan agreed to take the lead on
this for WFEC and initiated numerous phone calls and visits with
Enron staff. In early March WFEC was advised by its counsel that
Enron and GPC had filed a joint petition for declaratory statement
regarding GPC's service to the facility. On March 6, WFEC sent
another letter to Mark Knippa at Enron advising him that this load
was rightfully WFEC's and that to date we have not received any
information regarding the proposed load. On March 14th I wrote
Ted Spangenberg with GPC a letter advising him of WFEC's
objection to GPC's territorial infringement and offered to meet with
him to discuss my concerns and to see if we could work out an
amicable solution see Exhibit (GC-1). Following this letter

Enron initiated a conference call to AEC and WFEC to address
their concerns. A summary of the call is attached as Exhibit
(GC-2). On March 21, I sent Ted another letter advising
him that WFEC would consider dropping its pursuit of this load in
exchange for a PSC approved territorial agreement that would
assign certain other loads that had expressed interest in being
served by the cooperative or loads that we believe were taken
unfairly by GPC but never challenged. WFEC attempted on
several occasions to negotiate a settlement of this dispute prior to
taking its pleas to the PSC. On each occasion GPC offered no
response to our offers to settle and offered no counter proposals.
On April 6 th I received a response from Ted Spangenberg stating
that while GPC was interested in pursuing a territorial agreement,
that it could not in any way affect their deal with Enron. I met again
with Ted to exchange maps and ideas. Ted and I agreed to
continue discussions along the lines of the agreement with Chelco
and Gulf Coast. Ted agreed to forward me an electronic format of
both agreements. To date I have not received them. All contact
ceased at the point that we filed the territorial dispute. The main
point of my summary is to point out that we have been asking for
information on the proposed site since December 2000, and as or
the date we filed our dispute, we have heard nothing from them
that would provide us with that information.
Have you yet received all the information from Enron to make a

concrete proposal?

Q.

- 1 A. No.
- 2 Q. Did you ever send Enron a proposal to serve the facility?
- 3 A. West Florida sent a proposal to Enron in 1996 to serve the facility.
- We used the information that they provided at the time to make a
- 5 proposal. In regards to their recent request for a proposal, no sir.
- We did not know what to propose. Until we received the discovery
- 7 last week we still did not even know the operating voltage of the
- 8 motors. The load was also considerably larger than the 1996
- 9 proposal.
- 10 Q. Enron claims that they repeatedly asked West Florida for a
- 11 proposal to serve the facility and assumed by no response that
- 12 you were not interested in serving the facility. Why didn't you just
- send something?
- 14 A. We were receiving lots of conflicting information and nothing was
- 15 solid. They finally sent us a short description of the project via e-
- mail. Exhibit _____ (GC-3). We could not make a decent
- 17 proposal based on this information. We actually drafted a
- proposal with a lot of blanks left in it that we could fill in as soon as
- we had solid data, but we never received the information we
- 20 requested. We later learned that GPC and Enron had already
- 21 signed a contract, yet they were still dragging us along saying that
- 22 we never sent them a proposal. In addition, we repeatedly sent
- registered letters to Enron, reminding them that we needed more
- 24 data.
- 25 Q. Why did you need additional information?

- 1 A. We knew up front from our past experience that price was going to
- be an issue. We wanted to make a fair proposal that would meet
- their needs as well as to protect the other ratepayers. We
- 4 contacted our rate-consulting firm, CH Gurnsey and had them
- 5 begin some preliminary work in January 2001. It is our intention to
- 6 establish a new rate for this special class of customer.
- 7 Q. What prevented you from proceeding with the request for a new
- 8 rate?
- 9 A. We still didn't have sufficient information from Enron or GPC
- regarding the voltage, transformer size, future loads, contract
- terms, contributions in aid of construction, issues regarding who
- would own the sub-station, etc. Enron has yet to give us the
- information that we requested.
- 14 Q. Do you have a rate that FGT/Enron could take service under?
- 15 A. Yes, our large power rate is applicable to any customer whose
- load is over 500 kva. Enron would certainly qualify. However,
- with a load of this size we would, provided that we had all of the
- information necessary, establish a new rate to fit the customer's
- requirements that was fair for a high load factor, large industrial
- 20 user.
- 21 Q. Have you ever submitted a rate for a large high load customer?
- 22 A. Yes, we did. We filed one several years ago with the
- Commission, but were told by the Commission that we must first
- have a customer in the class prior to filing a rate. Russell
- Dunaway will go into more detail in his testimony.

- Q. Why did West Florida feel that it was necessary to file a territorialdispute?
- 3 A. We have been serving FGT at this location since approximately 4 1962. Over the years, we have worked cooperatively with FGT 5 personnel to insure that all of their energy needs were met. In 6 addition to serving this particular site we have served the Hinson 7 Crossroads since 1946. Several hundred residents depend on the 8 cooperative for everyday energy needs. Gulf Power has never 9 expressed any interest in servicing these low-density areas until 10 such a time comes that they become profitable. In the interest of 11 all 20,000 member owners of the cooperative, West Florida feels 12 strongly that it must protect its historical service area to continue 13 our efforts to achieve an average per consumer kWh consumption 14 that keeps overall average costs down and maintain and improve 15 our competitive position. This type of load has a much greater 16 positive economic impact on West Florida than it does for Gulf 17 Power. West Florida feels that once again its territorial rights have 18 been violated by GPC and only because there is now a profit 19 motive for GPC. Finally, West Florida feels that of the many 20 territorial violations we believe have occurred in the past few 21 years, this is the most flagrant.
- 22 Q. Would you please describe the area in dispute?
- 23 A. The area in dispute is essentially the area within a four-mile radius 24 of Hinson Crossroads, and the location of the site where FGT 25 owns and operates Station 13 is a 35-acre parcel on which Station

Witness: Gary F. Clark

- 1 13-A will be constructed. In general, West Florida believes that
- the disputed area is the area around what is known as Hinson
- 3 Crossroads. I would describe the area as remote and very rural.
- 4 There are approximately 390 services in the immediate area.
- 5 There are no stores, shops, industries or businesses of any kind
- 6 with the exception of FGT, a bait and tackle shop and a junkyard,
- 7 within 7 miles of the crossroads. The area is comprised mostly of
- 8 single-family residences, fishing camps and farming operations. I
- 9 have included a more detailed description of the area as Exhibit
- 10 _____ (GC-4).
- 11 Q. What is presently located on the 35-acre parcel known as Station
- 12 13?
- 13 A. From the visible evidence the site consist of several buildings,
- pipes from the transmission lines, a parking lot, several large oak
- trees all contained within a chain link fence.
- 16 Q. Where is Station 13-A that is alluded to in the Gulf Power/Enron
- 17 Petition for Declaratory Statement?
- 18 A. According to the diagrams obtained from the Environmental
- 19 Report that FGT filed with the Federal Energy Regulatory
- 20 Commission for its Phase V Expansion Project Exhibit _____
- 21 (GC-5), Station 13-A is located on the same 35-acre parcel and
- 22 physically joins Station 13. According to those diagrams, the two
- facilities share all common facilities, including offices, parking lots,
- 24 driveways, and employees. An aerial view of the site is depicted
- in my Exhibit _____ (GC-7). In my opinion, the sites are the

12

- same. In addition, I have included current photos that I took of the
- 2 property and the surrounding area, which are included as a
- 3 composite in Exhibit _____ (GC-6).
- 4 Q. How far is Station 13 from proposed Station 13-A?
- 5 A. They are interconnected according to their diagrams.
- 6 Q. Where is the proposed substation to be located?
- 7 A. According to the diagram the substation is to be located adjacent
- 8 to the highway, on the property owned by FGT within the existing
- 9 fenced area.
- 10 Q. How far is this from Station 13?
- 11 A. Approximately 100 yards, maybe less.
- 12 Q. How far is this from the proposed Station 13-A?
- 13 A. It looks to be less than 100 yards.
- 14 Q. Who owns this 35-acre parcel of land?
- 15 A. West Florida employed a local independent title company,
- Washington County Abstract, to do a title search on the property.
- 17 The property is titled to Florida Gas Transmission. A copy of the
- report is attached as Exhibit _____ (GC-8).
- 19 Q. Do you know the history of this property prior to its conversion to a
- 20 pumping station?
- 21 A. Yes sir, after discussing this with our Board President, Mr. John
- Worthington, who lives next door to the site. I determined that his
- grandfather, John Newton Lee, is the one who sold this property
- to FGT. This is backed up by the title report that we obtained. Mr.
- 25 Worthington's grandfather lived on this property and

- 1 resided there when West Florida first brought power to the area in
- 2 1946.
- 3 Q. So West Florida has provided electricity to this property for 55
- 4 years?
- 5 A. Yes, that is correct.
- 6 Q. What can you tell me about the current electrical facilities that
- 7 West Florida uses to serve FGT?
- 8 A. We have a three-phase service on that property now. See my
- 9 Exhibit _____ (WR-1).
- 10 Q. What is the current annual energy consumption of Station 13?
- 11 A. The facility has peak monthly kw demand of 159 kw and an
- 12 average monthly kWh usage of 39343 kWh. See my Exhibit
- 13 _____ (GC-9).
- 14 Q. Do you have any reason to believe that this will increase?
- 15 A. Yes sir. According to the correspondence from Enron, we should
- see an increase in their consumption at Station 13.
- 17 Q. How close is Gulf Power with three-phase service?
- 18 A. According to their maps, about 9 miles.
- 19 Q. How close is Gulf Power to the site with single-phase service?
- 20 A. About 4 miles in a straight line, however, I clocked the distance
- 21 from their closest residential customer to my knowledge, and its
- 22 over 6 road miles to the proposed site.
- 23 Q. Is WFEC capable of providing adequate and reliable service to the
- 24 disputed area?
- 25 A. Yes, it is, and it has been doing so for many years prior to GPC's

intrusion.

AFFIDAVIT

STATE OF FLORIDA

COUNTY OF Jackson

BEFORE ME, the undersigned authority personally appeared GARY F. CLARK, who being by me first duly sworn and who is personally known to me, deposed and says that the foregoing Pre-Filed Direct Testimony and Exhibits, if any, are true and correct to the best of his information, knowledge and belief.

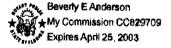
A. 1. Clark
Gary F. Clark

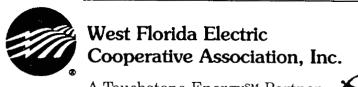
Sworn to and subscribed before me this _______ day of July, 2001.

Print Name: Beverly E. Anderson

Commission Number:

Commission Expiration Date:





A Touchstone EnergySM Partner



PO. Bo Gracev (850) 26-3-22 Toll Free Florida 1-800-342-7400 Web Address: www.wfeca.net

(850) 547-9325

PO Box 1100 Sneads, FL 32460-1100 (850) 593-6491

March 14, 2001

Ted Spangenberg Gulf Power 1230 E 15th St. Panama City Beach, FL 32408

Dear Mr. Spangenberg:

Our respective utilities are in a dispute over service to an ENRON facility in West Florida Electric Cooperative Association, Inc's (WFEC) service area near Hinson's Crossroads in Washington County. Gulf Power Company (GPC) has filed a Petition with the Florida Public Service Commission (FPSC) asking for a declaratory statement on its rights and obligations, if any, to serve the ENRON facility. As you know, WFEC vigorously asserts its right to provide the requested service to ENRON, and will oppose GPC's request for a declaratory statement and WFEC will file its own petition to resolve a territorial dispute with GPC. Prior to doing so, and subject to the regulatory authority and approval of the FPSC, WFEC is willing to meet with GPC to explore ways to resolve this dispute and to determine if a resolution of the dispute may include the establishment of FPSC approved territorial boundary lines between our two utilities.

The FPSC encourages electric utilities to agree on service area boundaries, subject to its approval, to avoid range wars and the uneconomic duplication of electric facilities. Our discussions shall be deemed to be preliminary to and subject to FPSC approval and no agreement or understanding between WFEC and GPC shall be valid or binding until approved by the FPSC. We look forward to working with GPC to develop a resolution for submission to the FPSC.

Sincerely,

Gary F. Clark

1,7Ch

Vice President, Member Services

/bma

XC.

John H. Haswell Frank Bondurant William S. Rimes Bill Willingham Gang Smith Russell Dunaway Susie Johnson 3/14/01

(A composite of 2 pages)

OFFICE MEMORANDUM

ALABAMA ELECTRIC COOPERATIVE, INC. Andalusia. Alabama

DATE:

March 19, 2001

FROM:

Damon Morgan

TO

WFEC/Enron/FGT file

Subject:

3/19/01 conference call

This morning a conference call was initiated by Enron (Mark Knippa, Chris Hubbard, Joe Memec?) with AEC (Damon Morgan, Art Brunson) and West Florida EC (Bill Rimes, Gary Clark, Russell Dunaway, and Mickey Woodam).

- 1. The Enron folks wanted to know why West Florida was upset over the Enron/Gulf Power arranagment at station 13a. We explained that this was a territorial issue between West Florida and Gulf Power, and West Florida felt that they must protect their service territory.
- 2. The Enron team contended that, they had called West Florida two years ago to discuss this load but West Florida never showed interest. We challenged Enron to provide names, phone numbers or any documentation of this call. They could not.
- 3. Enron further stated that they had provided "load profile" information to Jim Brook and they never received a subsequent proposal. We discussed how limited this information was, and how we repeatedly asked for additional information by letter, but never received anything back from Enron.
- 4. A great deal of the discussion rehashed points #2 and #3 above but to no ones satisfaction.
- 5. Russell pointed out that we had sent a proposal to Enron in 1996 for serving this load so they should have known that we would be interested in it. The Enron group did not seem to be aware of this.
- 6. They stated that they did not send out an RFP for bids to serve this load. They looked at records showing who served the county. These records revealed that both West Florida and Gulf Power provided service. They then locked at the lines in the area and decided that Gulf Power should be the ones they should talk to. Enron contends that they did not court Gulf Power for serving this load, and never purposely intended to leave West Florida out. However, their deal is now signed with Gulf Power and they are going forward with that arrangement.

- 7. They stated that they had forwarded money to Gulf Power in October to begin r-o-w acquisition activities. I asked if they were paying aid-in-construction charges to Gulf. Enron stated that they were being served by Gulf's PX tariff and suggested that there was no aid-in-construction in addition to the standard tariff.
- 8. I said that WFEC hoped to one day have Enron as a customer at station 13a, and that WFEC fully expects that once the PSC rules on this issue, Enron will be their customer. We do not want to stress our relationship with this territorial problem, however, West Florida has no choice. Territorial encroachment by Gulf will continue until West Florida makes a stand. West Florida has decided that this is where they must make that stand. We continued to press for information on the load so that we can develop our own cost to serve and rates so that when/if the PSC awards the load to us, delays will be minimized. Enron's response was that they had made their deal with Gulf Power and were proceeding.
- 9. Finally, the Enron folks stated "Enron had better not be harmed by any action on West Florida's part". We stated that we thought that we could serve their load in the same manner that Gulf would, from the 230 kv system via the Southern Company Open Access Tariff. They then asked about the rate for service. We said that we don't know about the rate, because we don't know enough about the load yet to know what kind of rate we can offer. They suggested that if the PSC awards service to West Florida, "Enron will not tolerate any harm of any kind". We said that we hoped this would not be the case, but could not make any guarantees at this point because we don't know what our cost of service would be to serve the load until they provide the data we have requested. They then stated "West Florida and AEC had better count all of their costs before deciding to pursue this course of action any further". We asked if this was a threat. They said take for whatever you want it to be. End of call

(A composite of 5 pages)

Gary Clark

From:

Jim Brook <jimbrook@powersouth.com>

To:

<gclark@wfeca.net>

Sent: Attach: Wednesday, December 06, 2000 12:26 PM Jim Brook (E-mail).vcf; Jim Brook (E-mail).vcf

Subject:

FW: Summary of Project Status per FGTC/Enron, Hinson's Crossroads, Caryville Florida

Jim Brook

Vice President

Marketing, Communication, Information Systems

The Alabama Electric Cooperative Member System

PO Box 550

Andalusia, Alabama 36420

334.427.3267

334.399.2444

Alternate E-mail: jimbrook@alaweb.com

----Original Message----

From: Jim Brook

Sent: Wednesday, December 06, 2000 10:04 AM

To: 'Gary Clark (E-mail)'

Cc: 'William S. Rimes (E-mail)'; Gary Smith

Subject: Summary of Project Status per FGTC/Enron; Hinson's Crossroads.

Caryville Florida

Sensitivity: Confidential

According to Frank DiMont, FGTC/Enron, Hinson's Crossroads is referred to as "Station 13" and is slated for upgrade to be completed at the end of 2001. The plan is to install electric pumping at that station. The primary load will consist of two (2) 12,000 h.p. motors with a "capacity factor" of 1.0. According to Mr. DiMont Gulf Power Company would serve the facility. DiMont indicated that FGTC would buy energy from Enron Capital & Trade Resources. DiMont provided Mark Knippa as contact for Enron C&TR. I placed a subsequent voice mail with Knippa.

Jim Brook

Vice President

Marketing, Communication, Information Systems

The Alabama Electric Cooperative Member System

PO Box 550

Andalusia, Alabama 36420

334.427.3267

334.399.2444

Alternate E-mail: jimbrook@alaweb.com

Gary Clark

From:

Jim Brook <jimbrook@powersouth.com>

To: Cc: Smith <Gary.Smith@powersouth.com>

Sent:

Thursday, December 07, 2000 4:50 PM

Attach: Subject: pic24355.pcx FW: FGT-13

John Gordon, compressor services group reports to Mark Knippa

No formal RFP to his knowledge 21,000 HP Electrified Compression 85% estimated annual load factor

Gas Supply will serve power plant load downstream

20 year deal; will pay a premium for some certainty on rates

stated that Enron knows "retail rates are currently below wholesale"

Commercial date, April 2002

Far along with Gulf Power Company since they were the only utility with a regional presence

* Mark Knippa has since left a voice mail

* See monthly load factors below

jimbrook@powersouth.com <mailto:jimbrook@powersouth.com>

Jim Brook

Vice President

Marketing, Communication, Information Systems

The Alabama Electric Cooperative Member System

PO Box 550

Andalusia, Alabama 36420

334.427.3267

334.399.2444

Alternate E-mail: jimbrook@alaweb.com <mailto:jimbrook@alaweb.com>

----Original Message----

From: John.B.Gordon@enron.com [mailto:John.B.Gordon@enron.com]

Sent: Thursday, December 07, 2000 3:40 PM

To: jimbrook@powersouth.com

Subject: FGT-13

Jim:

Here is the minimum load factor information:

 $21,000 \text{ HP} = \sim 16.5 \text{MW}$ (Assuming 95.1% efficiency)

(Embedded image moved to file: pic24355.pcx)

We do not know the names of the plants that this pipe will serve - I think they are new plants that haven't been built yet. Sorry I can't provide more information.

Time is of the essence, Jim. If we could have some hint at what you might propose by the end of this week, that would really tell us if there might be an opportunity.

Thanks,

John

January	1	57%
February	2	57%
March	3	57%
April	4	76%
May	5	86%
June	6	95%
July	7	95%
August	8	95%
September	9	86%
O cto ber	10	71%
November	11	57%
December	12	57%
Average		74 1%

(A composite of 2 pages)

DESCRIPTION OF HINSON CROSSROADS COMM.....

The rural community of Hinson Crossroads is located in the extreme western edge of Washington County, Florida. It is situated at the intersection of paved county roads 280 and 284. Primary access to the community, by ground transportation, can be gained from the east on County Road 280 and from the south west on County Road 284. In addition, various county dirt roads traverse the area including River Road which runs west and connects the community with the Choctawhatchee River; the distance being approximately two miles. A boat landing/launch is located at the end of River Road where it intersects with the river. The mileage distances to the surrounding towns are as follows: Vernon nine miles, Bonifay 12 miles, Caryville 10 miles and Chipley 18 miles. Approximately 200 residents live in the community. Most of the dwellings occupied by these residents are either of wood frame or block construction. There are several mobile homes in the area as well.

The community has an active volunteer fire department staffed by 13 individuals located on County Road 284. A two bay metal building houses a tanker truck, brush truck, and a pumper. A support vehicle for carrying fire personnel is kept at the location. The building sits on approximately 3 acres.

Plans are underway to construct a new fire department facility on County Road 280. The split level building located on 1 ½ acres of land will have a double bay with an office, kitchen, meeting room and equipment room.

There are very few commercial and industrial facilities. There is an active fishing bait

shop on County Road 284. No other active retail stores exist. Three active Protestant Churches are located on County Road 284.

Florida Gas Transmission Company operates a natural gas facility located on County Road 284 called the Caryville Compressor Station. The facility is situated on several acres of land with Burns Lake Road (a dirt road) bordering the property on the northwest side and County Road 284 fronting the property on the east side. Chain link and bobbed wire fencing surrounds the property on all sides. The facility has been in operation approximately 45 years. Its primary function is to help pump natural gas on the Florida gas pipeline system to points throughout the state. Several buildings of metal construction are on the site with paved drives and parking areas around them. This facility operates 24 hours per day, seven days a week. West Florida Electric provides electric service. The Cooperative has a three phase line located in the front of the property adjacent to County Road 284 and another three phase line adjacent to Burns Lake Road on the northwest side of the property. Florida Gas plans on adding more pumping equipment and infrastructure to the site in the near future. This addition will require the construction of an electric substation dedicated for the facility.

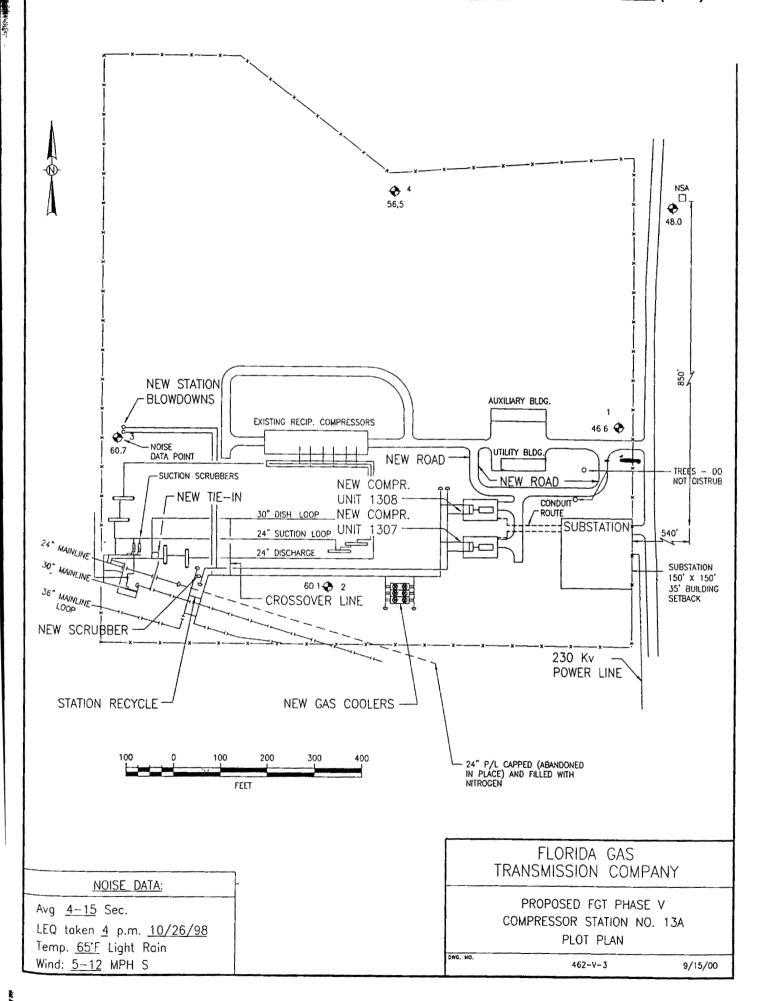


Exhibit ____ (GC-6)


(A composite of 21 pages)














































380-27597

WASHINGTON COUNTY ABSTRACT, has made a search of the Public Records of Washington County, Florida from the date of January 18,1941 to the date of this search on the following described property.

The S 1/2 of the NW 1/4 of the SE 1/4 of Section 9, Township 3 North, Range 16 West, Less that part lying and being East o the Caryville and Shell Landing road and all that part lying North of a greaded road running West from Caryville Road to Yates Mill Creek, which road intersects Caryville Road at a point approx 1095.7 feet Northerly from the SE corner of the N 1/2 of SW 1/4 of SE 1/4 Section 9, Township 3 North, Range 16 West. and

The N 1/2 of the SW 1/4 of SE 1/4 of Section 9, Township 3 North, Range 6 West.

and from said search we find the following.

```
Warranty Deed filed in Deed Book 69 page 188
Warranty Deed filed in Deed Book 67 page 44
Warranty Deed filed in Deed Book 69 page 195
Warranty Deed filed in Deed Book 72 page 178
Warranty Deed filed in Deed Book 71 page
Warranty Deed filed in Deed Book 77 page 193
Warranty Deed filed in Deed Book 76 page 216
Warranty Deed filed in Deed Book 105page 159
Warranty Deed filed in Deed Book 100page 270
Warranty Deed filed in Deed Book 70 page 581
Warranty Deed filed in Deed Book 97 page 341
Warranty Deed filed in Deed Book 107page 79
Warranty Deed filed in Deed Book 116 page 77
              filed in Deed Book 118page 617-A
Opiton
              filed in Deed Book 119page 559
Extension
Warranty Deed filed in Deed Book 121page 332
              filed in Deed Book
                                    9page 617
Warranty Deed filed in Deed Book 69 page 54
Warranty Deed filed in Deed Book 70 page 581
Warranty Deed filed in Deed Book 97 page 341
Warranty Deed filed in Deed Book 111page 379
Easement Grant filed Deed Book 111page 509
              filed in Deed Book 118page 621
Warranty Deed filed in Deed Book 122 page 45
              filed in OR Book
Deed
                                    9page 407
QCD
              filed in Deed Book 123page 530
Deed
              filed in OR Book
                                    9page 194
```

Taxes for the years 1999 and prior years appear paid.

Taxes for the year 2000 are assessed to Florida Gas Transmission Co

Described as, S 1/2 of NW 1/4 of SE 1/4, S of Yates Mill Pond Rd
and West of Caryvillle Rd and the N 1/2 of SW 1/4 of SE 1/4 Section 9

Township 3 North, Range 16 West and are marked paid in the amount of
\$7,209.55 with assessed value of \$387,987.00 parcel I.D.# 5530-1

This information is furnished to the requestor as a search and is not to be construed as a legal opinion or opinion of title. Requestor hereby acknowledges that by acceptance and use of this search that the liability assumed by Washington County Abstract is limited to the amount paid for same.

Dated: July 6,2001 @ 8: 00 AM

Washington County Abstract 1343 Brickyard Rd. Chipley, Fl., 32428

Mary Sue McCall Vice-President

Ň

WASHINGTON COUNTY ABSTRACT CO. CHIPLEY, FLORIDA

Abstract	of	

37268

Bullard-McKenzie Turpen- tine Company, a corpor- ation	3. Consideration, \$ 10.00 and other val. cons. 4. Execution Fegular (a) Signed Sullard-McKenzie Turpentine Company by A. F. Bullard Pres. Attests W.L. (b) Sealed Yes/Stinson, Secretary
То	(c) No. of Witnesses 5. Date of Acknowledgment (a) Identity of Grantor (b) Before What Officer Acknowledged County Walton (c) Official Seal (d) Separate Examination
Prine Incorporated	7. What Statutory Words Used
Grantee	8 Words of Conveyance grant, bargain, sell, alien, remise, release, convey and contirm 9. Date of Filing 59 188 10. Recorded in Deed Book 69 Page for County. 11. Does the Deed contain any special limitations, provisions or restrictions? 12. Words of limitation (Quote fully prior to June 3, 1903)
•	Description of Property

...all that certain parcel of land lying and being in the County of Washington and State of Florida, more particularly described as follows:

Sec. Tp. W. Rge.

16

MV4 of SE4

9 3

. and other lands

Grantee assumes payment of all taxes imposed upon; said lands for the year 1941 and subsequent years

1

		PAGE	
WASHINGTON	COUNTY	ABSTRACT CO.	

CHIPLEY, FLORIDA

Abstract of

35903

W. M. Prine, Jr. and Mae Tullos Prine, man and wife (b) Sealedyes.... (c) No. of Witnesses2 Grantor Public County Bolmes State Fla. To 6. Separate Examination J. N. Lea 8. Words of Conveyancegrant, bargain, soll..... 9. Date of Filing March 22.

10. Recorded in Deed Book 7. Page for Washington County.

11. Does the Deed contain any special limitations, provisions or Grantee restrictions? Words of limitation (Quote fully prior to June 3, 1903)

Description of Property

....the following described real estate, situate, lying and being in County of Washington, State of Florida, to wit:

Et of NWt of SEt of Section 9, township 3 north range 16 west, Washington County, Florida, containing 20 acres more or less.

PA	GE.	 	
	~~.,	 	

CHIPLEY, FLORIDA

37272

Abstract of _____

Prine, Incorporated, a corporation	1. Kind of Conveyance Warranty Deed 2. Date of Conveyance June 23, 1911 3. Consideration, \$1.00 and other val. cons. 4. Execution regular [a] Signed Prine Incorporated by W.K. Prine, Jr. Prine, Sec.
Grantor	(b) Sealed Yes (c) No. of Witnesses Z June 23, 1941 5. Date of Acknowledgment June 23, 1941 (a) Identity of Grantor Yes
To J. N. Lee	(b) Before What Officer Acknowledged Notary Public County Holmes State Fla. (c) Official Seal Yes 6. Separate Examination 7. What Statutory Words Used
Grantee	8 Words of Conveyance grant bargain sell alien remise release convey and confirm 9. Date of Filing June 23.10/11 10. Recorded in Deed Book Page 105 for County. 11. Does the Deed contain any special limitations, provisions or restrictions? 12. Words of limitation (Quote fully prior to June 3, 1903)

Description of Property

....all of the following described land lying and being in the County of Washington, State of Florida, to wit:

E2 of NW2 of SE2 of Section 9, township 3 north range 16 west

4

PAGE
A 4 1 C 4 2 C C C C C C C C C C C C C C C C C

CHIPLEY, FLORIDA

Abstract of	
AANDUL ACTUUL	

38832

	1. Kind of Conveyance Warranty Deed 2. Date of Conveyance Oct. 9 1043 3. Consideration, \$ 10.00 and other vel. cons.
W. L. Shiver and wife,	2. Date of Conveyance Uct. 9, 1943
Lutie Shiver	3. Consideration, \$ 10.00 and other vel. cons.
,	(a) Signed Shiver
,	Lucio X her mark Shiver
	(b) Sealed
Grantor	(c) No. of Witnesses
	(c) No. of Witnesses 6ct. 9. 1943
	(a) Identity of Grantor
	(b) Before What Officer Acknowledged Motary
${f To}$	State Fla.
	(c) Official Seal
	6. Separate Examination
J. L. McGlaun	6. Separate Examination
	8. Words of Conveyance granted bargained and
	9. Date of Filing
	10. Recorded in Deed Book 72 Page 178
Grantee	for washington County.
	11. Does the Deed contain any special limitations, provisions or
	restrictions?
	12. Words of limitation (Quote fully prior to June 3, 1903)

Description of Property

...the following described land situated, lying and being in the County of Washington, State of Florida, to with

 $N_{\rm R}^1$ of SEt of Section 9, township 3 North Range 16 West,

and atheritation

3

PA	GE

CHIPLEY, FLORIDA

Abstract of		_
-------------	--	---

38088

Longleaf Pine Company, a corporation. being the successor and owner of Prine, Inc., a Florida Corporation Grantor

To

J. N. Lee and W. D. Lee

Grantee

1.	Kind of Conveyance marranty Deed
2.	Date of Conveyance Aug. 5, 1913
3.	Kind of Conveyance Aug. 5. 1913 Date of Conveyance Aug. 5. 1913 Consideration, \$ 1.00 and other val. cons. Execution regular (a) Signed The Longical Fine Company, a Corpation by A. W. Barth, Pres. By J.A.Smith, V.P.
4.	Execution regular
	(a) Signed The Longleaf Fine Company, a Corp-
or	ation by A. ". Barth, Pres. By J.A. Smith. V. P.
	(b) Sealed Yes (c) No. of Witnesses 2
	(c) No. of Witnesses2
5.	Date of Acknowledgment Aug. 20, 1913
	(a) Identity of Grantor
	(b) Before What Officer Acknowledged
	Public County Jofferson State Ala.
	(c) Official Seal
6.	Separate Examination
7.	What Statutory Words Used
8.	Words of Conveyance grant, bargain, selle
	remise, release, convey and confire Date of Filing Aug. 5, 1013 Recorded in Deed Book Page for Washington County.
9.	Date of Filing
10.	Recorded in Deed Book
	for
11.	Does the Deed contain any special limitations, provisions or
	restrictions?
12.	Words of limitation (Quote fully prior to June 3, 1903)
	\$100,000,000,000,000,000,000,000,000,000

Description of Property ,

...that certain parcel of land lying and being in the County of Washington County State of Florida, to wit:

We of NWt of SEt of Section 9, township 3 North Range 16 West and other lands

... The grantees... assums all delinquent taxes of ever nature and kind that may be outstanding against the above described property...

19 (

- 10-2

P	AGE.	 	 •••

CHIPLEY, FLORIDA

Abstract of	
-------------	--

41277

J. N. Lee and wife, Anna Lee

Grantor

То

D. A. Smith

Grantee

1. 2. 3. 4.	Kind of Conveyance Date of Conveyance Consideration, \$ 100 and other val. cons. Execution Togular (a) Signed Warranty Deed Jan. 13, 1913 Lee Anna Lee
5.	(b) Sealed (c) No. of Witnesses 2 1943 1943 (c) Libertity of Cranton Ves
6. 7.	(b) Before What Officer Acknowledged Clerk Circuit Court County Washington State Flac (c) Official Seal Yes Separate Examination Yes What Statutory Words Used
8. 9.	Words of Conveyance granted bargained and sold Date of Filing May 3, 1915
10.	Recorded in Deed Book Page 123
	Recorded in Deed Book Page 193 for Was hington County.
11,	Does the Deed contain any special limitations, provisions or restrictions?
12.	Words of limitation (Quote fully prior to June 3, 1903)
	,

Description of Property

...the following described land situated, lying and being in the County of Washington, State of Florida, to with

Also all that part of $S_2^{\frac{1}{2}}$ of $NW_2^{\frac{1}{2}}$ of $SE_2^{\frac{1}{2}}$ lying and being East of Caryville and Shell Landing Road all in Section 9_a township 3 north, range 16 west

and other lands

ABSTRACTORS NOTE: Shown for information only.

CHIPLEY, FLORIDA

Abstract of	
-------------	--

40673

J. N. Lee and wife, Annie Lee

Grantor

To

C. S. Porter and wife, Willie Mae Porter

Grantee

1.	Kind of Conveyance MARKADIA DAM
2.	Date of Conveyance Oct 2 1914
3.	Consideration, \$ l.00 and other val. cons.
4.	Execution regular
	(a) Signed Ja Na 100
	Anna Lea
	(b) Sealed Take (c) No. of Witnesses
	(c) No. of Witnesses
5.	
	(a) Identity of Grantor
	(b) Before What Officer Acknowledged
	Public County Washington State Pla
	(c) Official Seal
6.	
7.	What Statutory Words Used
8.	Words of Conveyancegranted bargained and
	sold
9.	Date of Filing May 3. 1945
10.	Recorded in Deed Book
	for Washington County.
11.	
	restrictions?
12,	Words of limitation (Quote fully prior to June 3, 1903)

Wonnanty Dand

Description of Property

...the following described land situate, lying and being in the County of Washington, State of Florida, to wit:

Also all that part of So of NW of SE lying and being East of Caryville Road and Shell Landing Road all in Section 9, Township 3 North Range 16 West

and other lands

ABSTRACTORS NOTE: Shown for information only

DACT	
rage	

CHIPLEY, FLORIDA

Abstract of					
-------------	--	--	--	--	--

57444

W. W. Yohn and wife, Nettie Yohn

Grantor

 T_0

J. N. Lee

Grantee

1.	Kind of Conveyance Warranty Deed Date of Conveyance Oct. 20. 1040 Consideration, \$ 10.00
2.	Date of Conveyance Oct. 20, 1949
3.	Cancideration \$ 10.00
	Consideration, parameters in the constant of t
4.	Execution
•	(a) Signed
l	Execution regular (a) Signed We W. Yohn Nettie Yohn
Į.	(h) Sealed Yes
i	(c) No. of Witnesses
5.	(c) No. of Witnesses 2 Date of Acknowledgment Dec. 13. 1949
	(a) Identity of Grantor
	(b) Refore What Officer Acknowledged NOTETY
ł	(b) Before What Officer Acknowledged
	(c) Official Seal
6,	
7.	What Statutory Words Used

8.	Words of Conveyance granted bargained
	Words of Conveyancegranted bargained and sold
9.	A
10.	Recorded in Deed Book 105 Page For County. Does the Deed contain any special limitations, provisions or
10.	Washington County
	10r County.
11.	2000 mc 2004 commit my specime minimum, pro , minimum
	restrictions?
12.	Words of limitation (Quote fully prior to June 3, 1903)

Description of Property

....the following described land situate, lying and being in the County of Washington, State of Florida, to wit:

Also that part of St of NWt of SEt lying east of Caryville and Shell Landing Road being in Section Nine, township three north, range Sixteen West

and other lands

ABSTRACTORS NOTE: Shown for information only

P	AGE

CHIPLEY, FLORIDA

Abstract of	
-------------	--

55270

W. D. Lee and his wife, Bertha Lee	1. Kind of Conveyance Warranty Deed 2. Date of Conveyance March 3, 1952 3. Consideration, \$ 10.00 and other val. cons. 4. Execution Fegular (a) Signed Bertha Lee
Grantor	(b) Sealed yes (c) No. of Witnesses 2 5. Date of Acknowledgment March 3, 1952
Тo	(a) Identity of Grantor yes (b) Before What Officer Acknowledged Notary Public County Regamble State Fla. (c) Official Seal yes 6. Separate Examination
	7. What Statutory Words Used
J. N. Lee and his wife, Anna Lee	8. Words of Conveyance granted bargained and
	9. Date of Filing July 29,1952 10. Recorded in Deed Book 100 , Page 270 for Washington County.
Grantee	for County. 11. Does the Deed contain any special limitations, provisions or restrictions?
	12. Words of limitation (Quote fully prior to June 3, 1903)

Description of Property

....in an estate by the entirety...the following described land situate, lying and being in the County of Washington, State of Florida, to wit?

We of NW of SEt of Section 9, township 3, Range 16

and other lands

Parties of the first part are conveying to parties of the second part their undivided interest in the above described land by this instrument.

CHIPLEY, FLORIDA

Abstract of	
-------------	--

37977

E. H. Pittman and Terry Mac Pittman, husband and wife

Grantor

To

Merriel D. Barrineau

Grantee

1.	Kind of Conveyance
2.	Date of Conveyance Dec. 8, 1952
3.	Consideration, \$100.00 & other good & val.cons.
4.	Execution regular
1 **	(a) Signed B. H. Pittman
Į	?Terry Mae Pittman
1	(b) Sealed
•	(c) No. of Witnesses
5.	Date of Acknowledgment
l	(a) Identity of Grantor
ł	(b) Before What Officer Acknowledged Kotary
	Public County Escambia State Fla.
ł	(c) Official Seal
6.	Separate Examination
7.	What Statutory Words Used
i ''	77100 0000 0000 0000
8.	Words of Conveyancegrant.adhargainedand
l °.	sold
9.	Date of Filing Oat 20,1953
	Date of Filing
10.	Recorded in Deed Book
•	forWashington County.
11.	Does the Deed contain any special limitations, provisions or
J	restrictions?
12.	Words of limitation (Quote fully prior to June 3, 1903)
1	***************************************
1	

Description of Property

...the following described real estate, situate, lying and being in County of Washington, State of Florida, to wit?

We of SEt less a strip of land lying on the East side of a public road known as Caryville and Hinson Cross Road which road runs North and South across said We of SEt all being in Section 9, Township 3 north range 16 west

and other lands

This property is conveyed subject to an obligation of \$4,250.00 due J. N. Lee as a part of the purchase price of the property hereby conveyed. This property is also conveyed subject to County and State taxes for the year 1952.

CHIPLEY, FLORIDA

Abstract of	
-------------	--

53318

Merriel D. Barrineau and wife, Dorothy	1. Kind of Conveyance Warranty Dead 2. Date of Conveyance Feb. 9, 1954 3. Consideration, \$ 10.00 and other wal. cons. 4. Execution regular (a) Signed Marriel D. Barrineau Dorothy A. Berrineau
Grantor To	(b) Sealed
Aaron A. Duke and wife, Teresa Duke Grantee	8. Words of Conveyance granted, bargained and aold 9. Date of Filing April 20, 1954 10. Recorded in Deed Book 97 Page 341 11. Does the Deed contain any special limitations, provisions or restrictions? 12. Words of limitation (Quote fully prior to June 3, 1903)

Description of Property

...the following described land, situate, lying and being in the County of Washington, State of Florida, to wit:

Wa of SEA less a strip of land lying on the East side of a public road known as Caryville and Hinson Cross Roads road which road runs north and South across said West half of Southeast quarter (Wa of SEA) all being in Section 9, township 3 north range 16 west

and other lands

P	AGE.	 	

WASHINGTON COUNTY ABSTRACT CO. CHIPLEY, FLORIDA

Abstract	of	
----------	----	--

57923

	1. Kind of Conveyance
Aaron A. Duke and wife	2. Date of Conveyance April 17, 1956
Teresa Duko	3. Consideration, \$10.00andothervalcons
	4. Executionreguler
	(a) Signed Aaron A. Duka
,	
	Torese Duke
<u>.</u>	(b) Sealed
Grantor	(c) No. of Witnesses
	5. Date of Acknowledgment April 17. 1956
	(a) Identity of Grantor
	(b) Before What Officer Acknowledged Glark Cimoni
То	Court County Washington State Fla.
20	(c) Official Seal
A TO 17 - 7 - 1 - 1 - 1 - 1 - 1 - 1	
A. E. Velvick and wife,	7. What Statutory Words Used
Virginia L. Velvick	
	8. Words of Conveyance STANTED hargained and
	sold 9. Date of Filing April 17, 1956
	9. Date of Filing APT11 17. 1956
	10. Recorded in Deed Book
Grantee	for
	11. Does the Deed contain any special limitations, provisions or
	restrictions?
	12. Words of limitation (Quote fully prior to June 3, 1903)
	I we are not an interest to the first of a content of the content

Description of Property

....the following described land, situate, lying and being in the County of Washington, State of Florida, to wit:

NW1 of SE1 of Section 9, Township 3 North, Range 16 West

and other lands

:

PAGE	
PAGE	•

WASHINGTON COUNTY ABSTRACT CO. CHIPLEY, FLORIDA

A 2 1 - 1-		
Abstract	OI	

60432

A. E. Velvick and his wife, Virginia L, Velvick

Grantor

To

Norman C. Sleezer, Jr. and his wife, Margaret Sleezer

Grantee

1.	Kind of Conveyance Warranty Deed Date of Conveyance April 10, 1959 Consideration, \$. 10,00 and other val. cons.
2	Date of Conveyance April 10, 1959
2.	Consideration & 10.00 and other val. cons.
٥.	Execution regular
4.	(a) Signed Arthur E. Velvick:
	(a) Signed Virginia L. Velvick
	(b) Sealed
	(b) Sealed
5.	AN- 10 10E0
	(a) Identity of Grantor
	(b) Before What Officer Acknowledged
	Public County TEXACTOR State Fig.
	(c) Official Seal 788 Holmes Separate Examination What Statutory Words Used
c	Comments Examination
n e i	Separate maintainer Words Hand
T.	what Statutory words used
_	were to A. C. and the second s
8.	Words of Conveyancegranted bargained and
	sold
9,	Date of FilingApr11 10 1959
10.	Recorded in Deed Book
	for
11.	Does the Deed contain any special limitations, provisions or
	restrictions?
12.	Words of limitation (Quote fully prior to June 3, 1903)
	11 02 000 02 22000000000000000000000000
	,

Description of Property

....the following described land, situate, lying and being in the County of Washington, State of Florida, to wit:

NW of SEt of Section 9, township 3 north range 16 west

and other land

P	A	G	E.		 				
•	* *	u	وفنط	***	 	****	•	••••	٠

CHIPLEY, FLORIDA

Abstract of

61262

Norman C. Sleezer, Jr. and his wife, Margaret G. Sleezer

Grantor

To

Houston Texas Gas & Oil Corp.

Grantee

_	Option to Purchase
1.	KING OF Conveyance
2.	Date of Conveyance
3.	Consideration, \$ 1550,000 and an additional sum
4.	Date of Conveyance 1350.00 and an additional sum Consideration, \$ 1350.00 and an additional sum Execution regular/ of \$0.650.00
	(a) Signed Norman C. Sleezer. Jr.
	(a) Signed Norman C. Sleezer. Jr. Hargaret C. Sleezer
	(b) Spaled 705
	(c) No. of Witnesses
5.	Date of Acknowledgment Ray 25 1900
٠.	(a) Identity of Granton yes
	(b) Refere What Officer Acknowledged Notary
	(c) No. of Witnesses Date of Acknowledgment (a) Identity of Grantor (b) Pafers What Officer Acknowledged County County State County Co
	(a) Official Carl
_	Separate Examination
6.	Separate Examination
7.	· · · · · · · · · · · · · · · · · · ·
_	Words of Conveyance agree and bind themselve
8.	Words of Conveyance
	71112 2 1001
9.	Date of Filing
10.	Date of Filing June 2, 1960 Recorded in Deed Book 118 Page 617-A for Washington County.
	for County.
11.	Does the Deed contain any special limitations, provisions or
	restrictions?
12.	Words of limitation (Quote fully prior to June 3, 1903)
	- • • • • • • • • • • • • • • • • • • •

Description of Property

section 0, township 3 north range 16 west, Washington County, Fla. less all that part of the above described land lying north of the graded road, known as the Burns Lake Road, eternal easement of access to be issued to party of the first part by party of the second part for use of graded road known as Burns Lake road. This option included but is not limited to, all existing improvements on this property and a parcel of land containing approximately 7½ acres more or less in the SE corner of the NW1 of SE4 of Sec. 9, township 3 north range west as presently staked which is under contract to purchase by George Sentman who has executed an option to Norman Sleezer and Margaret Sleezer as of this date. Norman Sleezer Jr. and his wife, Margaret Sleezer agree herewith to so execise this option and cancel agreement for sale to Sentman upon parties of the second parts execution of this option as described above.

... the purchase money must be paid on or before the 24th day of November 1960, or this option shall become void....

┰	۸.	\sim	777		
\mathbf{r}	А	1 -	E		

CHIPLEY, FLORIDA

Abstract of	·
-------------	---

61603

Norman C. Sleezer, Jr. and Margaret G. Sleezer his wife	1. Kind of Conveyance Ratension of Option 2. Date of Conveyance Nov. 4 1960 3. Consideration, \$ 3.150.00 4. Execution regular (a) Signed Norman C. Sleezer, Jr.
Grantor	(a) Signed Norman C. Sleezer Jr. Margaret G. Sleezer (b) Sealed Yes (c) No. of Witnesses Z 5. Date of Acknowledgment Nov. 4. 9.1960 (a) Identity of Grantor Yes (b) Before What Officer Acknowledged Notary Public County Pinellas State Fla.
To Houston Gas and Oil Corporation	(c) Official Seal
Grantee	9. Date of Filing Nov. 12. 1960 10. Recorded in Deed Book 119 County. 11. Does the Deed contain any special limitations, provisions or restrictions? 12. Words of limitation (Quote fully prior to June 3, 1903)

Description of Property

c..That we, Norman C. Sleezer Jr. and Margaret G. Sleezer, his wife, do give and grant to the optionee and its assigns an extension to and including May 24, 1961 of that certain Option heretofore given by the optioners to the optionee dated May 25, 1960, subject to the same terms and conditions as contained in said Option

o: <u>Texas</u> Gas & Oil Corp.

Made this

10th

June

A. D. 19 61

Between

NORMAN C. SLEEZER, JR. and MARGARET G. SLEEZER, his wife,

of the County of Weshington party of the first part, and

in the State of

HOUSTON TEXAS GAS AND OIL CORPORATION

of the County of Pinelles party of the second part,

in the State of Plorida

Witnesseth, that the said party of the first part, for and in consideration of the sum of TEN AND NO/100 Dollars, to him in hand paid by the said party of the second part, the receipt whereof is hereby acknowledged, has granted, bargained and sold to the said party of the second part forever, the following described land, situate, lying and being in the County of State of Florida, to wit:

The South one-half (S1) of the Northwest one quarter (NW1) of the Southeast one-quarter (SER), less the following: (1) All that part lying and being East of the Caryville and Shell Landing Road and (2) All that part lying North of a graded road running West from Caryville Road to Yates Mill Greek, which road intersects Caryville Road at a point approximately 1995.7 feat Northerly from the Southeast corner of the North one-half (N2) of the Southwest one-quarter (SW1) of the Southeast one-quarter (SW1) of the Southeast one-quarter (SW1).











And the said party of the first part does hereby fully warrant the title to said land, and will defend the same against the lawful claims of all persons whomsoever.

In Witness Whereof, the said party of the first part has hereunto set his hand and seal the day and year first above written.

ned, Scaled and Delivered in Our Presence:

State of Florida, County of ... WASHINGTON

I HEREBY CERTIFY. That on afficer duly authorized to administ I HEREBY CERTIFY. That on this day personally appeared before me officer duly authorized to administer onths and take acknowledgments.

Norman C. Sleezer, Ir and wife Margaret G. Sleezer to me well known and known to me to be the individual described in and executed the foregoing deed, and they acknowledged before me executed the same freely and voluntarily for the purposes therein expressionly of Washington and State of Florida, this 10th day day of June , A. D. 19 61 My Commission Expires 2/8/64

and a server like sound concerns like of State for a 100 section 2500 and 100 section 2500 an

DOCOMENTARY STAMPS STATE FEDERAL STATE HOAD DEPARTMENT OF FLORIDA DIVISION OF RIGHTS OF WAY DESCRIPTION APPROVED MAY_22 1963 BY S.C.



ļ: ·


TO JIAVE AND TO HOLD THE SAME, together with all and singular the appurtenances thereto be longing or in anywive incident or appertaining forever, and the said partials. of the first part dual bringly only warrant the title to said had and will defend the same against the lowful claims of all percentricity of warrant the title to said had and will defend the same against the lowful claims of all percentricity warrant the title to said had and will defend the same against the lowful claims of all percentricity warrant to the presence of the title of the presence of the

المراجعة الم	
No. 37/55V	Grantor Bulland. mc Kenzie Jun-
Book 69 Page 54	pentine company
Kind of Conveyance W. R.	
Date Oct _ 1939	Grantee 1. 11. dec
Consideration, \$10.00	
Execution Alg. (a) Signed Pance	
as mantors,	Words of Conveyance granted targained
(b) Sealed (c) No. Witnesses	wold, acceled, remined, relined
Acknowledged before 22. 9	conveyed of confirmed.
County Walton State Horida.	Special Limitations, Provisions or Restrictions
(a) Identity of Grantor	
(b) Date	Habendum (Prior to June 3, 1903)
Separate Examination	
Statutory Words Used	
	Date of Filing an. 15, 1941
DESCRIPTION: In Washington con	inter theredow
Southwest on	
SELL O Quarter of De	makip three (3) Horth, Range
4) Section Hine (9) 200	muchin - 1 C (2) W - 1 16
Science (16)	Three (3) Houth, Range
" West, contain	cua sort. (40)
or leas.	ing forty (40) acres, more

A 15th week a right mark in 15th mark desired at the comment	
No. 37977 Page 581 - 582	Grantor E. H. Pittman and Torry Mac Pittman husband and wife,
Kind of Conveyance Warranty Deed	
Date December 8, 1952	Grantee Forriel D. Parrineau
Consideration, \$100.00 and other val. cons	
Execution regular (a) Signed same as	
grantors	Words of Conveyance granted, bargained and
(b) Sealed yes (c) No. Witnesses 2	sold
* * * * * * * * * * * * * * * * * * * *	
	Special Limitations, Provisions or Restrictions
-	
	Hehendum (Prior to June 3, 1903)
•	
Statutory words Used	Detect Filing October 20, 1953
	Date of Linds 200001
Consideration, \$100.00 and other val. cons Execution regular (a) Signed same as	Words of Conveyance <u>Pranted</u> , bargained and sol


DESCRIPTION: the following described real estate, situate, lying and being in County of Washington, State of Florida to; wit:

SW2 of NW2 and SW2 of NE2 and NE2 of SW2 and W2 of SE2 LESS a strip of land lying on the East side of a poblic road known as Caryville and Hinson Cross Road: Road which road runs North and South across sand W2 of SE2, all being in Section 9, Township 3 North, Range 16 West. This property is conveyed subject to an obligation of \$4,250.00 due J.N.Lee as a part of the purchase price of the porper hereby conveyed, This property is also conveyed subject to County and State taxe for the year 1952.



Anna cont.	i
No. 53318 Book 97 Page 341	Grantor Merriel D. Barrineau and wife
Kind of Conveyance W. D.	
Date February 9, 1954	Grantee Aaron A. Duke and wife,
Consideration, \$ 10.00 & other val cons	Teresa Duke
Execution regular (a) Signed same	
as grantors	_ Words of Conveyance granted, bargained
(b) Sealed yes (c) No. Witnesses 2	and sold
Acknowledged before Notary Public	
County Escambia State Fla	_ Special Limitations, Provisions or Restrictions
(a) Identity of Grantor	no
(b) Date Feb. 12, 1954 (c) Seal yes	Hebendum (Prior to June 3, 1903)
Separate Examination	
Statutory Words Used	
	Date of Filing April 20, 1954
,	


DESCRIPTION:the following described land, situate, lying and being in WashingtonCounty, Florida, towit: SE2 of NW2 and SW2 of NE2 and NE2 of SW2 and W2 of SE2 less a strip of land lying on the East side of a public road known as Caryville and Hinson Cross Roads Road which road runs North and South across said West half of SE2 all being in Section 9, Township 3 North, Range 16 West.



No. 59184 V	Grantor Aaron A. Duke and wife,
Pools 111 Page 379	Teresa Duke
Kind of Conveyance Warranty Deed Date April 17k 1956 Consideration, \$1.00 and val. cons. Execution regular (a) Signed same as	Grantee J. N. Lee
Execution regular (a) Signed stand as	Words of Conveyance grant, bargain, sell and convey
(b) Sealed yes (c) No. Witnesses 2 Acknowledged before Notary Public County Washington State Fla.	Special Limitations, Provisions or Restrictions
(a) Identity of Grantor yes (b) Date April 17,1956 (c) Seal yes Separate Examination	Hebendum (Prior to June 3, 1903)
Statutory Words Used	Date of Filing October 18, 1957

DESCRIPTION:.. the following described real estate, situate, lying and being in County of Washington, State of Florida, to-wit:

South West quarter of South East quarter (SW of SR) Section nine (9) Township Three (3) north, Range sixteen 16 west containing forty (40) acres, more or less



59250

J. N. Lee and Anna Lee

Grantor

 \mathbf{To}

Houston Texas Gas and Cil Corporation, a Delaware corporation

Grantee

1.	Kind of Conveyance Basement Grant
2.	Date of Conveyance Oct. 18,1957
3.	Consideration, \$.5.00and\$1.00perlinealrod
4.	Execution regular
	(a) Signed J. N. Lea
	Anna Loe
	(b) Sealed
	(c) No. of Witnesses2
5.	Date of Acknowledgment Oct 18 1957
	(a) Identity of Grantor
	(b) Before What Officer AcknowledgedNotary
	Public County Washington State Fia.
	(c) Official Seal
6.	Separate Examination
7.	What Statutory Words Used
•	
8.	Words of Conveyance grant and convey
9.	Date of Filing
10.	Recorded in Deed Book
	for
11.	Does the Deed contain any special limitations, provisions or
	restrictions?
12.	Words of limitation (Quote fully prior to June 3, 1903)
	The second secon

The state of the s

Description of Property

.. through and across the following described lands of which the Grantor warrants they are the owners in fee simple, situated in Washington County, State of Florida, to wit:

SW2 of SE2 of Sec. 9, Twp. 3 North Range 16 West \$152.00 as damages in full will be paid to the Grantor

ŧ.

OPTION TO PURCHASE Compressor Site #13
STATE OF FLORIDA) SS.
COUNTY OF CERTAL AND STATE OF THE STATE OF T
This writing, between Anna Lee and Iris and Amos Northington and
eress hand Harowi Duke and Ernestine Bush the First Part, and Gas and Gas
corporation C.S. Huston, Toxas of the Second Part
WITNESSETH:
That for and in consideration of the sum of
불성 경기 생물 사는 경기 모양 보장 사람 생물은 사람이 가지 않는 것 같아 하나 있다. 그렇다
Myor SW y or SEL, sect i Township 3 11 Rge. 16 W.
PIO CALLED A
This option shall become null and void, in the sole discretion of the Party of the second Part in the event that during the life of this option, any governmental unit, agency, authority, state or federal, municipal or county, should exercise, or attempt to exercise, suthority as a zoning agency with the result that the subject property is zones or rezoned, will, as a result of such attempted exercise of such power by said governmental unit, gency or authority, be zoned or rezoned so as to be unusable to any extent or degree for the event of this option becoming null and void in the manner aforesaid in this parather, in such event, the Party of the Second Part is to receive back from the Parties with the First Part all monies paid unto the said Parties of the First Part and the respective deall further liabilities arising hereunder
The Parties of the first Part jointly and severally convenant that they will execute deliver to the Party of the Second Part all instruments necessary to effect a transfer can part all instruments necessary to effect a transfer cond Part.
Time is of the essence of this contract, and should the Party of the Second Part, or me party or parties designated by the Party of the Second Part, decide to exercise this tion to buy, the purchase money must be paid on or before the Asymptotic day of 1) 10 100 100 100 100 100 100 100 100 1
This instrument shall be binding on the parties hereto, their heirs, successors and signs, as the case may be
IN WITNESS WHEREOF, the Parties of the First Part have hereunto signed their names and fixed their seals, this day of 1, 195
gned, sealed and
Livered in the (L.S.
Mart Work the hallman Chillington (L.S.

(L.S.)

INDIVIDUAL ACKNOWLEDGMENT

STATE	OF FLORIDA	Commence of the second			
COUNTY	OF WASHINGTON) SS				
1	HEREBY CERTIFY that an	this day is			
aforesa	HEREBY CERTIFY, that on ild and in the County af	oresaid, to take ackr	, an officer :	duly authorized in	the State
, the per	son described in and who		diagram Alfra	// to me known	to be
before	son described in and who me that The axecuted the	ne same.	ing instrume	nt and The acknowle	dged
WE	TNESS my floud and office				
- 3 T		day of		the County and Stat 195	e last
	NOTARY		7		
					Alley E.
	PUBLIC			Notary Public	
My confin	Selyn Experes:				
My	ANY Public, State of Florida of Linga Gommission / Norths April 201 1960 Jed by Allionican Surety Co. of N. Y.				
Boni	ded by Amorican Surety Co. 4 964.				
		CORPORATE ACKNO	It Englyping		
		John Order D. Processor	VEEDGEEN1		
STATE OF	FLORIDA				
COUNTY C) SS				
ΙH	EREBY CERTIFY				
and Coun	EREBY CERTIFY, that on ty aforesoid to take ac	this day, before me,	an officer d	uly authorized in (he State
and the		to me known			
a corpor	ation described in and a	who executed the form	ening inchai		
acknowle	dged before me that beir icers, and with full aut	ng informed of the co	ntents of the	instrument they.	as
of said	icers, and with full aut corporation.	mority, executed the	same volunce	urily for and as th	e act
WIT	NESS my hand and officia	d. on the			
last afor	resaid this	day of	, i	in the County and S	tate
			··	A. D., 195	
			<u>-</u>	Notary Public	
ty commis	sion Expires:				
·-					
	# 6.45				
	2 vel	**************************************			
	Que 1				
	11 4				
	beed 118				
	(0)				
	Loran L. Cool	.)			
	Bright State Control				
	Margolen Laney				
	weller called	T 48 (
	The same to be to				

COMPRESSOR STATION \$13 WASHINGTON COUNTY, PLORIDA

WARRANTY DEED

A,D. 1961, between ANNA LEE, a widow; IRIS WORTHINGTON and ANOS WORTHINGTON, her husband; THERESSA DUKE and AARON A. DUKE, her husband; and ERNESTINE BUSH HORTON and MACK HORTON, her husband, of the County of Washington, and State of Florida, parties of the first part, and HOUSTON TEXAS CAS AND OIL CORPORATION, a corporation existing under the laws of the State of Delsware, having its principal place of business in the County of Pinellap, and State of Florida, party of the second part,

WITNESSETH, that the said parties of the first part, for and in consideration of the sum of TEN AND NO/100 DOLLARS and other good and valuable consideration, to them in hand paid, the receipt whereof is hereby scknowledged, have granted, bargained, sold, sliened, remised, released, enfeoffed, conveyed and confirmed and by these presents do grant, bargain, sell, slien, remise, release, enfeoff, convey and confirm unto the said party of the second part and its successors and assigns forever, all that certain parcel of land lying and being in the County of Washington and State of Florida, more particularly described as Follows;

Ni of SWi of SE; Section 9, Township 3 North, Range 16 West,
TOCETHER with all the tenements, hereditaments and appurtenences,
with every privilege, right, title, interest and estate, dower and right of
dower, reversion, remainder and easement thereto belonging of in anywise;
appercaining:

TO HAVE AND TO HOLD the same in fee simple forever.

And the said parties of the first part do covenant with the said party of the second part they are lawfully seized of the said premises, that they are free of all incumbrance, and that they have good right and lawful suffority to sell the same; and that said parties of the first part doth hereby fully warrant the title to said land, and will defend the same against the lawful claims of all persons whomsoever.







UFLD 122 YAGE 46

IN WITHERS WHEREOF, the said parties of the first part have pareunto set their bands and seals the day and year shows referen

Signed, Scaled and Delivered		Ş
Signed, Sealed and Belivered in our Presence:	llena to	á
Carrie mae Ilane	Anti- Lee	ű
	Bris about his tru	ĝ
MoutWood	Iris Worthington	
	01/4/	
	- mos Miller glo	
是一种的原理的人们的人们的	Amos Worthington	ì
	Theren Wyb.	
	Thereses Duke	
	Ernstia Billaton,	
	Ernestine Bush Horton	
	Meek Harton	i
	Neck Harton	Ż
		Ì
	alen a. Duke	
	是自己的 医多种性 医多种性 医多种性 医多种性 医多种性 医多种性 医多种性 医多种性	ä
		j
STATE OF FLORIDA		d
) S8		
COUNTY OF WASHINGTON		
I hereby certify that on the	his day been	
I hereby certify that on the authorized in the State and County a	his day, before me, an officer duly foressid to take sebson alemant.	
I hereby certify that on the authorized in the State and County a personally appeared ANNA LEE, IRIS W	his day, before me, an officer duly foresmid to take seknowledgments, ORTHINGTON, AMOS WORTHINGTON	
I hereby certify that on the authorized in the State and County a personally appeared ANNA LKE, IRIS WITHERESSA DUKE, ERNESTINE BUSH HORTON be the persons described in and the persons described in the personal described in the	his day, before me, an officer duly foresmid to take acknowledgments, ORTHINGTON, AMOS WORTHINGTON, , and MACK HORTON, to me known to	
I hereby certify that on the authorized in the State and County a personally appeared ANNA LER, IRIS WITHKRESSA DUKE, ERNESTINE BUSH HORTON be the persons described in and who and they acknowledged before me that	his day, before me, an officer duly foresaid to take acknowledgments, ORTHINGTON, AMOS WORTHINGTON, and MACK HORTON, to me known to executed the foregoing instrument,	
the persons described in and who and they acknowledged before me that	, and MACK HOWTON, to me known to executed the foregoing instrument, they executed the name.	
the persons described in and who and they acknowledged before me that	, and MACK HOWTON, to me known to executed the foregoing instrument, they executed the name.	
I hereby certify that on the suthorized in the State and County appeared ANNA LEE. IRIS WITHKESSA DURE, ERNESTINE BUSH HORTON be the persons described in and who and they acknowledged before me that WITNESS my hand and official aforesaid this	, and MACK HOWTON, to me known to executed the foregoing instrument, they executed the name.	
the persons described in and who and they acknowledged before me that	and MACK HORTON, to me known to executed the foregoing instrument, they executed the same. al seal in the County and State . 1961.	
the persons described in and who and they acknowledged before me that	and MACK HORTON, to me known to executed the foregoing instrument, they executed the same, at seal in the County and State 1961. Annie Was Thank	
the persons described in and who and they acknowledged before me that	and MACK HORTON, to me known to executed the foregoing instrument, they executed the same, at seal in the County and State 1961. Annie Was Thank	
the persons described in and who and they acknowledged before me that	and MACK HORTON, to me known to executed the foregoing instrument, they executed the same. al seal in the County and State . 1961.	6
the persons described in and who and they acknowledged before me that	and MACK HORTON, to me known to executed the foregoing instrument, they executed the same, at seal in the County and State 1961. Annie Was Thank	6
the persons described in and who and they acknowledged before me that	and MACK HORTON, to me known to executed the foregoing instrument, they executed the same, at seal in the County and State 1961. Annie Was Thank	6
the persons described in and who and they acknowledged before me that	and MACK HORTON, to me known to executed the foregoing instrument, they executed the same, at seal in the County and State 1961. Annie Was Thank	6
the persons described in and who and they acknowledged before me that	and MACK HORTON, to me known to executed the foregoing instrument, they executed the same, at seal in the County and State 1961. Annie Was Thank	6
the persons described in and who and they acknowledged before me that	and MACK HORTON, to me known to executed the foregoing instrument, they executed the same, at seal in the County and State 1961. Annie Was Thank	
be the persons described in and who and they acknowledged before me that WITNESS my hand and official aforesaid this	and MACK HORTON, to me known to executed the foregoing instrument, they executed the same, at seal in the County and State 1961. Annie Was Thank	
the persons described in and who and they acknowledged before me that	and MACK HORTON, to me known to executed the foregoing instrument, they executed the same, at seal in the County and State 1961. Annie Was Thank	一人一人一人一人一人一人一人一人一人一人一人一人一人一人一人一人一人一人一人
be the persons described in and who and they acknowledged before me that WITNESS my hand end official aforesaid this 24 day of	and MACK HORTON, to me known to executed the foregoing instrument, they executed the same, at seal in the County and State 1961. Annie Was Thank	6
be the persons described in and who and they acknowledged before me that WITNESS my hand end official aforesaid this 24 day of	and MACK HORTON, to me known to executed the foregoing instrument, they executed the same, at seal in the County and State 1961. Annie Was Thank	6
the persons described in and who and they acknowledged before me that WITNESS my hand end official aforesaid this 2 day of 153107 Tecord this 9 day 15450 1945	and MACK HORTON, to me known to executed the foregoing instrument, they executed the same, at seal in the County and State 1961. Annie Was Thank	6
the persons described in and who and they acknowledged before me that WITNESS my hand end official day of ### ### ### ### ### ### ### ### #### ####	and MACK HORTON, to me known to executed the foregoing instrument, they executed the same, at seal in the County and State 1961. Annie Was Thank	6
the persons described in and who and they acknowledged before me that WITNESS my hand end official day of ### ### ### ### ### ### ### ### #### ####	and MACK HORTON, to me known to executed the foregoing instrument, they executed the same, at seal in the County and State 1961. Annie Was Thank	6
#3107 record this 9 day ttanher 196/61 2.00000 A. M., and tocarded the persons described in and who and they acknowledged before me that WITNESS my hand and official day of #3107 record this 9 day ttanher 196/61 2.00000 A. M., and tocarded flood 12.2 day age	and MACK HORTON, to me known to executed the foregoing instrument, they executed the same, at seal in the County and State 1961. Annie Was Thank	
the persons described in and who and they acknowledged before me that WITNESS my hand and official aforesaid this 24 day of day of the day of	and MACK HORTON, to me known to executed the foregoing instrument, they executed the same, at seal in the County and State 1961. Annie Was Thank	
the persons described in and who and they acknowledged before me that WITNESS my hand and official aforesaid this 24 day of day of the day of	and MACK HORTON, to me known to executed the foregoing instrument, they executed the same, at seal in the County and State 1961. Annie Was Thank	(1) 1 1 1 1 1 1 1 1 1 1 1 1 1 1 1 1 1 1
Honoron described in and who and they acknowledged before me that WITNESS my hand and official day of ### April 19 Apr	and MACK HORTON, to me known to executed the foregoing instrument, they executed the same, at seal in the County and State 1961. Annie Was Thank	6
the persons described in and who and they acknowledged before me that WITNESS my hand and official aforesaid this 24 day of day of the day of	and MACK HORTON, to me known to executed the foregoing instrument, they executed the same, at seal in the County and State 1961. Annie Was Thank	16年前一年

No. Book 0. R. 9 Page 407 Kind of Conveyance Deed	Grantor Florida Gas Transmission Compan a corporation
Date August 14, 1963	Grantee State of Florida
Execution regular (a) Signed Florida Garansmission Company By D.B. Sprow. Exec. V-Attest R. Y. Patterson, Jr. Assit Sec. (b) Sealed yes (c) No. Witnesses 2	Rrads of Conveyance grant, bargain, sell and convey
Acknowledged before County Orange State Fla. (a) Identity of Grantor yes	Special Limitations, Provisions or Restrictions.
(b) Date Same (c) Scal yes Separate Examination	Hebendum (prior to June 3, 1903)
Statutory Words Used	Date of Filing June 25, 1964

DESCRIPTION: ... the following described land, situate, lying and being in the county of Washington, State of Florida, to-wit:
That part of: The Si of NWi of SEI lying South of a graded road running West from Caryville Road to Yates Mill Creek, LESS that part lying East of the Caryville and Shell Landing Road; and the Ni of SWI of SEI LESS that part lying East of the Caryville and Shell Landing Road; all in Section 9, Twp. 3 North, Range 16 West; lying within 50 feet of the survey line of State Road S-284, Section 01520, said survey line being described as follows: Begin on the South line of Section 9, fownship 3 North, Range 16 West at a point 59.18 feet West of the SE corner of SWI of SEI of said Section 9; said point being on a curve, concave to the Easterly naving a radius of 5729.05 feet; thence from a tangent bearing of North 4033'27" lest run NW'erly, N'erly and NE'erly 467.70 feet along said curve, through a central ngle of 400'37" to the end of curve; thence North 0007'10" East 1398.95 feet

to the end of right of way acquisition and the end of survey line hereindescribed containing 1.55 acres more or less including area within existing road.

PORM IN Holds QUIT CLAIM DE

Chis Indentity Wash.

Made this

day of

April

, A. D. 19 62

Between FLORIDA GAS TRANSMISSION COMPANY, Formerly HOUSTON TEXAS GAS AND OIL CORPORATION,
a corporation existing under the laws of the State of Delaware party of the first part, and

WILLIAM YOHN gton and State of

Washington

Florida

of the County of party of the second part,

Witnesseth, that the said party of the first part, for and in consideration of the sum of TEN POLLARS AND OTHER GOOD AND VALUABLE CONSIDERATIONS DOLLARS, in hand paid by the said party of the second part, the receipt whereof is hereby acknowledged, has remised, released and quitclaimed, and by these presents does remise, release and quitclaim unto the said party of the second part all the right, title, interest claim and demand which the said party of the first part has in and to the following described lot piece or parcel of land, situate lying and being in the County of State of Florida, to wit:

All that part of the N_2 of the SW_4^1 of the SE_4^1 , Section 9, Township 3 North, Range 16 West, Washington County; Florida, lying and being East of Caryville and Shell Landing Road.





To Have and to Hold the same, together with all and singular the appurtenances thereunto belonging or in anywise appertaining and all the estate, right, title, interest and claim whatsoever of the said party of the first part, either in law or equity, to the only proper use, benefit and behoof of the said party of the second

In Witness Whereof, the said party of the first part has caused these presents to be signed in its name by its President, and its corporate seal to be affixed, attested by its Accident the day and year above written.

FLORIDA GAS TRANSMISSION COMPANY

Imairett CAC Secretary

Sealed and Delivered in Our Presence:

ABSTRACTORS NOTE: Shows for information only

State of Florida,

County of Pipelles

I HEREBY CERTIFY, That on this 30th day of April A. D. 1962, of before me personally appeared D. B. Sprenging and R. Y. Patterson, Jr. , respectively Fresident and Asst. Secretary of Florida Ass Transmission Chemny in the laws of the State of Delaware to me known to be the persons described in and who executed the foregoing conveyance to WILLIAM YORM

and severally acknowledged the execution thereof to be their free act and deed as such officers, for the uses and purposes therein mentioned, and that they affixed therefor the official seal of said corporation, and the said instrument is the act and deed of said corporation.

WITNESS my signature and official seal at St. Petersburg in the County of Finellas and State of Florida, the day and year last aforesaid.

My Commission Expires

Now Fable. Stor of Fands at large by Commission trains, Oct. 31, 1683



9m/m2/62/2/12 ate 4-30-62 LORIDA GÁS TRANSMISSION COMPANY



2000

THE LOCAL PROPERTY AND PROPERTY AND THE PROPERTY AND THE

Collet and other valuable consideration; hald receipt of which is necessary demonstrated and consideration and party of the second part, is necessary and sedam the following described land, among this party of the second part, is necessary and sedam the following described land, among this party is the County of the second part, is necessary and sedam the following described land, among the land to the county of the second part, is necessary and sedam the following described land, among the land to the county of the second part, is necessary and sedam the county of the second part, is necessary and sedam the county of the second part, is necessary and sedam the county of the second part, is necessary and sedam the county of the second part, is necessary and sedam the county of the second part, is necessary and sedam the county of the second part, is necessary and sedam the county of the second part, is necessary and sedam the county of the second part, is necessary and sedam the county of the second part, is necessary and sedam the county of the second part, is necessary and sedam the county of the second part, is necessary and sedam the county of the second part, is necessary and sedam the county of the second part, is necessary and sedam the county of the second part, is necessary and sedam the county of the second part, is necessary and sedam the county of the second part of

The Mt of NWt of NBt of Settlen 16, Township 3 North, Range 16 Wort, IRRS 8 serves off the West and or said Ng of NWt of NBt; and the St of BPt of Set of Section 9, powerlap 1 North, Range 16 West

lying within 19 Keet of the survey line of State Road Sa284, Section 61520, said survey line being described as follows: Commence on the North line of Section 16, Township 3 Horth, Range 16 West, at a point 62.27 feet West of the Northeast corner of the NW1 of NE2 of said Section 16; thence South 6.25 20 East 700 Test to the beginning of survey line to be described herein; thence North 6.25 20 West 513.08 feet to the beginning of a curve, concave to the Easterly, having a radius of 5729.65 feet; thence Northwesterly 186.47 feet along said curve, through a central angle of 1.51.53 to the South line of Section 9, Township 3 North, Bange 16 West at a point 59.18 feet West of the Southeast corner of the SW2 of SE3 of said Section 9; thence continue Northwesterly, Northerly and Northwesterly 167.70 feet along said curve through a central angle of 1.00 37 to the end of curve; thence North 0.07 10 East 1398.95 feet to the end of right of way acquisition and the end of survey line herein described; containing 1.72 acres, more or less, including area within existing road.

DOCUMENTARY STAMPS STATE 30 F FEDERAL

8913

STATE ROAD DEPARTMENT OF FLURIDA DIVISION OF RIGHTS OF WAY DESCRIPTION APPROVED May 22 1963 Sys. c



009 _{aa 195}

DOUNTY OF WASHINDTON

(のイみ7カーの) Exhibit ____ (GC-9) (81) (A composite of 4 pages)

ST A D DRF LOC	4005769009 RSQ	40501630 MTR	78994488
26389-01 DT12 CYC405 LM 0	TEL 5352340	APLDTE 22383 XRF	0
FLORIDA GAS TRANSMISSION	BTEL 5354529	CONDTE 22383 DISCD	TE 0
ATTN: J. T CARYVILLE	PAGER	DELQ 7 BDCK 0 EST	0 CKS 0
1967 COMMONWEALTH LANE	FAX	CUT 0 ACUT 0 VAC	0 PSL 0
TALLAHASSEE FL	CELL	KVA .00 MIN	75.00
	OTHER	EUSE 7 BB BAL	.00
	SSN	MSG FUTURE	.00
	S-SSN	CT/PT BAL	3224.60
	HISTORY MONTH 1		
DATES TY P-RDG PV-RDG	KWH SVC ENG	3054.96 PEN	.00
BIL 71001 0 34459 33389	42800 32 FUL	152.80- OT1	.00
DUE 72501 0	0 YL	.00 OT2	.00
RDG 62501 2 0	0 TAX	238.12 OT3	.00
MULT 40 MC YLKWH	0 LTX	.00 INT	.00
D-RDG 3.925 .000	.000 AVG FTX	.00 MBR	.00
A-DMD 157.000 .000	.000 0.0 GTX	74.32 DEP	.00
D-BIL 157.000 .000	.000 OTX	.00 ODP	.00
KVA .000 KVAR	.000 MIS	.00 BIL	3214.60
POWER FACTOR .000 #A	HTO LA YT 0 LA	.00 BBA	.00
RATE 5 ARCD 0 F FACTOR NE	3R 0 BH 0 EQP	.00 ARR	10.00
CLAS 4 TXDT 9 .003570- D	TE 0 RUP	.00 ANS	.00
D/NP 0 CRCD 0 PA	AY .00 CON	.00 NET	3224.60

	400	1570	690	09	- - -		E	LECTRIC	HISTORY INC	QUIRY -	~ - -				
	RDATE	ТB	DŞ	RE	G.	ΓR	КМН	AVG	BILL MO	DEMR	DG /	ACTDEM	BIL	.DEM	
1	062501	0	32	344	159	2	42800	1337	3214.60	3.9	25 15	57.000	157	000	1
2	052401	0	28	333	889	2	30920	1104	2550.93	3.6	00 14	44.000	144	000	2
3	042601	0	31	326	316	2	4760	153	923.39	3.9	50 16	58.000	158	000	3
4	032601	0	31	324	197	2	4800	154	1223.09	3.5	00 14	40.000	140	000	4
5	022301	0	30	323	377	2	24200	806	2075.36	3.3	00 13	32.000	132	000	5
6	012401	0	33	317	772	2	35240	1067	7 2713.00	3.7	00 14	48.000	148	000	6
7	122200	0	30	308	391	2	38000	1266	2823.50	3.9	50 15	58.000	158	000	7
8	112200	0	28	299	941	2	42040	1501	3001.74	3.9	75 15	59.000	159.	000	8
9	102500	0	29	288	390	2	87040	3001	4881.59	3.4	00 13	36.000	136	000	9
10	092600	0	33	267	714	2	54440	1649	3392.96	3.3	50 13	34.000	134	000	10
11	082400	0	30	253	353	2	56040	1868	3571.21	3.7	50 18	50.000	150	.000	11
12	072500	0	32	239	952	2	51840	1620	3299.38	3.4	00 13	36.000	136	.000	12
13	062300	0	29	226	356	2	52720	1817	3320.76	3.7	60 19	50.400	150	400	13
NBI												EM 1	59.000) MO	8
NBI	R EST E	BIL	LS	0	DA	YS S	VC 30	KWH	39343				59.000	-	
HI	SH MONT	H		9	YLI	KWH	0	BILL	2805.89					_	
LO	HTOM W	1		3						CURRE	NT MUI	LΤ	40)	
					Di	EPRE	SS FUN	CTION H	KEY FROM THE	LIST B	FLOW-				

The second secon

Florida Gas Transmission Account #2638901

Month	Reading Date	Reading KWH		Actual Demand		
				·		
1	January 21, 2001	31772	35240	148.000		
2	December 22, 2000	30891	38000	158.000		
3	November 22, 2000	29941	42040	159.000		
4	October 25, 2000	28890	87040	136.000		
5	September 26, 2000	26714	54440	134.000		
6	August 24, 2000	25353	56040	150.000		
7	July, 25, 2000	23952	51840	136.000		
8	June 23, 2000	22656	52720	150.400		
9	May 25, 2000	21338	46840	114.000		
10	April 25, 2000	20167	56440	126.000		
11	March 24, 2000	18756	38880	120.000		
12	February 22, 2000	17784	48600	124.000		
13	January 24, 2000	16569	51000	116.000		

g the participation of the second of the sec

^{*}Peak KW Demand 159.000 Month 3

GENERAL CONSUMER INQUIRY						
ST A D	LM 0 LC	C 4	1005769009	RSQ 4	0501630 M	TR 78994488
2638901	DT 12 CYCI	_ 405 T	TELEPHONE	5352340	APPLDAT	E 22383 DRAFT
FLORIDA GAS	TRANSMISSI	ON B	BUS PHONE	5354529	CONNDAT	E 22383
ATTN: J. T.	- CARYVILLI	E P	PAGER NBR		DISCDAT	E 0
1967 COMMONWEALTH LANE			AX NBR		DELQ 7	BDCK 0 MBRSEP
TALLAHASSEE	FL	C	CELL NBR		CUTF 0	ACUT 0 CD 1
		O	THER NBR		EST 0	VAC 0 2
		S	SOC SEC NBR		KVAMIN	.00 3
SPOUSE		0	DRVLIC		MINAMT	75.00 4
EMAIL						
NOTE			HP	MTR	DIALS 5	MTR MULT 40
POLE FF8-7A	-1-1L		RMG	D	EMAND 1	DEM MULT 40
DATE						
RATE 5	COUNTY 2	MAIL CE				REF 0
CLASS 4	CITY 0	NEWS CD				SST 1 STCD 1
PS CD 2	NAT CD 1	X BIL	0 DUN C	D 0 ENE	RGY 7 P	AT 14346.17
RT TY NO	KWH /	AMOUNTI RE	EOCCURRING	CONCLINED	BUDGET	1 ACCOUNT
III III	INIII A		•	CD 1:	BUDGET	ACCOUNT
		11	ן האטטייא טכ ו		MT	BALANCE 3224.60
		2	i I		BAL	LAST BILL
		3	ļ	•	D .	071001
		1 -	1	., 10	. •	1 011001