LAW OFFICES

ROSE, SUNDSTROM & BENTLEY, LLP

2548 Blairstone Pines Drive Tallahassee, Florida 32301

CHRIS H. BENTLEY, P.A.
ROBERT C. BRANNAN
DAVID F. CHESTER
F. MARSHALL DETERDING
JOHN R. JENKINS, P.A.
STEVEN T. MINDLIN, P.A.
DAREN L. SHIPPY
WILLIAM E. SUNDSTROM, P.A.
JOHN L. WHARTON

(850) 877-6555 Fax (850) 656-4029 www.rsbattorneys.com CENTRAL FLORIDA OFFICE
600 S. NORTH LAKE BLVD., SUITE 160
ALTAMONTE SPRINGS, FLORIDA 32701
(407) 830-6331
FAX (407) 830-8522

ROBERT M. C. ROSE, OF COUNSEL
WAYNE L. SCHIEFELBEIN, OF COUNSEL

August 7, 2003
VIA HAND DELIVERY

MARTIN S. FRIEDMAN, P.A.
VALERIE L. LORD, OF COUNSEL
(LICENSED IN TEXAS ONLY)

Richard Redemann, P.E. Division of Regulatory Oversight Florida Public Service Commission 2540 Shumard Oak Boulevard Tallahassee, FL 32399-0850 CONTINENT OF THE CONTIN

Re: Service Management Systems, Inc.

Application for Transfer of Majority Organizational Control; PSC Docket No. 020091-WS Our File No. 36082.01

Dear Mr. Redemann:

AUS GAF

CMP ____

CTR

opc MMS

ECR __ GCL _ As a follow up to our previous conversations and my letter to Blanca Bayo dated July 3, 2003, I am attaching hereto the following exhibits which we believe fully comply with the requirements of Order No. PSC-03-0787-FOF-WS concerning the updating of legal descriptions and maps for the Utility's service territory. The exhibits included are as follows:

Exhibit "A" - The simplified legal description and territorial map for the <u>water</u> utility service area. This is a revised version of the map and description previous provided to you with my letter of July 3, 2003 and should replace that earlier version.

Exhibit "B" - The simplified legal description and territorial map for the <u>wastewater</u> utility service area. This is the map and description previous provided to you with my letter of July 3, 2003.

The surveyor recently discovered an error in the original legal description and map submitted with my letter of July 3, 2003. This attached one is an updated and corrected legal description and map. The one attached to my letter of July 3, 2003 should be discarded.

Exhibit "C" - This is the map of the entire water service territory granted by various orders over the life of the Utility, depicting each of the separate legal descriptions

DOCUMENT NUMBER - DATE

07266 AUG-78

FPSC-COMMISSION CLERK

Richard Redemann, P.E. August 7, 2003 Page 2

that have been utilized to describe that territory within the Utility's tariff, as derived from prior orders granting that territory. Each of these descriptions is color-coded on the map with a reference to the order by which it was granted.

Exhibit "D" - This is the map of the entire <u>wastewater</u> service territory granted by various orders over the life of the Utility, depicting each of the separate legal descriptions that have been utilized to describe that territory within the Utility's tariff, as derived from prior orders granting that territory. Each of these descriptions is color-coded on the map with a reference to the order by which it was granted.

With the filing of these maps and legal descriptions, I believe we have fully complied with the requirements of the order and as such, this case can now be closed. Should you have any questions or need any further information, please do not hesitate to contact me.

Sincerely, ROSE, SUNDSTROM & BENTLEY, LL

F. Marshall Deterding For The Firm

FMD\tms

cc: Blanca S. Bayo

Adrienne Vining, Esq.

Ms. Patti Daniel

Mr. Marty Sadkin

Mr. Robert Briel

Robert W. Frazier, Jr., Esquire

Mr. James Bates

indian\2redemann.ltr

DESCRIPTION:

PREPARED BY BRIEL & ASSOCIATES LAND SURVEYORS, INC.
A PORTION OF SECTIONS 25, 35 AND 36 TOWNSHIP 29 SOUTH, RANGE
38 EAST, SECTION 31, TOWNSHIP 29 SOUTH, RANGE 38 EAST, AND SECTION 6,
TOWNSHIP 30 SOUTH, RANGE 38 EAST AND SECTION 6,
TOWNSHIP 30 SOUTH, RANGE 39 EAST, BREVARD COUNTY, FLORIDA
BEING MORE PARTICULARLY DESCRIBED AS FOLLOWS;
BEGIN AT THE SOUTHWEST CORNER OF SAID SECTION 25 AND RUN
NOD'19'34"W ALONG THE WEST LINE OF SAID SECTION 25 A
DISTANCE OF 1327.58 FEET TO THE NORTH LINE OF THE SOUTH 1/2
OF THE SOUTH 1/2 OF SAID SECTION 25; THENCE RUN
S88'30'24"E ALONG NORTH LINE OF THE SOUTH 1/2 OF THE SOUTH
1/2 OF SECTION 25 A DISTANCE OF 2634 FEET MORE OR LESS TO
THE MEAN HIGH WATER LINE OF THE ATLANTIC OCEAN; THENCE RUN
SOUTHERLY ALONG SAID MEAN HIGH WATER LINE THROUGH SAID
SECTIONS 25, 36, 31 AND 6 A DISTANCE OF 12127 FEET MORE OR
LESS TO THE SOUTH LINE OF THE NORTH 1/2 OF THE SOUTH
LINE OF THE NORTH 1/2 OF THE SOUTH 1/2 OF
SAID SECTION 6; THENCE RUN N88'48'45"W ALONG THE SOUTH
LINE OF THE NORTH 1/2 OF THE SOUTH 1/2 OF
SAID SECTION 6; THENCE RUN N88'48'45"W ALONG THE SOUTH
LINE OF THE INDIAN RIVER; THENCE RUN NORTHERLY ALONG THE
MEAN HIGH WATER LINE OF THE INDIAN RIVER AND MULLET CREEK
16336 FEET MORE OR LESS TO THE MEAN HIGH WATER
LINE OF THE INDIAN RIVER; THENCE RUN NORTHERLY ALONG THE
MEAN HIGH WATER LINE OF THE INDIAN RIVER AND MULLET CREEK
16336 FEET MORE OR LESS TO THE NORTH LINE OF SECTION
35; THENCE RUN S88'22'47"E ALONG THE NORTH LINE OF SECTION
35; A DISTANCE OF 982 FEET MORE OR LESS TO THE POINT OF
BEGINNING. BEGINNING.

NOTES:

- NO FIELD WORK WAS PERFORMED IN THE PREPARATION OF THIS

- NO FIELD WORK WAS PERFORMED IN THE PREPARATION OF THIS
 MAP. IT IS NOT INTENDED TO REPRESENT A LAND BOUNDARY SURVEY.
 NO INSTRUMENTS OF RECORD REFLECTING EASEMENTS, RIGHTS—
 OF—WAY AND/OR OWNERSHIP WERE FURNISHED TO THE SURVEYOR
 EXCEPT AS SHOWN. NO TITLE OPINION IS EXPRESSED OR IMPLIED.
 BEARINGS ARE BASED ON THE CENTERLINE OF STATE ROAD A1A
 AS SHOWN ON THE RIGHT OF WAY MAP RECORDED IN SURVEY BOOK 2,
 PAGE 75 OF THE PUBLIC RECORDS OF BREVARD COUNTY, FLORIDA.
 THE SCALE OF THIS MAP IS APPROXIMATE. CERTAIN LINES AND
 FEATURES WERE SCALED FROM DIGITAL RASTER GRAPHIC SCANNED
 UNITED STATES GEOGRAPHIC SURVEY QUADRANGLE MAP SEBASTIAN
 NORTHWEST AS DOWNLOADED FROM LABINS,ORG INTERNET WEB SITE.

LEGEND:

- COR - CORNER
- ĹŇ - LINE ■ MEAN HIGH WATER LINE ■ POINT OF BEGINNING ■ RANGE MHWL
- P.O.B.
- SEC SECTION TOWNSHIP.

ര	2003.	BRIEL	æ	ASSOCIATES	LAND	SURVEYORS,	INC.

(C) 2003, BRIEL & ASSOCIATES LAND SURVEYORS, INC.	SHEEL T OF 2				
SKETCH & DESCRIPTION FOR IRD OSPRE	Y, LLC				
Certified de to meeting the Minimum Technical Standards. Chapter 61617-6, FAC., set 10th by the Florida Board Projessional Surveyors and Mappers, pursuant to Section 473.027, Florida Statutes.	SKETCH OF DESCRIPTION	JUNE 30, 2003	03046W		
	TYPE	DATE	JOB NO.		
ROBERT R. BRIEL, Florida Professional Surveyor &		IRD OSPREY, LLC WATER TERRITORY			

This survey is prepared and certified for the exclusive use, of the client or alients named hereon. Not valid without the signature and original raised seal of a Florida licenses surveyor and mapper. Additions or deletions to survey maps or reports by other than the signing party is prohibited.

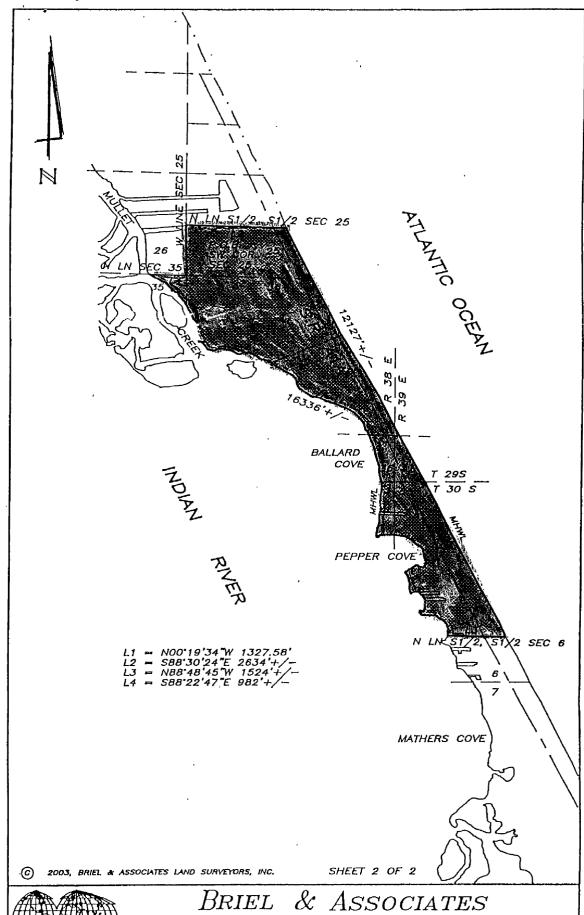
DWN BY: RRB CHK BY: MAH SCALE:1=2000

BREVARD COUNTY, FLORIDA



Briel & Associates

Land Surveyors, Inc. LB 3869



Land Surveyors, Inc. LB 3869



DESCRIPTION:

DESCRIPTION:

PREPARED BY BRIEL & ASSOCIATES LAND SURVEYORS, INC.
A PORTION OF SECTIONS 25, 26, 35 AND 36 TOWNSHIP 29 SOUTH,
RANGE 38 EAST, AND SECTION 31, TOWNSHIP 29 SOUTH, RANGE 39
EAST, BREVARD COUNTY, FLORIDA BEING MORE PARTICULARLY
DESCRIBED AS FOLLOWS;
BEGIN AT THE WEST 1/4 CORNER OF SAID SECTION 25 AND RUN
NOO'18'50'W ALONG THE WEST LINE OF SAID SECTION 25 A
DISTANCE OF 1340.83 FEET TO. THE NORTH LINE OF THE SOUTH 1/2
OF SHE NORTH 1/2 OF SAID SECTION 25; THENCE RUN
S88'31'07'E ALONG NORTH LINE OF THE SOUTH 1/2 OF THE NORTH 1/2 OF THE NORTH 1/2 OF THE SOUTH 1/2 OF THE NORTH
1/2 OF SECTION 25 A DISTANCE OF 1351 FEET MORE OR LESS TO
THE MEAN HIGH WATER LINE OF THE SOUTH 1/2 OF THE NORTH
1/2 OF SAID SECTION 36, AND 31 A DISTANCE OF 9203 FEET MORE OR LESS
TO THE EASTERLY EXTENSION OF THE SOUTH LINE OF THE NORTH 1/2
OF THE SOUTH 1/2 OF SAID SECTION 36; THENCE RUN
N88'23'42'W ALONG SAID LINE AND THE SOUTH LINE OF THE INDIAN
RIVER; THENCE RUN NORTHERLY ALONG THE MEAN HIGH WATER LINE
OF THE INDIAN RIVER AND MULLET CREEK 8315 FEET MORE OR LESS
TO THE SOUTH LINE OF SAID SECTION 26; THENCE RUN
S88'22'47'E ALONG THE SOUTH LINE OF THE INDIAN
RIVER; THENCE RUN NORTHERLY ALONG THE MEAN HIGH WATER LINE
OF THE INDIAN RIVER AND MULLET CREEK 8315 FEET MORE OR LESS
TO THE SOUTH LINE OF SAID SECTION 26
THE INDIAN RIVER AND MULLET CREEK B315 FEET MORE OR LESS
TO THE SOUTH LINE OF SAID SECTION 26
SECTION 25 NOO'19'34'W 1327.58 TO THE SOUTHEAST CORNER OF
GOVERNMENT LOT 3 OF SAID SECTION 26; THENCE RUN
N88'23'47'E ALONG THE SOUTH LINE OF SAID SECTION 26
SECTION 25 NOO'19'34'W 1327.58 TO THE SOUTHEAST CORNER OF
GOVERNMENT LOT 3 OF SAID SECTION 26; THENCE RUN
N88'30'25'W ALONG THE SOUTHEAST OF SAID SECTION 26;
THENCE RUN S88'31'12'E ALONG THE MORTH LINE OF THE SOUTHEAST
CORNER OF SAID SECTION 26;
THENCE RUN S88'31'12'E ALONG THE NORTH LINE OF THE SOUTHEAST
TO THE NORTH LINE OF THE SOUTHEAST 1/4 OF SAID SECTION 26;
THENCE RUN S88'31'12'E ALONG THE NORTH LINE OF THE
SOUTHEAST 1/4 OF SECTION 26 A DISTANCE OF 2431 MORE OR LESS
TO THE

NOTES:

- NO FIELD WORK WAS PERFORMED IN THE PREPARATION OF THIS MAP. IT IS NOT INTENDED TO REPRESENT A LAND BOUNDARY SURVEY. NO INSTRUMENTS OF RECORD REFLECTING EASEMENTS, RIGHTS—OF—WAY AND/OR OWNERSHIP WERE FURNISHED TO THE SURVEYOR EXCEPT AS SHOWN. NO TITLE OPINION IS EXPRESSED OR IMPLIED. BEARINGS ARE BASED ON THE CENTERLINE OF STATE ROAD A1A AS SHOWN ON THE RIGHT OF WAY MAP RECORDED IN SURVEY BOOK 2, PAGE 75 OF THE PUBLIC RECORDS OF BREVARD COUNTY, FLORIDA. THE SCALE OF THIS MAP IS APPROXIMATE. CERTAIN LINES AND FEATURES WERE SCALED FROM DIGITAL RASTER GRAPHIC SCANNED UNITED STATES GEOGRAPHIC SURVEY QUADRANGLE MAP SEBASTIAN NORTHWEST AS DOWNLOADED FROM LABINS.ORG INTERNET WEB SITE.

LEGEND:

COR = CORNER = GOVERNMENT LOT GL ĹÑ - LINE

= MEAN HIGH WATER LINE = POINT OF BEGINNING MHWL P.O.B.

RANGE SEC SECTION TOWNSHIP

2003, BRIEL & ASSOCIATES LAND SURVEYORS, INC.

SHEET 1 OF 2

SKETCH & DESCRIPTION FOR IRD OSPREY.

Certified as to meeting the Minimum Technical Standards, Chapter 81917—8, F.A.C., set forth by the Fiorida Board Professional Surveyors and Mappers, pursuant to Section 472.027, Fioriga Statutes

ROBERT R. BRIEL, Florida Professional Surveyor & Mapper, No. 3699

This survey is prepared and certified for the exclusive use of the client or clients named hereon. Not valid without the signature and original raised seal of a Florida licensed surveyor and mapper. Additions or deletions to survey maps or reports by other than the signing party is prohibited.

REVISE		
DESCRIPTION	JULY 28, 2003	030465
SKETCH OF		
DESCRIPTION	JUNE 30, 2003	030465
TYPE	DATE	JOB NO.

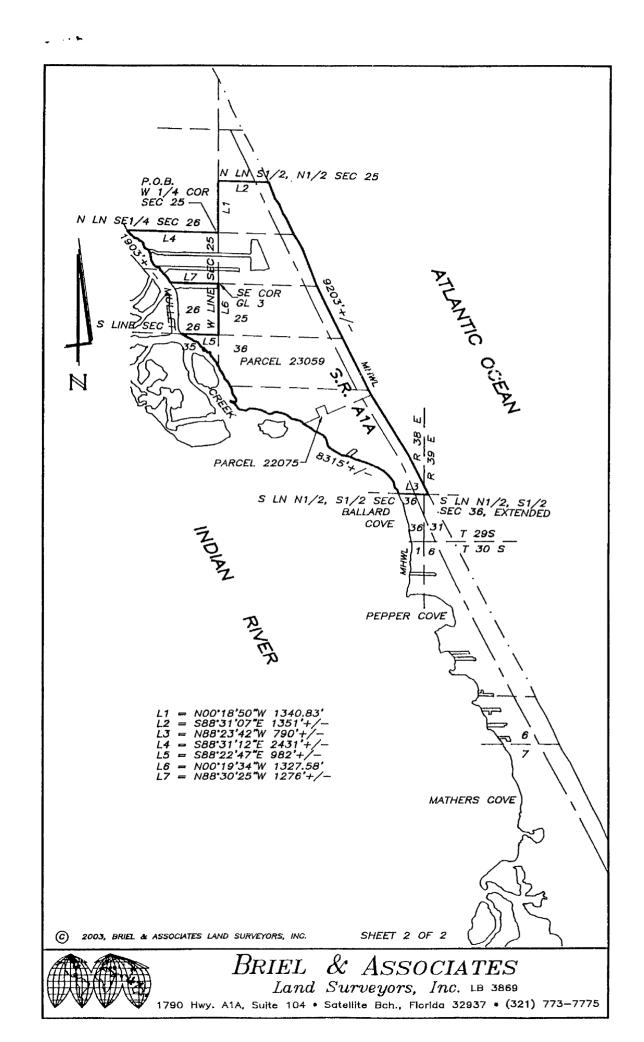
IRD OSPREY, LLC WASTEWATER TERRITORY BREVARD COUNTY, FLORIDA

DWN BY: RRB CHK BY: MAH SCALE:1=2000

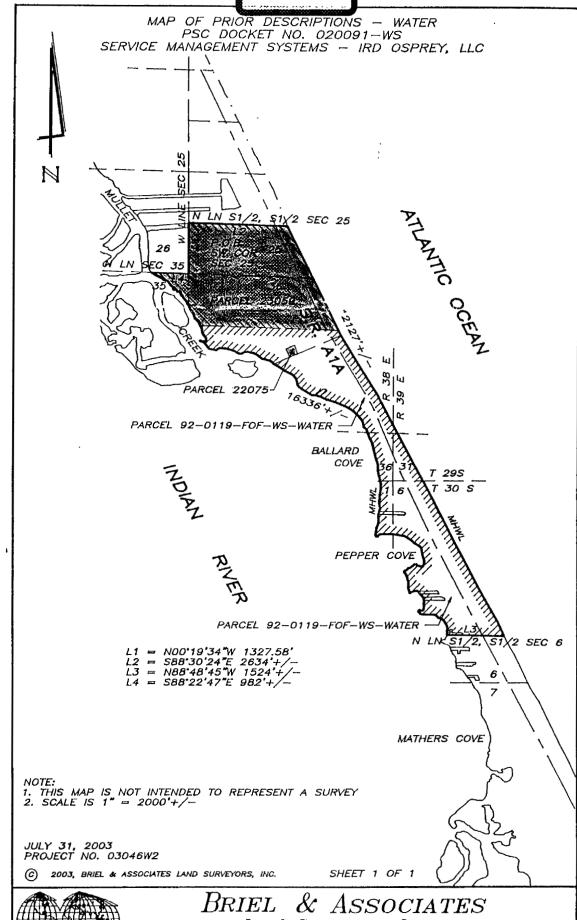


& Associates BRIEL

Land Surveyors, Inc. LB 3869









Land Surveyors, Inc. LB 3869

