ORIGINAL

E S A D Enterprises, Inc. DBA Beaches Sewer System 509 4th Street P O Box 503 Port St Joe, Fl 32457 (850) 227-9875

Docket No: 030644-SU

Please accept this Follow Up Application for Quick Take Amendment

 Check received with filing and forwarded to Fiscal for deposit. Fiscal to forward deposit information to Records.

in a of person who forwarded checks

DOCUMENT NUMBER DATE

07813 AUG 228

ORIGINAL

FOLLOW UP APPLICATION FOR "QUICK TAKE" AMENDMENT OF CERTIFICATE

(Pursuant to Section 367.045, Florida Statutes)

TO: Director, Division of Records and Reporting Florida Public Service Commission 2540 Shumard Oak Boulevard Tallahassee, Florida 32399-0850

The undersigned hereby makes application for amendment of Water Certificate No. _____ and / or Wastewater Certificate No. 422-5 to add new territory located in _____ County, Florida, and submits the following information:

PART I APPLICANT INFORMATION

A)	The	full	name	(as	it	appe	ears	on	the	certificate),	address
	and	tele	phone	num	ber	of	the	app	plic	ant:	

ESAD ENTerprises, INC d/b/a Benches Sewen System
Name of utility

$$(85^{\circ}) 327 - 9875$$
 $(85^{\circ}) 327 - 3145$
Phone No. Fax No.

Internet address if applicable

E) The name, address and telephone number of the person to contact concerning this application:

PSC/WAW 8 (Rev. 8/95)

DOCUMENT NUMBER DATE

078 | 3 AUG 22 8

PART II SYSTEM INFORMATION

A) WATER

- (1) Exhibit _____ A statement describing the proposed type(s) of water service to be provided (i.e., potable, non-potable or both).
- (2) Exhibit ______ A description of the types of customers anticipated to be served by the extension, i.e., single family homes, mobile homes, duplexes, golf course, clubhouse, commercial, etc.
- owns the land where the utility treatment facilities that will serve the proposed territory are, or will be located. If the utility does not own the land, a copy of the agreement, such as a 99-year lease, which provides for the long term continuous use of the land. The Commission may consider a written easement or other costeffective alternative.

B) WASTEWATER

- (1) Exhibit _____ A description of the types of customers anticipated to be served by the extension, i.e., single family homes, mobile homes, duplexes, golf course, clubhouse, commercial, etc.

PART III FINANCIAL AND TECHNICAL INFORMATION

Provide the number of the most recent Commission order establishing or amending the applicant's rates and charges.

PSC-02-1299-PAA-SU

PART IV TERRITORY DESCRIPTION AND MAPS

A) TERRITORY DESCRIPTION

Exhibit ______ - An accurate description of the territory proposed to be added or deleted, using township, range and section references as specified in Rule 25-30.030(2), F.A.C. If the water and wastewater territory is different, provide separate descriptions.

B) TERRITORY MAPS

Exhibit ______ - One copy of an official county tax assessment map or other map showing township, range and section with a scale such as 1"=200' or 1"=400' on which the proposed territory to be added is plotted by use of metes and bounds or quarter sections and with a defined reference point of beginning. If the water and wastewater territory is different, provide separate maps.

PART V FILING FEE

Indicate the filing fee enclosed with the application:

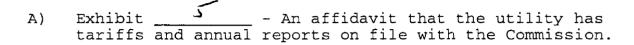
S (for water) and S 100 (for wastewater).

Note: Pursuant to Rule 25-30.020, F.A.C., the amount of the filing fee is as follows:

- (1) For applications in which the area to be extended or deleted has the proposed capacity to serve up to 100 ERCs, the filing fee shall be \$100.
- (2) For applications in which the area to be extended or deleted has the proposed capacity to serve from 101 to 200 ERCs, the filing fee shall be \$200.
- (3) For applications in which the area to be extended or deleted has the proposed capacity to serve from 201 to 500 ERCs, the filing fee shall be \$500.
- (4) For applications in which the area to be extended or deleted has the proposed capacity to serve from 501 to 2,000 ERCs, the filing fee shall be \$1,000.
- (5) For applications in which the area to be extended or deleted has the proposed capacity to serve from 2,001 to 4,000 ERCs, the filing fee shall be \$1,750.

(6) For applications in which the area to be extended or deleted has the proposed capacity to serve more than 4,000 ERCs, the filing fee shall be \$2,250.

PART VI TARIFF AND ANNUAL REPORTS



- B) Exhibit _____ The original and two copies of sample revisions to the utility's tariff(s) to incorporate the proposed change to the certificated territory. Please refer to Rules 25-9.009 and 25-9.010, Florida Administrative Code, regarding numbering of tariff sheets before preparing the tariff revisions.
- C) Exhibit _____ The utility's current certificate(s) or, if not applicable, an explanation of the steps the applicant took to obtain the certificates(s).

PART VII AFFIDAVIT

e, fee (applicant) do							
affirm that the facts stated in the							
on and all exhibits attached thereto are							
that said statements of fact constitute							
a complete statement of the matter to which it relates.							
Applicant's Signature							
FRANK J. Seifer T							
Applicant's Name (Typed)							
C = C							
Applicant's Title *							
before me this $\frac{\partial 1}{\partial t}$							
<u> </u>							
Notary Public J							

* If the applicant is a corporation, the affidavit must be made by the president or other officer authorized by the by-laws of the corporation to act for it. If the applicant is a partnership or association, a member of the organization authorized to make such affidavit shall execute same. (THIS PAGE INTENTIONALLY LEFT BLANK.)

Exhibit 1

ESAD Enterprises, Inc. d/b/a Beaches Sewer System 422-S

Application for quick take amendment of certificate

The types of customers anticipated to be served by this extension are thirteen (13) townhouses (Presently constructed and occupied, 1 either a single family home or a townhouse.

Signed:

Frank J Seifert, CFO

Exh.b.T 2 Exh.b.T Porto poro den d/b/a Bisha Sinic Systa

Prepared by and Return to:
William S. Howell, Jr.
Barth, Collins & Truett
30 South Shore Drive
Destin, FL 32550
Parcel Identification No. 20004756B249P913

QUITCLAIM DEED

THIS QUITCLAIM DEED, made on the <u>I</u> day of December, 2000, between Gulf Air Properties, Inc., a Florida corporation d/b/a Gulf Aire Waste Water Treatment Plant ("Grantor") and ESAD Enterprises, Inc., a Florida corporation ("Grantee"), whose post office address is P.O. Box 503, Port St. Joe, FL 32456, and whose federal tax i.d. number is <u>59-361/25</u>,0

WITNESSETH, that Grantor, for and in consideration of the sum of \$10.00, and other good and valuable consideration in hand paid by Grantee, the receipt of which is acknowledged, does hereby acknowledge, does hereby remise, release and quit-claim unto Grantee, all right, title interest, claim and demand which the said Grantor has in and to the following described property in Gulf County, Florida:

Commence at a concrete monument marking the northernmost corner of Lot #1, Block 39, of Port St. Joe Beach Unit 2, a subdivision as per map or plat thereof as recorded in the official records of Gulf County, Florida. From said POINT OF COMMENCEMENT, run south 53 degrees 04'28" west along the northerly right-ofway of Sea Street, 154.17 feet to a concrete monument; THENCE leaving said northerly right-of-way run north 36 degrees 55'32" west 92.76 feet to a concrete monument said monument also being the easterly most corner of Lot 2, Block E of St. Joe Beach Unit No. 3; THENCE leaving said easterly most corner run south 50 degrees 08'28" west along the easterly most property line of Lot 2, Block E of St. Joe Beach Unit No. 3, 153.87 feet to a concrete monument said monument also being the southerly most property corner of Lot 2, Block E of St. Joe Beach Unit No. 3: THENCE leaving said property line and property corner run north 39 degrees 51"32" west along the common property line of Lot 2, Block E of St. Joe Beach Unit No. 3 and the northerly most right-of-way boundary line of Americas Street 151.55 feet to a concrete monument; THENCE leaving said common property line run south 89 degrees 53'28" west 130.07 feet crossing said right-of-way of Americas Street to a point for corner; THENCE run north 39 degrees 51'32" west along the proposed southerly right-of-way of Americas Street. 820.07 feet to the POINT OF BEGINNING. From said POINT OF BEGINNING continue north 39 degrees 51'32" west 15.00 feet to a concrete monument; THENCE leaving said proposed right-ofway boundary run south 50 degrees 10'21" west 15.00 feet to a point for corner: THENCE south 39 degrees 51'32" east 15.00 feet to a point for corner; THENCE north 50 degrees 10'21" east 15.00 feet to the POINT OF BEGINNING.

THIS IS NOT THE HOMESTEAD OF THE GRANTOR.

TO HAVE AND TO HOLD, the same together with all and singular the appurtenances thereunto belonging or in anywise appertaining, and all the estate, right, title, interest, lien, equity and claim whatsoever of the said Grantor, either in law or equity, to the only proper use, benefit and behoof of the said Grantee forever.

IN WITNESS WHEREOF, the said grantor has caused these presents to be executed in its name, and its corporate seal to be hereunto affixed, by its proper officers thereunto duly authorized, the day and year first above written.

Witnesses:	Gulf Air Properties, Inc. d/b/a					
	Gulf Aire Waste Water Treatment Plant					
Caris 13 Som	By: Sont. D					
Printed Name: DAUIP 3. ERWIN	Isaac K. Duren, President					
Whiterell	·					
Printed Name: William 5 Howell IR.						
STATE OF FLORIDA						
COUNTY OF Bay						
The foregoing instrument was acknown	owledged before me thisi day of December, 2000,					
	r Properties, Inc., a Florida corporation d/b/a Gulf Aire					
Waste Water Treatment Plant.						
	Pallin. mckaulen					
PHYLLIS N. MCLAWHURN My Comm Exp. 4/01/2001 Bonded By Senice Ins. No. CC614716	Signature of Notary					
Leasonzaky Known TLOMATIO	Name of Notary (Typed, Printed or Stamped) Commission Number (if not legible on seal): My Commission Expires (if not legible on seal):					
Personally Known or Pr Type of Identification Produced	oduced Identification					
Type of Identification Floddeed						

Exhibit 3

ESAD Enterprises, Inc. d/b/a Beaches Sewer System 422-S

Application for quick take amendment of certificate

Territory Description

Township 7 South, Range 11 West. Gulf County. Florida

Section 5

The northern 1/8 of the northwest 1/4 of Section 5

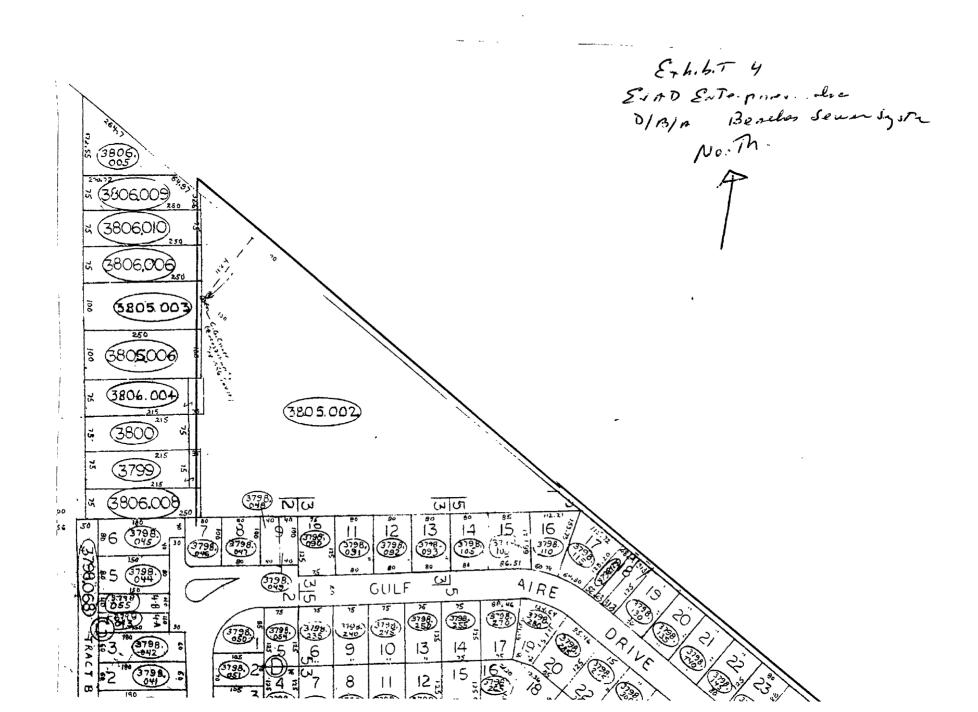
Section 6

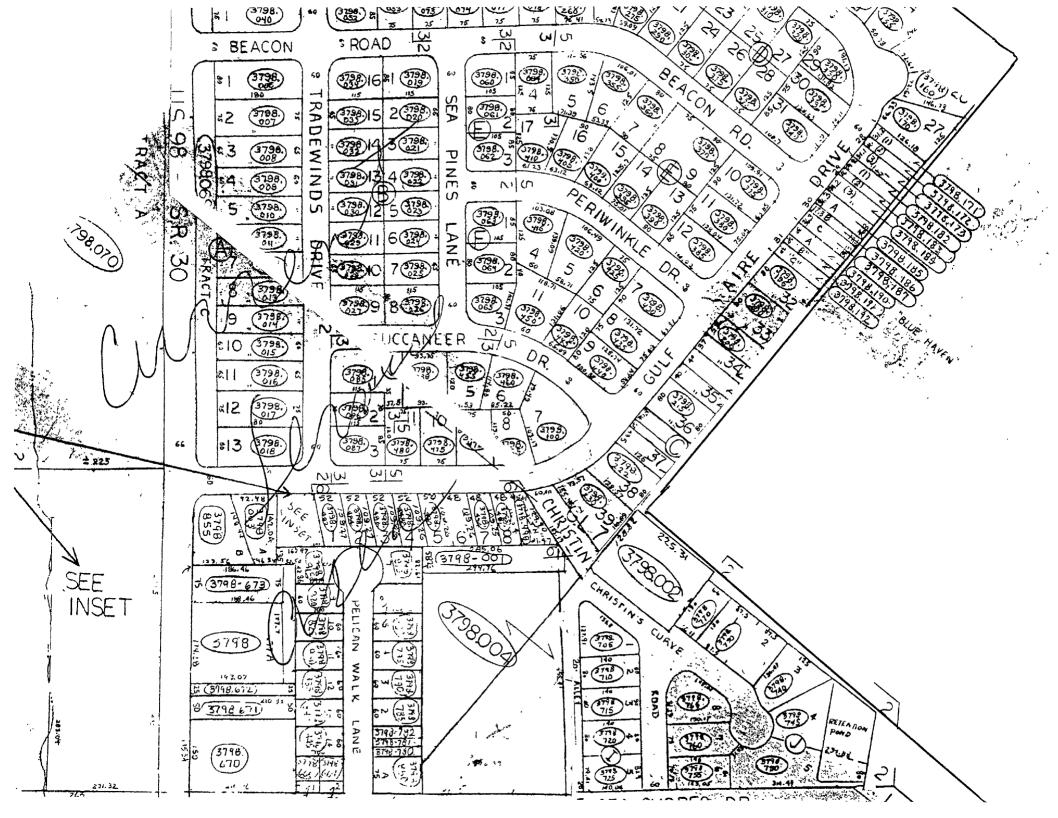
The northern 1/8 of the northeast 1/8 of section 6

This is known as the Seagull Townhouses

Signed:

Frank J Seifert, CFO





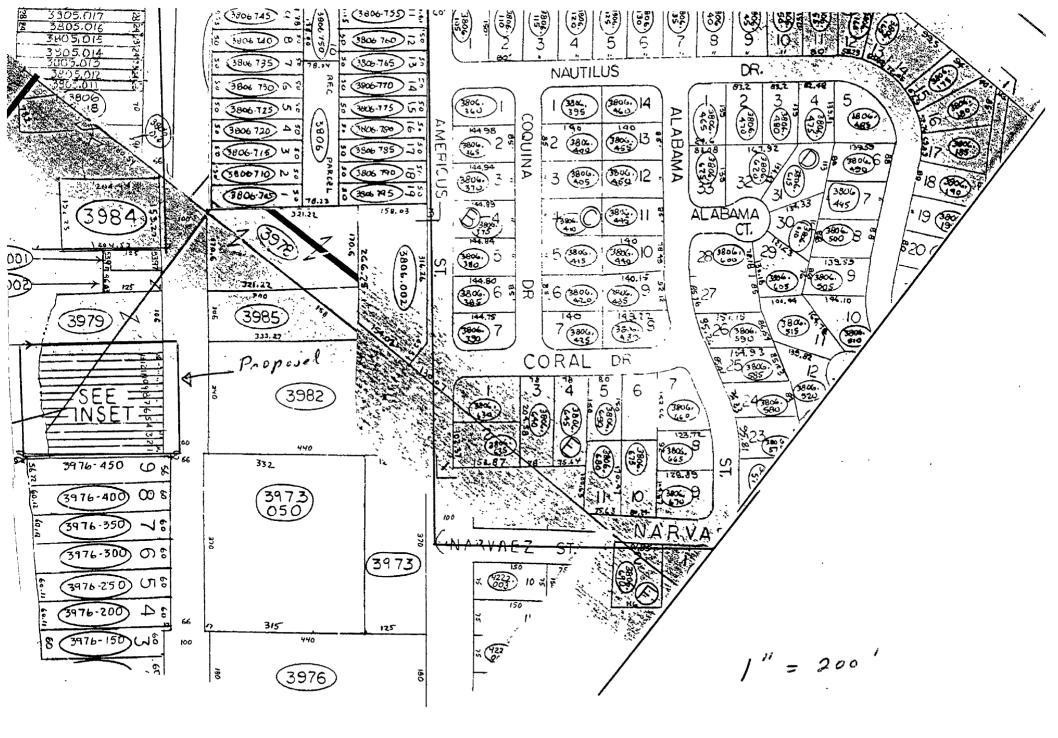


Exhibit 5

ESAD Enterprises, Inc. d/b/a Beaches Sewer System 422-S

Application for quick take amendment of certificate

I, Frank J Seifert, CFO of ESAD Enterprises, Inc. d/b/a Beaches Sewer System, do hereby swear and affirm that the utility has tariffs and all annual reports are on file with the commission.

Frank J Seiferi

CFO

ESADÉnterprises. Inc. d/b/a Beaches Sewer System

Subscribed and sworn to before me this

Commission #DD207851 Expires: May 25, 2007 Bonded Thru

Atlantic Bonding Co., Inc

X

· Exh.b.T 4

NAME OF COMPANY ESAD ENTerpries. Fre d/b/o Bender Server System
WASTEWATER TARIFF

TERRITORY SERVED

CERTIFICATE NUMBER - 422-5

COUNTY - 601F

COMMISSION ORDER(s) APPROVING TERRITORY SERVED -

Order Number	Date Issued	Docket Number	Filing Type
17638	6-2-81	361336-10	6. And for Ther
	7-7-88	880621-30	Ame. P t
19621			Amendat
25225	10-30-51	910660-30	
PSC-02-1299-PAA-	ju 'j-1-3-6-	011379-30	Tamite. T
1-76 - 07-1211		030644-30	Amadan T

FRANK J. Se, to: TITLE

