LAW OFFICES ROSE, SUNDSTROM & BENTLEY, LLP

2548 Blairstone Pines Drive Tallahassee, Florida 32301

FREDERICK L. ASCHAUER, JR. CHRIS H. BENTLEY, P.A. ROBERT C. BRANNAN DAVID F. CHESTER F. MARSHALL DETERDING JOHN R. JENKINS, P.A. STEVEN T. MINDLIN, P.A. CHASITY H. O'STEEN DAREN L. SHIPPY WILLIAM E. SUNDSTROM, P.A. DIANE D. TREMOR, P.A. JOHN L. WHARTON WAYNE L. SCHIEFELBEIN, OF COUNSEL ROBERT M. C. ROSE (1924-2006)

(850) 877-6555 Fax (850) 656-4029 www.rsbattorneys.com

REPLY TO CENTRAL FLORIDA OFFICE

June 25, 2007

## VIA HAND DELIVERY

ORIGINAL

CENTRAL FLORIDA OFFICE SANLANDO CENTER 2180 W. STATE ROAD 434, SUITE 2118 LONGWOOD, FLORIDA 32779 (407) 830-6331 FAX (407) 830-8522

MARTIN S. FRIEDMAN, P.A. Valerie L. Lord Brian J. Street

Ann Cole, Commission Clerk Office of Commission Clerk Florida Public Service Commission 2540 Shumard Oak Boulevard Tallahassee, FL 32399

RE: Docket No. 070326; Application of Utilities, Inc. of Florida for Amendment to Water and Wastewater Certificate in Pasco County, Florida (Orangewood & Wis-Bar Systems) Our File No. 30057.143

Dear Ms. Cole:

Enclosed for filing in the above-referenced docket are an original and twelve (12) copies of Utilities, Inc. of Florida's Application for Amendment to Water and Wastewater Certificate in Pasco County, Florida, along with this firm's check in the amount of \$200.00 to cover the filing fee.

CTR

ECR

Should you have any questions regarding this filing, please do not hesitate to contact me.

GCI \_2

OPC \_\_\_\_

RCA \_\_\_\_

SCR \_\_\_\_

SGA \_\_\_\_\_MSF/mp

SEC <u>Encl</u>osure

Very truly yours,

a Card

Check received with filing and forwards

son who forwarded chec

to Fiscal for deposit. Fiscal to forward

deposit information to Records.

MARTIN S. FRIEDMAN For the Firm

OTH Mr. Tom Walden, Division of Economic Regulation (w/ enclosure - via hand delivery) Steven M. Lubertozzi, Chief Regulatory Officer (w/enclosure) John Hoy, Regional Vice President for Operations (w/o enclosure) Patrick C. Flynn, Regional Director (w/enclosure)

M:\1 ALTAMONTE\UTILITIES INC\UIF\(.143) 2007 Territory Extension\ORANGEWOOD WIS-BAR (PASCO CO) QT\PSC Clerk 01 (filing Application - Pasco).wpd DOCUMENT NUMBER - DATE

05040 JUN 25 8

FPSC-COMMISSION CLERK

## ORIGINAL

## BEFORE THE FLORIDA PUBLIC SERVICE COMMISSION

IN RE: Application of UTILITIES, INC. OF FLORIDA for amendment to water and wastewater certificates in Pasco County, Florida (Orangewood & Wis-Bar Systems)

Docket No.: 070326-WU

## APPLICATION FOR AMENDMENT TO CERTIFICATES OF AUTHORIZATION

UTILITIES INC. OF FLORIDA ("Applicant"), by and through its undersigned attorneys, and pursuant to Section 367.045(2), Florida Statutes, and Rule 25-30.036, Florida Administrative Code, files this Application for Amendment of Certificate No. 107-W and Certificate No. 229-S to extend its water and wastewater service areas to include the land more fully described in Exhibit "A" ("Extension Area"), in Pasco County, and in support thereof states:

### **GENERAL INFORMATION**

1. The exact name of the Applicant and the address of its principal business offices are:

Utilities, Inc. of Florida 200 Weathersfield Avenue Altamonte Springs, Florida 32714

and

c/o Utilities, Inc. 2335 Sanders Road Northbrook, IL 60062

2. The names and address of the persons authorized to receive notices and

DOCUMENT NUMBER-DATE

05040 JUN 25 8

FPSC-COMMISSION CLERK

communications in respect to this application are:

Martin S. Friedman, Esquire Rose, Sundstrom & Bentley, LLP 2180 W. State Road 434, Suite 2118 Longwood, FL 32779 (407)830-6331 (407)830-8522 fax <u>mfriedman@rsbattorneys.com</u>

3. The Applicant is making this Application because the Applicant has been requested to provide, and is currently providing, water and wastewater service to the Extension Area. The Extension Area is adjacent to the Applicant's existing certificated water and wastewater service areas.

4. The approval of this Application is in the public interest because there (a) is a need for water and wastewater service to the Extension Area; (b) the Applicant has been providing water and wastewater service to the Extension Area; (c) it is in the public interest for the Applicant, as the utility whose certificated water and wastewater service area adjoins the Extension Area, to continue to provide such service; and (d) the approval of the Application to amend the Applicant's water and wastewater certificates to include the Extension Area within its certificated water and wastewater service areas will not interrupt, curtail or otherwise affect the provision of water and wastewater service to existing customers.

5. The statement required by Rule 25-30.036(2), Florida Administrative Code, is attached hereto.

2

## INFORMATION REQUIRED BY RULE 25-30.036(3), FLORIDA ADMINISTRATIVE CODE

- (a) The Applicant's complete name and address is as shown above.
- (b) The Applicant is an established water and wastewater utility which has been providing service for many years. It has both the financial and technical ability to render reasonably sufficient, adequate and efficient service. A copy of the financial sections of the Applicant's most recent Annual Report filed with the Commission is attached hereto as Exhibit "B". With respect to the Applicant's technical ability, attached as Exhibit "C" is a schedule listing the operators and their license numbers. There are no outstanding Consent Orders or Notices of Violation from DEP.
- (c) To the best of Applicant's knowledge, the provision by the Applicant of water and wastewater service to the Extension Area is consistent with the water and wastewater sections of the Pasco County Comprehensive Plan at the time this Application is filed, as approved by the Department of Community Affairs.
- (d) Documentary evidence of the Applicant's ownership of the land on which its plants are constructed is attached hereto as Exhibit "D".
- (e) A description of the Extension Area is attached as Exhibit "A".
- (f) A copy of the detailed system map showing the proposed lines, treatment facilities, and the territory proposed to be served is attached hereto as Exhibit "E".
- (g) The wastewater treatment plant currently generates reuse.

3

(h) N/A

- (i) A copy of the official county tax assessment map or other map showing township, range and section, is attached hereto as Exhibit "E".
- (j) The existing lines and treatment facilities currently serving the Applicant's existing certificated water and wastewater service areas have sufficient capacity to serve the Extension Area. The Applicant has been providing service to five water customers and one wastewater customer in the Extension Area. The Applicant's current water and wastewater systems serving the existing certificated water and wastewater service areas and the Extension Area have sufficient capacity to serve these customers.

(k) N/A

- (l) N/A
- (m) The Applicant has been providing service to five water customers and to one wastewater customer in the Extension Area.
- (n) The inclusion of the Extension Area within the Applicant's certificated water and wastewater service areas will not have any impact on the Applicant's rates or service availability charges.
- (o) The original and two copies of the tariff sheets reflecting the Extension Area are attached hereto as Exhibit "F".
- (p) The Applicant has not been able to locate the original certificates and requests replacement certificates.
- (q) Rates for the Applicant are the subject of an Application to Increase Rates

which is currently before this Commission. The Applicant's rates and charges were last established by the Commission in Order No. PSC-03-1440-FOF-WS, dated December 22, 2003.

(r) Attached hereto as Exhibit "G" is an Affidavit that the Applicant has on file with the PSC a tariff and current annual report.

## **REQUIRED NOTICES**

 Exhibit "H" attached hereto is an affidavit that the notice of actual application was given in accordance with Section 367.045(1)(a), Florida Statutes, and Rule 25-30.030, Florida Administrative Code, by regular mail to the following:

- (a) the governing body of the municipality, county or counties in which the system or territory to be served is located;
- (b) the privately owned water and wastewater utility that holds a certificate granted by the Public Service Commission and that is located within the county in which the utility or the territory proposed to be served is located;
- (c) if any portion of the proposed territory is within one mile of a county boundary, the utility shall notice the privately owned utilities located in the bordering counties and holding a certificate granted by the Commission;
- (d) the regional planning council;
- (e) the Office of Public Counsel;
- (f) the Public Service Commission's Director of Records and Reporting;
- (g) the appropriate regional office of the Department of Environmental Protection; and

5

(h) the appropriate water management district;

Copies of the Notice and a list of entities noticed accompany the affidavit.

2. Exhibit "I" attached hereto is an affidavit that notice of actual application was given in accordance with Rule 25-30.030, Florida Administrative Code, by regular mail or personal delivery to each property owner in the Extension Area.

3. Exhibit "J" attached hereto is an affidavit that the notice of application was published once a week in a newspaper of general circulation in the territory in accordance with Rule 25-30.030, Florida Administrative Code. A copy of the proof of publication will accompany the affidavit.

## FILING FEE

The number of ERCs in the Extension Area is five ERCs. Pursuant to Rule 25-30.020, Florida Administrative Code, the appropriate filing fee is \$200.00 (\$100.00 for water and \$100.00 for wastewater). A check for the amount of the filing fee is included with this Application.

Respectfully submitted on this 25th day of June, 2007, by:

ROSE, SUNDSTROM & BENTLEY, LLP 2180 W. State Road 434, Suite 2118 Longwood, Florida 32779 Telephone: (407) 830-6331 Facsimile: (407) 830-8522

malun

MARTIN S. FRIEDMAN For the Firm

## STATEMENT REQUIRED UNDER RULE 25-30.036, FLORIDA ADMINISTRATIVE CODE

#### STATE OF FLORIDA

### COUNTY OF SEMINOLE

BEFORE ME, the undersigned authority, authorized to administer oaths and take acknowledgments, personally appeared <u>PATRICE C. FUYNA</u>, who, after being duly sworn on oath, did depose on oath and say that he is the <u>REGIONAL DIRECTOR</u> for Utilities, Inc. of Florida (*Utility*), and that he is authorized to make the following statements on behalf of the Utility:

The proposed new territory includes a maximum of 25 equivalent residential connections;
 Upon investigation, and to the best of his knowledge, there is no other utility in the area of the proposed new territory that is willing and capable of providing reasonably adequate service to the proposed new territory and the persons or businesses requesting water and/or wastewater service have demonstrated to the Utility that service is necessary because service is otherwise not available.

FURTHER AFFIANT SAYETH NAUGHT.

Educk Collyn

PATRICK (. FLYIN, REGIONAL DIRECTAL (Print Name and Title)

Sworn to and subscribed before me this  $ll^{p_{1}}$  day of  $MM_{1}$ , 2007, by  $Patrick C = ly_{00}$ , who is personally known to me.

Print Name <u>Wanda L. Copley</u> NOTARY PUBLIC My Commission Expires: 11/20/2010

WANDA L. COPLEY NOTARY PUBLIC - STATE OF FLORIDA COMMISSION # DD617705 EXPIRES 11/27/2010 BONDED THRU 1-888-NOTARY1

## EXHIBIT "A"

## EXTENSION AREA

## TO BE <u>ADDED</u> TO <u>WATER</u> CERTIFICATE:

## Township 26 South, Range 16 East

Sections 29 & 30

From a Point of Beginning located at the Southwest corner of the Northwest <sup>1</sup>/<sub>4</sub> of Section 29 run North 0°8'10" East a distance of 1,006.1 feet; thence run due East a distance of 946.7 feet to a point of tangency on a 441.8 feet radius curve; thence run 378.5 feet along the curvature of the arc with a start angle of North 59°41'10" East; thence run South 28°22'12" East a distance of 761.5 feet; thence run due South a distance of 118.8 feet; thence run North 89°57'10" West a distance of 1,614.2 feet to the Point of Beginning.

#### TO BE <u>ADDED</u> TO <u>WASTEWATER</u> CERTIFICATE:

Township 26 South, Range 16 East

Sections 29 & 30

From a Point of Beginning located at the Southwest corner of the Northwest <sup>1</sup>/<sub>4</sub> of Section 29 run North 0°8'10" East a distance of 1,006.1 feet; thence run due East a distance of 946.7 feet to a point of tangency on a 441.8 feet radius curve; thence run 378.5 feet along the curvature of the arc with a start angle of North 59°41'10" East; thence run South 28°22'12" East a distance of 761.5 feet; thence run due South a distance of 118.8 feet; thence run North 89°57'10" West a distance of 1,614.2 feet to the Point of Beginning.

## EXHIBIT "B"

## (FINANCIAL INFORMATION)

# FINANCIAL SECTION

.

## UTILITY NAME: UTILITIES, INC. OF FLORIDA

ACCT.	ASSETS AND OTHER I	REF.		PREVIOUS	1	CURRENT	
NO.	ACCOUNT NAME	PAGE		YEAR	YEAR		
(a)	(b)	(c)		(d)	1	(e)	
(a)	UTILITY PLANT	(0)	<u> </u>	(u)	+	(e)	
101.106	Utility Plant	<b>F</b> 7	æ	12 106 162		12 024 820	
101-106 108-110		F-7 F-8	\$_	13,106,163	<b> </b> <sup>\$</sup> -	12,924,839	
108-110	Less: Accumulated Depreciation and Amortization	F-8		4,441,198	┨──	3,473,595	
	Net Plant		\$_	8,664,965	\$_	9,451,244	
114-115	Utility Plant Acquisition adjustment (Net)	F-7		431,505		431,505	
116 *	Other Utility Plant Adjustments						
	Total Net Utility Plant	-	\$_	9,096,470	\$	9,882,749	
	OTHER PROPERTY AND INVESTMENTS		<u>├</u> ──				
121	Nonutility Property	F-9	\$		\$		
122	Less: Accumulated Depreciation and Amortization		1 -		1 -		
	Net Nonutility Property		\$		\$		
123	Investment In Associated Companies	F-10					
124	Utility Investments	F-10					
125	Other Investments	F-10			1 ~		
126-127	Special Funds	F-10					
	Total Other Property & Investments		\$_		\$_		
	CURRENT AND ACCRUED ASSETS		<u> </u>				
131	Cash		\$	2,256,339	\$	296,690	
132	Special Deposits	F-9		3,490		3,600	
133	Other Special Deposits	F-9			1 ]		
134	Working Funds						
135	Temporary Cash Investments						
141-144	Accounts and Notes Receivable, Less Accumulated						
	Provision for Uncollectible Accounts	F-11	<u> </u>	365,379		380,722	
145	Accounts Receivable from Associated Companies	F-12	] [				
146	Notes Receivable from Associated Companies	F-12			1		
151-153	Material and Supplies		] [		1		
161	Stores Expense						
162	Prepayments		] _	8,922	1.	3,513	
171	Accrued Interest and Dividends Receivable						
172 *	Rents Receivable		]				
173 *	Accrued Utility Revenues		1 -			······································	
174	Misc. Current and Accrued Assets	F-12	] -	3,623		3,623	
	Total Current and Accrued Assets		\$_	2,637,753	\$_	688,148	

## COMPARATIVE BALANCE SHEET ASSETS AND OTHER DEBITS

\* Not Applicable for Class B Utilities

YEAR OF REPORT 31-Dec-05

## UTILITY NAME: UTILITIES, INC. OF FLORIDA

ACCT.		REF.	PREVIOUS	CURRENT
NO.	ACCOUNT NAME	PAGE	YEAR	YEAR
(a)	(b)	(c)	(d)	(e)
	DEFERRED DEBITS	1 1		
181	Unamortized Debt Discount & Expense	F-13	\$	\$
182	Extraordinary Property Losses	F-13		
183	Preliminary Survey & Investigation Charges			
184	Clearing Accounts			
185 *	Temporary Facilities		· · · · · · · · · · · · · · · · · · ·	
186	Misc. Deferred Debits	F-14	521,532	393,335
187 *	Research & Development Expenditures			
190	Accumulated Deferred Income Taxes		13,388	28,128
	Total Deferred Debits		\$534,920	\$421,463
	TOTAL ASSETS AND OTHER DEBITS		\$12,269,143	\$10,992,360

#### COMPARATIVE BALANCE SHEET ASSETS AND OTHER DEBITS

\* Not Applicable for Class B Utilities

## NOTES TO THE BALANCE SHEET

The space below is provided for important notes regarding the balance sheet.

YEAR OF REPORT 31-Dec-05

## UTILITY NAME: UTILITIES, INC. OF FLORIDA

ACCT.	EQUITY CAPITAL AND L	REF.		PREVIOUS		CURRENT
NO.	ACCOUNT NAME	PAGE			1	YEAR
(a)	(b)	(c)		( <b>d</b> )		(e)
	EQUITY CAPITAL				<u> </u>	
201	Common Stock Issued	F-15	\$	200,000	\$	200,000
204	Preferred Stock Issued	F-15	-		[ -	
202,205 *	Capital Stock Subscribed		-		1 -	
203,206 *	Capital Stock Liability for Conversion		-		-	
207 *	Premium on Capital Stock		-			·
209 *	Reduction in Par or Stated Value of Capital Stock		-			
210 *	Gain on Resale or Cancellation of Reacquired	1			-	
	Capital Stock					
211	Other Paid - In Capital		-	5,434,763	-	6,322,411
212	Discount On Capital Stock	1	-		-	
213	Capital Stock Expense		-		-	
214-215	Retained Earnings	F-16	-	972,437		1,159,315
216	Reacquired Capital Stock		-	·····	-	
218	Proprietary Capital		-		-	
	(Proprietorship and Partnership Only)				1	
	Total Equity Capital	1	\$_	6,607,200	\$	7,681,726
221	Bonds	F-15				
222 *	Reacquired Bonds	1-15	-		-	
223	Advances from Associated Companies	F-17	-		-	
223	Other Long Term Debt	F-17	-	. <u></u>	-	
	Total Long Term Debt		\$_	- <u>-</u>	\$	
	CURRENT AND ACCRUED LIABILITIES					
231	Accounts Payable		_	157,639		204,147
232	Notes Payable	F-18				
233	Accounts Payable to Associated Companies	F-18		2,971,819		748,953
234	Notes Payable to Associated Companies	F-18				
235	Customer Deposits			83,740		84,690
236	Accrued Taxes	W/S-3		65,741		67,088
237	Accrued Interest	F-19		(3,948)		(3,929)
238	Accrued Dividends					
239	Matured Long Term Debt			-		
240	Matured Interest					
241	Miscellaneous Current & Accrued Liabilities	F-20	_		_	
<u> </u>	Total Current & Accrued Liabilities		\$_	3,274,991	\$	1,100,949

### COMPARATIVE BALANCE SHEET EQUITY CAPITAL AND LIABILITIES

\* Not Applicable for Class B Utilities

## UTILITY NAME: UTILITIES, INC. OF FLORIDA

## COMPARATIVE BALANCE SHEET EQUITY CAPITAL AND LIABILITIES REF. PREVIOUS CURRENT

ACCT.	EQUITY CAPITAL AND LI	REF.	_	PREVIOUS	CURRENT		
NO.	ACCOUNT NAME	PAGE		YEAR	YEAR		
(a)	(b)	(c)		( <b>d</b> )		(e)	
	DEFERRED CREDITS						
251	Unamortized Premium On Debt	F-13	\$		\$		
252	Advances For Construction	F-20		97,052	_	(2,948)	
253	Other Deferred Credits	F-21					
255	Accumulated Deferred Investment Tax Credits			107,595	-	105,239	
	Total Deferred Credits		\$_	204,647	\$_	102,291	
	OPERATING RESERVES						
261	Property Insurance Reserve		\$		\$		
262	Injuries & Damages Reserve						
263	Pensions and Benefits Reserve						
265	Miscellaneous Operating Reserves						
	Total Operating Reserves		\$_	-	\$_	-	
	CONTRIBUTIONS IN AID OF CONSTRUCTION						
271	Contributions in Aid of Construction	F-22	\$	2,654,396	\$	2,914,403	
272	Accumulated Amortization of Contributions						
	in Aid of Construction	F-22		1,529,826		1,871,702	
	Total Net C.I.A.C.		\$_	1,124,570	\$_	1,042,701	
281	ACCUMULATED DEFERRED INCOME TAXES Accumulated Deferred Income Taxes - Accelerated Depreciation		\$	883,368	\$	895,632	
282	Accumulated Deferred Income Taxes -		1 -		1 -		
	Liberalized Depreciation						
283	Accumulated Deferred Income Taxes - Other			174,367		169,061	
	Total Accumulated Deferred Income Tax		\$_	1,057,735	\$_	1,064,693	
total f	EQUITY CAPITAL AND LIABILITIES		\$ _	12,269,143	\$ =	10,992,360	

## UTILITY NAME: UTILITIES, INC. OF FLORIDA

ACCT. NO. (a)	ACCOUNT NAME (b)	REF. PAGE (c)		PREVIOUS YEAR (d)		CURRENT YEAR * (e)
	UTILITY OPERATING INCOME					
400	Operating Revenues	F-3(b)	\$	2,628,906	\$	2,616,458
469, 530	Less: Guaranteed Revenue and AFPI	F-3(b)	_		-	
	Net Operating Revenues		\$	2,628,906	\$_	2,616,458
401	Operating Expenses	F-3(b)	\$	1,815,148	\$	1,899,629
403	Depreciation Expense: Less: Amortization of CIAC	F-3(b) F-22	\$_	406,017 (77,881)	\$_	436,894 (82,664)
	Net Depreciation Expense			328,136	\$	354,230
406	Amortization of Utility Plant Acquisition Adjustment	F-3(b)				
407	Amortization Expense (Other than CIAC)	F-3(b)	-	-		-
408	Taxes Other Than Income	W/S-3	-	236,370	-	218,188
409	Current Income Taxes	W/S-3	-	(175,168)	-	(91,993)
410.10	Deferred Federal Income Taxes	W/S-3	-	154,552		(32,005)
410.11	Deferred State Income Taxes	W/S-3	-	(3,905)		(5,534)
411.10	Provision for Deferred Income Taxes - Credit	W/S-3	-	·····		-
412.10	Investment Tax Credits Deferred to Future Periods	W/S-3	1 -			-
412.11	Investment Tax Credits Restored to Operating Income	W/S-3		(2,355)		(2,356)
	Utility Operating Expenses		\$_	2,352,778	\$_	2,340,160
	Net Utility Operating Income		\$_	276,128	\$_	276,298
469, 530	Add Back: Guaranteed Revenue and AFPI	F-3(b)				
413	Income From Utility Plant Leased to Others					
414	Gains (losses) From Disposition of Utility Property					
420	Allowance for Funds Used During Construction			23,645		28,534
Total Util	Total Utility Operating Income [Enter here and on Page F-3(c)]			299,773	\$_	304,832

## COMPARATIVE OPERATING STATEMENT

 For each account, Column e should agree with Cloumr f, g and h on F-3(b)

WATER	OPERATING STAT WASTEWATER SCHEDULE S-3 * (g)	OTHER THAN REPORTING
\$1,596,633	\$1,019,825	\$
\$1,596,633_	\$1,019,825_	\$
\$ 1,047,311	\$ 852,318	\$
<u> </u>	<u> </u>	
\$286,763	\$67,467	\$
<u> </u>	81,999 (40,658) (14,145) (2,446) - - (922)	
\$1,396,547	\$943,613	\$
\$200,086	\$76,212	\$
 	11,168	
\$217,452	\$87,380	s

## COMPARATIVE OPERATING STATEMENT (Cont'd)

\* Total of Schedules W-3 / S-3 for all rate groups.

## UTILITY NAME: UTILITIES, INC. OF FLORIDA

ACCT. NO. (a)	ACCOUNT NAME (b)	REF. PAGE (c)	PREVIOUS YEAR (d)		C	CURRENT YEAR (e)
Total Utili	Total Utility Operating Income [from page F-3(a)]		\$	299,773	\$	304,832
415	OTHER INCOME AND DEDUCTIONS Revenues-Merchandising, Jobbing, and Contract Deductions		\$		\$	
416	Costs & Expenses of Merchandising Jobbing, and Contract Work		ļ			
419	Interest and Dividend Income		1 —	888		406
421	Nonutility Income			2,836		(121,253)
426	Miscellaneous Nonutility Expenses		1 —	-		-
	Total Other Income and Deductions		\$	3,724	\$	(120,847)
	TAXES APPLICABLE TO OTHER INCOME					
408.20	Taxes Other Than Income		\$		\$	
409.20	Income Taxes					
410.20	Provision for Deferred Income Taxes					
411.20	Provision for Deferred Income Taxes - Credit					
412.20	Investment Tax Credits - Net					
412.30	Investment Tax Credits Restored to Operating Income					
	Total Taxes Applicable To Other Income	e	\$	·	\$	
	INTEREST EXPENSE					
427	Interest Expense	F-19	\$	313,334	\$	363,864
428	Amortization of Debt Discount & Expense	F-13				
429	Amortization of Premium on Debt	F-13				
	Total Interest Expense		\$	313,334	\$	363,864
	EXTRAORDINARY ITEMS	T	<u>†                                    </u>			···
433	Extraordinary Income		\$		\$	
434	Extraordinary Deductions	1	1	<u></u> u <del>n</del>	1 -	
409.30	Income Taxes, Extraordinary Items	1	1 —	<u> </u>	-	
	Total Extraordinary Items		\$_	<u> </u>	\$	
	NET INCOME		\$	(9,837)	\$	(179,874)

## COMPARATIVE OPERATING STATEMENT (Cont'd)

Explain Extraordinary Income:

. NONE

## EXHIBIT "C"

## (OPERATORS)

Steve Habery, Lead Operator ("Class "C" Water License and Class "C" Wastewater License) Jack Adkins, Operator ("Class "C" Water License) Anthony Cardinal (Class "C" Water License) Keith Schneider, Operator (Class "C" Water and Class "C" Wastewater License)

## EXHIBIT "D"

## (DEED TO WATER AND WASTEWATER TREATMENT PLANT SITES)

Page 1 of 1

13

51. N

03

5	REC 5.00 ST 1.55.000	
	INT NOOD	

30000

RETURN TO: James J. Altman, of Law Offices of JAMES J. ALTMAN 200 West Main Street NEW PORT RICHEY, FLORIDA 33552

This instrument was prepared by:

Warranty Deed (STATUTORY FORM-SECTION 689.02 F.S.)

This Indenture, Mode this 31st Mary E. Snell.

day of October,

. State of Florida

19 83 . Between 10 至此1222 13 章 计正

4.5 44

010000000

む

2

**Deputy Clerk** 

of the County of Pasco

Utilities, Inc. of Florida

whose post office address is 200 Weathersfield Avenue, Altamonte Springs, Florida 32701,

State of Florida of the County of Seminole

, grantee\*

-- Dollars.

ω

tor<sup>≢</sup>

, grantor\*, and

#itnesseth. That said grantor, for and in consideration of the sum of Thinty Thousand (\$30,000.00)--

and other good and valuable considerations to sold grantor in hand poid by sold grantee, the receipt whereof is hereby acknowledged, has granted, bargained and sold to the said grantee, and grantee's heirs and assigns forever, the following described land, situate, lying and being in Pasco County, Florida, to-wit:

The South 100 feet of the North 125 feet of the West 61 feet of Tract 35 in Section 30, Township 26 South, Range 16 East, Pasco County, Florida; said tract being designated in accordance with the plat of the Tampa and Tarpon Springs Land Company lands recorded in Plat Book 1 at pages 68, 69 and 70 of the Public Records of Pasco County, Florida;

The North 127.5 feet of the West 110 feet of Tract 55 in Section 29, Township 26 South, Range 16 East, Pasco County, Florida; said portion of tract being designated in accordance with the plat of the Tampa and Tarpon Springs Land Company lands recorded in Plat Book 1 at pages 68, 69 and 70 of the Public Records of Pasco County, Florida;

A portion of Tract 15 in Section 30, Township 26 South, Range 16 East, Pasco County, Florida, being further described as follows: COMMENCE at the Southwest corner of Lot 422 of Orangewood Village, Unit 8, per Plat Book 8 at page 65, thence run South 89°06'06" West 61 feet for a Point of Beginning; thence continue South 89°06'06" West 61 feet; thence North 00°12'13" West 84 feet; thence North 89°06'06" East 61 feet; thence South 00°12'13" East 84 feet to the Point of Beginning; said portion of tract being designated in accordance with the plat of the Tampa and Tarpon Springs Land Company lands recorded in Plat Book 1 at pages 68, 69 and 70 of the Public Records of Pasco County, Florida;

and said grantar does hereby fully warrant the title to said land, and will defend the same against the lawful claims of all persons whomsoever.

\* "Grantor" and "grantee" are used for singular or plural, as context requires.

Grantor has hereunto set grantor's hand and seal the day and year first above written. In Witness Whereof, Signed, sealed and delivered in our presence: In (Seal) C(Seol) Hansen တ N<sup>(Seal)</sup> d Blinning, Clerk, Pasco County co (Seal)

COUNTY. STATE OF FLORIDA COUNTY OFPASCO æ I HEREBY CERTIFY that on this day before me, an officer duly qualified to take acknowledgments, personally appeared Mary E. Snell,

to me known to be the person described in and who executed the foregoing instrument and acknowledged before me that She, executed the same.

day of October, WITNESS my hand and official seal in the County and State last atoresaid this 31st 1 NOTARY PUBLIC STATE OF FLORIDA 19 83 .... Allenan  $\mathbf{A}_{i}^{(i)}$ · . BONDED THRU GENERAL INSURANCE UND . Notary Public My commission expires: MY COMMISSION EXPIRES JULY 11 1986 Sec. 1.

50,000,000

This instrument prepared by: Name:

Address:

WOLLINKA & WOLLINKA 2312 U.S. Highway 19 Holiday, FL 34691



WOLLINKA & WOLLINKA FILE NO. TIA4700 2312 U.S. Highway 19 Holiday, FL 34691

Property Appraisers Parcel Identification Number(s): Grantee(s) S.S.#'s:

SPACE ABOVE THIS LINE FOR RECORDING DATA

PRSCO

Rec: 10,50

FG

10.00

Outy Clark

COUNTY CLERK

Rcpt: 422941. DS: 350.00\_/

06/23/00 ()

OR BX 43

THIS CORPORATT: WARRANTY DEED Made and executed the 15th day of June, 2000 by BARTELT ENTERPRISES, INC., a Horda corporation: successor by merger with the BARTELT SUNSHINE CORPORATION, a Florida corporation and having its principal place of basiness at P.O. Box 609, Torpon Springs, Fl 34688-0609 hereinafter called the granter, to Utilities, Inc., a Illinois Corporation where pest office address is 2335 Sanders Read, Northbreek, IL 60062 hereinafter called the grantee

(Wherever used herein the terms (rands) and "grantee" include all the parties to this instrument, singular and plutal, the here, legit representatives and as ages of and vidinals, and the successors and asagre of corporations, wherever the context so admits or responses).

WITNESSETTE: Usu the said granter, for and in consideration of the sum of \$10.00 and other valuable considerations, receipt televeof is hereby acts we'd ged by these presents does grant, bargain, sell, alien, remise, release, convey and confirm unto the grantee all that certain hard structe in Pasco County. State of Florida, viz:

SEE ATTACHED LEGAL DESCRIPTION AS EXHIBIT "A"

Together, with all the tenements, hereditaments and appurtenances thereto belonging or in anywise appertaining. To Have and to Hold, the same in fee simple forever.

And the granter is a concentrate with said grantee that it is latefully seized of said land in fee simple, that it has good right and lateful authority to self and convey said land; that it hereby fully tearrants the title to said land and will defend the same against the lateful claims of all () is mist chouseceer; and that said land is free of all encourbrances, except taxes accruing subsequent to December 31, 2000 FURTHER SUBJECT TO restrictions, reservations, covenants and exements of record, if any, however this reference shall not operate to reimpose some.

In Witness Whereof the said grantor has caused these presents to be executed in its name, and its corporate seal to be hereunto affixed, by its proper ogicers thereunto duly authorized, the day and year first above written

Signed, sealed and delivered in the presence of

W M.E 125truss Signature l'a role l Printed Name Shrue Witness Signature ω Connie H. Printed Nante

STATE OF INISCONSIN COUNTY OF One ida Bartelt Enterprises, Inc. a Florida Corporation; successor by merger with the BARTELT SUNSHINE CORPORATION, a Florida corporation

BY: .1

Rith Bakell, President

The foregoing instrument was acknowledged before me this <u>1444</u> day of June, 2000 by Ruth Bartelt . President of BARTELT ENFERPRISES, INC., a Florida corporation; successor by merger with the BARTELT SUNSHINE CORPORATION. a Florida cornoration on behalf of the corporation. He/She is personally known to me or who

## OR BK 4390 PG 1921 930460 1

LEGAL DESCRIPTION EXHIBIT

PARCEL 1: (LIFT STATION AND METER): Lot 136, BUENA VISTA MANOR UNIT TWO, according to the map or plat thereof, as recorded in Flat Book 10, Fage 38, of the Public Records of Pasco County, Florida.

PARCEL 2: (WELL #1): A portion of Tract "A", BUENA VISTA FIRST ADDITION, according to the map or plat thereof, as recorded in Plat Book 4, Page 105, of the Public Records of Pasco County, Florida, being more particularly described as follows: Commence at the Southeast corner of said Tract "A"; thence run North 00 degrees 42'06" East along the East boundary of said Tract "A", 34.2 feet for a Point of Beginning; thence South 89 degrees 58'21" West 60 foot; thence North 00 degrees 42'06" East, 40 feet; thence North 89 degrees 58'21" East 60 feet to a point on the East line of said Tract "A"; thence South 00 degrees 42'06" Woot, 40 feet to the Point of Beginning.

PARCEL 3: (WELL #2): Lot 463, BUENA VISTA THIRD ADDITION, according to the map or plat thereof, as recorded in Plat Book 5, Page 172, of the Public Records of Pasco County, Florida.

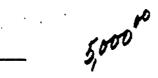
PARCEL 4: (WELL #3): Part of Tract 60 of the TAMPA-TARPON SPRINGS LAND COMPANY'S SUBDIVISION, of Section 30, Township 26 South, Range 16 East, as recorded in Plat Book 1, Pages 68, 69 and 70, of the Public Records of Pasco County, Florida, being further described as follows:

Commence at the Northwest corner of said Tract 60, thence run South 00 degrees 09 minutes 43 seconds West along the West line of said Tract 60, 518 feet for a Point of Beginning; thence run South 89 degrees 51 minutes 17 seconds East, 50 foot; thence South 00 degrees 08 minutes 43 seconds West, 49 feet; thence North 89 degrees 51 minutes 17 seconds West, 50 feet; thence North 89 degrees 51 minutes 17 seconds West, 50 feet; thence North 00 degrees 08 minutes 43 meconds East, 49 feet to the Point of Beginning.

PARCEL 5: (ACCESS FARCEL TO WELL #3 FROM HOLIDAY DRIVE) Tract "A" of RIDGEWOOD GARDENS, according to the map or plat thereof, as recorded in Plat Book 7, Page 114, of the Public Records of Pasco County, Florida.

PARCEL 6: (WELL #5): The East 1/2 of Lot 1093 and the West 1/2 of Lot 1094, BUENA VISTA MELODY MANOR 3RD ADDITION, according to the map or plat thereof, as recorded in Plat Book 9, Page 10, of the Public Records of Pasco County, Florida.

Page 1 of 1



Tax I. D. Number

ł,

#### WARRANTY DEED

THIS WARRANTY DEED made the 4th day of October, 1990, by PPW WATER CO., INC., a Florida corporation, hereinafter called the grantor, to UTILITIES, INC. OF FLORIDA, a Florida corporation, whose post office address is 2335 Sanders Road, Northbrook, Illinois 60062, hereinafter called the grantee:

WITNESSETH: That the grantor, for and in consideration of the sum of ten dollars (\$1.00) and other valuable considerations, receipt thereof is herely acknowledged, hereby grants, bargains, sells, aliens, remises, releases, conveys and confirms unto the grantee, all that certain land situate in Pasco County, Florida, viz:


200007 10 1655 10-15-9	0 2105
Water plant sites as more fully described in	
Exhibit "A", attached hereto and makeronatives	
hereof. 01 00 40 1	9.00
REC MOD TR FUND	
01 00 42 1	i.50
TOGETHER with all the tenements, here diameterts and	
appurtenances thereto belonging or in anywise appendaining. i	27.50
TO HAVE AND TO HOLD, the same in fee simple of oregran, TOTAL 2	38.00
AND the grantor hereby covenants with said grantee that the	
grantor is lawfully seized of said land in fee simple; that the	
grantor has good right and lawful authority to sell and convey said	
land; that the grantor hereby fully warrants the title to said land	
and will defend the same against the lawful claims of all persons	

IN WITNESS WHEREOF, the said grantor has hereunto set its hand and seal the day and year first above written.

whomsoever; and that said land is free of all encumbrances, except

for taxes occurring subsequent to December 31, 1989.

	PPW WATER 20., INC.
Corporate Seal)	By: Gary E. Jahraus, Vice President
	5728 Major Boulevard, Suite 700
	Orlandó, Florida 32819
the strengthe strengthe strengthe	Dooumontary Tax Pd. 5 27.50
STATE OF FLORIDA	S
COUNTY OF ORANGE	
)	Jed Pilman, Clork, Passo Destill - Selected Lugent, Olork
50	By State Ugar, Clork
Mha Canada	-ina instrument was acknowledged before me this



NATER PLANT SITE

Commence at the Southwest corner of Section 8, Township 25 South, Range 17 East; thence S. 19\*31'42" E., 1000.00 feet (S. 89\*28'57" E. recorded); thence thence S. 19\*31'42" E., 1000.00 feet (S. 89\*28'57" E. recorded); thence N. 00\*51'.1" E., 5277, " '..., thence N. 00\*29'36" E., 503.78 feet (N. 00\*32'29" E. recorded) to the "TRUE POINT OF BEGINNING"; thence N. 00\*29'36" E., 96.00 feet (N. 00\*32'29" E. recorded); thence S. 89\*30'24" E., 53.80 feet (S. 89\*27'39" E. recorded); thence S. 69\*20'08" E., 137.16 feet (S. 69\*03'17" E., 137.3 feet recorded); thence S. 61\*36'13" W., 102.05 feet; thence N. 89\*08'32" W., 93.20 feet (92.80 feet recorded) to the "TRUE POINT OF BEGINNING".

Containing 0.28 acres more or less

A parcel of land in the Southwest 1/4 of Section 5, Township 25 South, Range 17 East, Fasto County, Florida, being further described as follows: Commence at the Southwest corner of Section 8, Township 25 South, Range 17 East: thence N, 17°38'27" E., 5673.51 feet (N, 17°58'36" E., 5674.75 feet recorded) to the "TRUE POINT OF BEGINNING"; thence N, 24°13'49" W., 60.00 feet; thence N, 65°46'11" E., 40.00 feet; thence S, 24°13'49" E., 60.00 feet; thence S, 65°46'11" W., 40.00 feet to the "TRUE POINT OF BEGINNING".

Containing 0.06 acres more or less

MEMO Legibility of writing, typing or printing unactisfactory in this document when presented for recording.

6 6 G ŝ σ ယ 5  $\infty$ PH  $\infty$ ശ്ല

Page 1 of 1

5,000,0	•	
-/		•

Tax I. D. Number

Documentary Fax Pd. \$ 27.50 60 Intançitle Tax Pd.

Jud Hittining Crew, Hanno Dataty A Bunnity Glark à

#### WARRANTY DEED

THIS WARRANTY DEED made the 4th day of October, 1990, by PPW SEWER CO., INC., a Florida corporation, hereinafter called the grantor, to UTILITIES, INC. OF FLORIDA, a Florida corporation, whose post office address is 2335 Sanders Road, Northbrook, Illinois 60062, hereinafter called the grantee:

WITNESSETH: That the grantor, for and in consideration of the sum of ten dollars (\$10.00) and other valuable considerations, receipt thereof is hereby acknowledged, hereby grants, bargains, sells, aliens, remises, releases, conveys and confirms unto the grantee, all that certain land situate in Pasco County, Florida, viz:

	2A and 2B as			10-15-90	2105
in Exhibit hereof.	"A", attached	hereto and	MARICORDEINDEX 01 00 40 REC MOD TR FUND	-	13.00

	REC NOD TR FUND		
	01 00 42	i	2,00
5,	heredimments	and	

TOGETHER with all the tenements appurtenances thereto belonging or in anywise appearaining. 27.50 1 TO HAVE AND TO HOLD, the same in fee simple of oregand. TOTAL 2 42.50

AND the grantor hereby covenants with said grantee that the grantor is lawfully seized of said land in fee simple; that the grantor has good right and lawful authority to sell and convey said land; that the grantor hereby fully warrants the title to said land and will defend the same against the lawful claims of all persons whomsoever; and that said land is free of all encumbrances, except for taxes occurring subsequent to December 31, 1989.

IN WITNESS WHEREOF, the said grantor has hereunto set its hand and seal the day and year first above written.

	11111+++++++134 <i>1/e++e</i> -	PPW SEVER CO., INC.
	(Corporate Seal)	By: Gary E. Jahraus, Vice President 5728 Major Boulevard, Suite 700 Orlando, Florida 32819
	STATE OF FLORIDA	
13.0	COUNTY OF ORANGE	
2,50		
+2.50		instrument was acknowledged before me this ), by Gary E. Jahraus, Vice President of PPW

4th day of October, 1990, by Gary E. Jahraus, Vice President of PPW SEWER CO., INC., a Florida corporation.

#### LEGAL DESCRIPTION PARCEL 2

#### SEWER PLANT SITE

. .

Commence at the Southwest corner of Section 8, Township 25 South, Range 17 Exst; thence N. 25\*15'32" E., 4129.44 feet (N. 25\*15'49" E., 4128.71 feet recorded) to "TRU POINT OF BEGINNING"; thence N. 17\*00'00" W., 82.07 feet; thence N. 88\*45'00" W., 216.99 feet; thence N. 07\*44'29" E., 15.11 feet; thence S. 88\*45'00" E., 210.33 feet; thence N. 17\*00'00" W., 102.13 feet; thence N. 73\*00'00" E., 420.00 feet; thence S. 17\*00'00" E., 200.00 feet; thence S. 73\*00'00" W., 420.00 feet to the "TRUE POINT OF BEGINNING".

Containing 2.00 acres more or less

#### LEGAL DESCRIPTION PARCEL 2A

That portion of Section 8, Township 25 South, Range 17 East, Pasco County, Florida being further described as follows:

Commence at the Southwest corner of said Section 8; thence along the South line of Said Section, S. 89°31'42" E., 1000.00 feet; thence leaving said line along the East line of BEAR CREEK ESTATES, Units 1, 2, and 3, all being unrecorded plats, N. 00°51'28" E., 3468.92 feet to the boundary of POINT WEST CONDOMINIUM as recorded in Plat Book 12, Pages 9 through 11, Pages 25 through 27, Pages 40 through 43, Pages 87 through 90, and Plat Book 13, Pages 19 through 21, Pages 50, 51, 68 and 69 of the Public Records of Pasco County, Florida; thence along said boundary the following: N. 69°55'58" E., 33.95 feet; thence S. 20°01'20" E., 420.00 feet; thence S. 63°46'33" E., 102.98 feet; thence S. 88°12'36" E., 320.16 feet; thence N. 56°18'36" E., 162.23 feet; thence N. 23°56'33"W., 425.97 feet; thence N. 15°25'41" W., 312.34 feet; thence N. 07°44'29" E., 30.89 feet to the POINT OF BEGINNING; thence 07°44'29" E., 96.06 feet; thence N. 06°03'05" E., 64.41 feet; Ν. thence N. 31°14'59" E., 78.36 feet; thence leaving said plat boundary, S. 59°13'02" E., 91.55 feet; thence S. 39°19'44" E., 47.20 feet; thence S. 75°27'54" E., 44.55 feet; thence N. 82°53'00"E., E., 26.23 feet; thence S. 15°26'00" E., 23.16 feet; thence S. 73°00'00" W., 66.76 feet to the boundary of a sewer plant site as recorded in O.R. Book 843, Page 296 of the Public Records of Pasco County, Florida; thence along said boundary the following: S. 17°00'00"E., 102.13 feet; thence N. 88°45'00" W., 210.99 feet to the POINT OF BEGINNING.

Containing 0.81 acres more or less.

Ост I5	•	7.1
00, 11 Lu 90		3987

Page 1 of 1

#### LEGAL DESCRIPTION PARCEL 2B

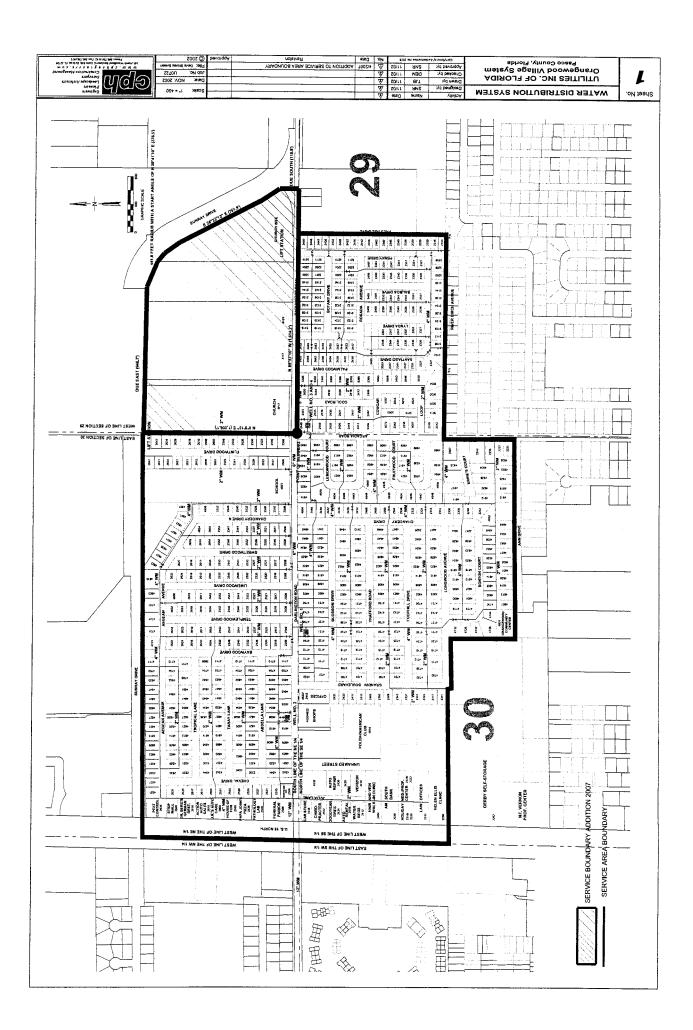
That portion of Section 8, Township 25 South, Range 17 East, Pasco County, Florida being further described as follows:

Commence at the Southwest corner of said Section B; thence along the South line of Said Section, S. 89°31'42" E., 100C.00 feet; thence leaving said line along the East line of BEAR CREEK ESTATES, Units 1, 2, and 3, all being unrecorded plats, N. 00°51'28" E., 3468.92 feet to the boundary of POINT WEST CONDOMINIUM as recorded in Plat Book 12, Pages 9 through 11, Pages 25 through 27, Pages 40 through 43, Pages 87 through 90, and Plat Book 13, Pages 19 through 21, Pages 50, 51, 68 and 69 of the Public Fecords of Pasco County, Florida; thence along said boundary the collowing: N. 69°55'58" E., 33.95 feet; thence S. 20°0'.'20" E., 420.00 feet; thence S. 63°46'33" E., 102.98 feet; thence S. 88°12'36" E., 320.16 feet; thence N. 56°18'36" E., 162.23 feet; thence N. 23°56'33"W., 201.70 feet to the POINT OF BEGINNING; thence continue along said plat boundary, N. 23°56'33" W., 224.27 feet; thence N. 15°25'41"W., 312.34 feet; thence N. 07°44'29" E., 15.79 feet; thence leaving said plat boundary along the boundary of a sewer plant site as recorded in O.R. Book 843, Page 296 of the Public Records of Pasco County, Florida the following: S. 88°45'00" E., 216.33 feet; thence S. 17°00'00" E., 82.07 feet; thence N. 73°00'00" E., 420.00 feet; thence N. 17°00'00" W., 200.00 feet; thence leaving said boundary, N. 73°00'00" E., 93.81 feet to the West boundary of ARBORWOOD AT SUMMERTREE as recorded in Plat Book 22, Pages 50-63 of the Public Records of Pasco County, Florida and a non-tangent curve concave Easterly and having a radius of 2250.00 feet; thence Southerly along said curve and plat boundary, 664.23 feet through a central angle of 16°54'52" (CB S. 17°08'48" E., 661.82 feet); thence leaving said line non-tangent, S. 85°02'23" W., 454.89 feet; thence S. 66°03'27" W., 266.71 feet to the POINT OF BEGINNING.

Containing 7.48 acres more or less.

## (DETAILED SYSTEM MAPS)

## EXHIBIT "E"



(TARIFF SHEETS)

EXHIBIT "F"

### THIRD REVISED SHEET NO. 3.3 CANCELS SECOND REVISED SHEET NO. 3.3

#### UTILITIES, INC. OF FLORIDA WATER TARIFF - **PASCO COUNTY**

#### TERRITORY SERVED

## <u>CERTIFICATE NO.</u> - 107-W <u>COUNTY</u> - **PASCO**

## COMMISSION ORDERS APPROVING TERRITORY SERVED -

<u>Order No.</u>	Date Issued	<u>Docket No.</u>	Filing Type
5610	12/27/72	72560-W	Original Certificate
13178	04/09/84	830480WU	Transfer
24259	03/20/91	900928-WS	Transfer
PSC-01-1655-PAA-WS	08/13/01	000793-WS	Transfer
PSC-07-			Certificate Amendment

Continued on Sheet No. 3.3-A

STEVEN M. LUBERTOZZI Issuing Officer

CHIEF REGULATORY OFFICER Title

٩,

## THIRD REVISED SHEET NO. 3.3 CANCELS SECOND REVISED SHEET NO. 3.3

UTILITIES, INC. OF FLORIDA WATER TARIFF - PASCO COUNTY

#### **TERRITORY SERVED**

CERTIFICATE NO. - 107-W COUNTY - PASCO

## COMMISSION ORDERS APPROVING TERRITORY SERVED -

<u>Order No.</u>	Date Issued	<u>Docket No.</u>	Filing Type
5610	12/27/72	72560-W	Original Certificate
13178	04/09/84	830480WU	Transfer
24259	03/20/91	900928-WS	Transfer
PSC-01-1655-PAA-WS	08/13/01	000793-WS	Transfer
PSC-07-			Certificate Amendment

Continued on Sheet No. 3.3-A

STEVEN M. LUBERTOZZI Issuing Officer

\$

CHIEF REGULATORY OFFICER Title

## THIRD REVISED SHEET NO. 3.3 CANCELS SECOND REVISED SHEET NO. 3.3

UTILITIES, INC. OF FLORIDA WATER TARIFF - PASCO COUNTY

## **TERRITORY SERVED**

<u>CERTIFICATE NO.</u> - 107-W <u>COUNTY</u> - **PASCO** 

## COMMISSION ORDERS APPROVING TERRITORY SERVED -

<u>Order No.</u>	Date Issued	<u>Docket No.</u>	Filing Type
5610	12/27/72	72560-W	Original Certificate
13178	04/09/84	830480WU	Transfer
24259	03/20/91	900928-WS	Transfer
PSC-01-1655-PAA-WS	08/13/01	000793-WS	Transfer
PSC-07-			Certificate Amendment

Continued on Sheet No. 3.3-A

STEVEN M. LUBERTOZZI

\*

CHIEF REGULATORY OFFICER

#### SECOND REVISED SHEET NO. 3.3-A CANCELS FIRST REVISED SHEET NO. 3.3-A

UTILITIES, INC. OF FLORIDA WATER TARIFF - **PASCO COUNTY** 

Continued from Sheet No. 3.3

#### DESCRIPTION OF TERRITORY SERVED Order No. 5610 Orangewood

Township 26 South, Range 16 East

Section 29 - Tract 55

Section 30 - Tracts 10, 11, 12, 14, 15, 16, 33, 34, 35, 36, 37, 38, 39 and 41

Order No. PSC-07-

Township 26 South, Range 16 East

Sections 29 & 30

From a Point of Beginning located at the Southwest corner of the Northwest ¼ of Section 29 run North 0°8'10" East a distance of 1,006.1 feet; thence run due East a distance of 946.7 feet to a point of tangency on a 441.8 feet radius curve; thence run 378.5 feet along the curvature of the arc with a start angle of North 59°41'10" East; thence run South 28°22'12" East a distance of 761.5 feet; thence run due South a distance of 118.8 feet; thence run North 89°57'10" West a distance of 1,614.2 feet to the Point of Beginning.

> Order No. 24259 Paradise Point est, Summertree and Arborwood at Summertree Subdivisions

Township 25 South, Range 17 East

Sections 5 and 8

Commence at the Southwest corner of said Section 8 and run South 89° 28' 57", a distance of 1,000.00 feet to the POINT OF BEGINNING; thence North 00° 51' 28" a distance of 5277.70 feet to the North line of said Section 8; thence 00° 32' 21" East, a distance of 679.83 feet to the South right-of-way line of State Road 52; thence North 61° 34' 03" East, along said right-of-way line, a distance of 380.33 feet; thence around a 3869.7 foot radius curve to the left, an arc distance of 491.55 feet, a chord bearing North 57° 55' 48" East, length 491.02 feet; thence North 54° 17' 33" East along the South right-of-way line of State Road 52, a distance 2043.50 feet; thence around a 1860.11 foot radius curve to the right, an arc distance of 944.70 feet, a chord bearing North 68° 52' 35" East, length 934.43 feet; thence run South 09° 25' 19" East, a distance of 500.25 feet; thence run North 84° 25' 33" East, a distance of 283.60 feet; thence run South 02° 32' 46" West, a distance of 2596.18 feet; thence run 89° 28' 57" West, a distance of 1902.57 feet to the POINT OF BEGINNING.

Continued on Sheet No. 3.3-B

STEVEN M. LUBERTOZZI Issuing Officer

CHIEF REGULATORY OFFICER Title

#### SECOND REVISED SHEET NO. 3.3-A CANCELS FIRST REVISED SHEET NO. 3.3-A

#### UTILITIES, INC. OF FLORIDA WATER TARIFF - **PASCO COUNTY**

Continued from Sheet No. 3.3

#### DESCRIPTION OF TERRITORY SERVED Order No. 5610 Orangewood

Township 26 South, Range 16 East

Section 29 - Tract 55

Section 30 - Tracts 10, 11, 12, 14, 15, 16, 33, 34, 35, 36, 37, 38, 39 and 41

Order No. PSC-07-

Township 26 South, Range 16 East

Sections 29 & 30

From a Point of Beginning located at the Southwest corner of the Northwest ¼ of Section 29 run North 0°8'10" East a distance of 1,006.1 feet; thence run due East a distance of 946.7 feet to a point of tangency on a 441.8 feet radius curve; thence run 378.5 feet along the curvature of the arc with a start angle of North 59°41'10" East; thence run South 28°22'12" East a distance of 761.5 feet; thence run due South a distance of 118.8 feet; thence run North 89°57'10" West a distance of 1,614.2 feet to the Point of Beginning.

> Order No. 24259 Paradise Point est, Summertree and Arborwood at Summertree Subdivisions

Township 25 South, Range 17 East

Sections 5 and 8

Commence at the Southwest corner of said Section 8 and run South 89° 28' 57", a distance of 1,000.00 feet to the POINT OF BEGINNING; thence North 00° 51' 28" a distance of 5277.70 feet to the North line of said Section 8; thence 00° 32' 21" East, a distance of 679.83 feet to the South right-of-way line of State Road 52; thence North 61° 34' 03" East, along said right-of-way line, a distance of 380.33 feet; thence around a 3869.7 foot radius curve to the left, an arc distance of 491.55 feet, a chord bearing North 57° 55' 48" East, length 491.02 feet; thence North 54° 17' 33" East along the South right-of-way line of State Road 52, a distance 2043.50 feet; thence around a 1860.11 foot radius curve to the right, an arc distance of 944.70 feet, a chord bearing North 68° 52' 35" East, length 934.43 feet; thence run South 09° 25' 19" East, a distance of 500.25 feet; thence run North 84° 25' 33" East, a distance of 283.60 feet; thence run South 02° 32' 46" West, a distance of 4912.99 feet; thence run North 89° 08' 32" West, a distance of 1495.0 feet; thence run South 02° 32' 46" West, a distance of 2596.18 feet; thence run 89° 28' 57" West, a distance of 1902.57 feet to the POINT OF BEGINNING.

Continued on Sheet No. 3.3-B

STEVEN M. LUBERTOZZI Issuing Officer

CHIEF\_REGULATORY OFFICER\_ Title

#### SECOND REVISED SHEET NO. 3.3-A CANCELS FIRST REVISED SHEET NO. 3.3-A

#### UTILITIES, INC. OF FLORIDA WATER TARIFF - **PASCO COUNTY**

Continued from Sheet No. 3.3

#### DESCRIPTION OF TERRITORY SERVED Order No. 5610 Orangewood

Township 26 South, Range 16 East

Section 29 - Tract 55

Section 30 - Tracts 10, 11, 12, 14, 15, 16, 33, 34, 35, 36, 37, 38, 39 and 41

Order No. PSC-07-

Township 26 South, Range 16 East

Sections 29 & 30

From a Point of Beginning located at the Southwest corner of the Northwest ¼ of Section 29 run North 0°8'10" East a distance of 1,006.1 feet; thence run due East a distance of 946.7 feet to a point of tangency on a 441.8 feet radius curve; thence run 378.5 feet along the curvature of the arc with a start angle of North 59°41'10" East; thence run South 28°22'12" East a distance of 761.5 feet; thence run due South a distance of 118.8 feet; thence run North 89°57'10" West a distance of 1,614.2 feet to the Point of Beginning.

> Order No. 24259 Paradise Point est, Summertree and Arborwood at Summertree Subdivisions

Township 25 South, Range 17 East

Sections 5 and 8

Commence at the Southwest corner of said Section 8 and run South 89° 28' 57", a distance of 1,000.00 feet to the POINT OF BEGINNING; thence North 00° 51' 28" a distance of 5277.70 feet to the North line of said Section 8; thence 00° 32' 21" East, a distance of 679.83 feet to the South right-of-way line of State Road 52; thence North 61° 34' 03" East, along said right-of-way line, a distance of 380.33 feet; thence around a 3869.7 foot radius curve to the left, an arc distance of 491.55 feet, a chord bearing North 57° 55' 48" East, length 491.02 feet; thence North 54° 17' 33" East along the South right-of-way line of State Road 52, a distance 2043.50 feet; thence around a 1860.11 foot radius curve to the right, an arc distance of 944.70 feet, a chord bearing North 68° 52' 35" East, length 934.43 feet; thence run South 09° 25' 19" East, a distance of 500.25 feet; thence run North 84° 25' 33" East, a distance of 283.60 feet; thence run South 02° 32' 46" West, a distance of 4912.99 feet; thence run North 89° 08' 32" West, a distance of 1495.0 feet; thence run South 02° 32' 46" West, a distance of 2596.18 feet; thence run 89° 28' 57" West, a distance of 1902.57 feet to the POINT OF BEGINNING.

Continued on Sheet No. 3.3-B

STEVEN M. LUBERTOZZI Issuing Officer

#### SECOND REVISED SHEET NO. 3.1 CANCELS FIRST REVISED SHEET NO. 3.1

UTILITIES, INC. OF FLORIDA WASTEWATER TARIFF - **PASCO COUNTY** 

#### TERRITORY SERVED

## <u>CERTIFICATE NO.</u> - 229-S <u>COUNTY</u> - **PASCO**

#### COMMISSION ORDERS APPROVING TERRITORY SERVED -

Order No.	Date Issued	Docket No.	Filing Type
24259	03/20/91	900928-WS	Transfer
PSC-01-1655-PAA-WS	08/13/01	000793-WS	Transfer
PSC-07-			Certificate Amendment

Continued on Sheet No. 3.1-A

STEVEN M. LUBERTOZZI Issuing Officer

#### SECOND REVISED SHEET NO. 3.1 CANCELS FIRST REVISED SHEET NO. 3.1

UTILITIES, INC. OF FLORIDA WASTEWATER TARIFF - **PASCO COUNTY** 

#### TERRITORY SERVED

CERTIFICATE NO. - 229-S COUNTY - PASCO

#### COMMISSION ORDERS APPROVING TERRITORY SERVED -

<u>Order No.</u>	Date Issued	<u>Docket No.</u>	Filing Type
24259	03/20/91	900928-WS	Transfer
PSC-01-1655-PAA-WS	08/13/01	000793-WS	Transfer
PSC-07-			Certificate Amendment

Continued on Sheet No. 3.1-A

STEVEN M. LUBERTOZZI Issuing Officer

#### SECOND REVISED SHEET NO. 3.1 CANCELS FIRST REVISED SHEET NO. 3.1

UTILITIES, INC. OF FLORIDA WASTEWATER TARIFF - **PASCO COUNTY** 

#### TERRITORY SERVED

CERTIFICATE NO. - 229-S COUNTY - PASCO

#### COMMISSION ORDERS APPROVING TERRITORY SERVED -

Order No.	Date Issued	<u>Docket No.</u>	Filing Type
24259	03/20/91	900928-WS	Transfer
PSC-01-1655-PAA-WS	08/13/01	000793-WS	Transfer
PSC-07-			Certificate Amendment

Continued on Sheet No. 3.1-A

STEVEN M. LUBERTOZZI Issuing Officer

#### FIRST REVISED SHEET NO. 3.1-B CANCELS FIRST REVISED SHEET NO. 3.1-B

#### NAME OF COMPANY: UTILITIES, INC. OF FLORIDA WASTEWATER TARIFF - **PASCO COUNTY**

Continued from Sheet No. 3.1-A

#### DESCRIPTION OF TERRITORY SERVED

#### Order No. PSC-01-1655-PAA-WS Buena Vista Manor and Oak Hill Subdivision (formerly served by Bartelt Enterprises, Inc. d/b/a Wis-Bar Utilities)

#### Township 26 South, Range 16 East

Section 29 - The East 2/3 of the Northwest 1/4 of the Southwest 1/4 of said Section 29, LESS the South 330 feet thereof, and LESS the West 25 feet of the North 583 feet thereof.

Section 30 - The East ½ of the East 1/3 of the Southeast 1/4 of the Northeast 1/4 of said seciton 30, LESS the North 330 feet thereof.

Order No. PSC-07-

Township 26 South, Range 16 East

Sections 29 & 30

From a Point of Beginning located at the Southwest corner of the Northwest ¼ of Section 29 run North 0°8'10" East a distance of 1,006.1 feet; thence run due East a distance of 946.7 feet to a point of tangency on a 441.8 feet radius curve; thence run 378.5 feet along the curvature of the arc with a start angle of North 59°41'10" East; thence run South 28°22'12" East a distance of 761.5 feet; thence run due South a distance of 118.8 feet; thence run North 89°57'10" West a distance of 1,614.2 feet to the Point of Beginning.

> STEVEN M. LUBERTOZZI Issuing Officer

#### FIRST REVISED SHEET NO. 3.1-B CANCELS FIRST REVISED SHEET NO. 3.1-B

NAME OF COMPANY: UTILITIES, INC. OF FLORIDA WASTEWATER TARIFF - **PASCO COUNTY** 

Continued from Sheet No. 3.1-A

### DESCRIPTION OF TERRITORY SERVED

#### Order No. PSC-01-1655-PAA-WS Buena Vista Manor and Oak Hill Subdivision (formerly served by Bartelt Enterprises, Inc. d/b/a Wis-Bar Utilities)

#### Township 26 South, Range 16 East

Section 29 - The East 2/3 of the Northwest 1/4 of the Southwest 1/4 of said Section 29, LESS the South 330 feet thereof, and LESS the West 25 feet of the North 583 feet thereof.

Section 30 - The East  $\frac{1}{2}$  of the East 1/3 of the Southeast 1/4 of the Northeast 1/4 of said seciton 30, LESS the North 330 feet thereof.

Order No. PSC-07-

Township 26 South, Range 16 East

Sections 29 & 30

From a Point of Beginning located at the Southwest corner of the Northwest ¼ of Section 29 run North 0\*8'10" East a distance of 1,006.1 feet; thence run due East a distance of 946.7 feet to a point of tangency on a 441.8 feet radius curve; thence run 378.5 feet along the curvature of the arc with a start angle of North 59\*41'10" East; thence run South 28\*22'12" East a distance of 761.5 feet; thence run due South a distance of 118.8 feet; thence run North 89\*57'10" West a distance of 1,614.2 feet to the Point of Beginning.

> STEVEN M. LUBERTOZZI Issuing Officer

#### FIRST REVISED SHEET NO. 3.1-B CANCELS FIRST REVISED SHEET NO. 3.1-B

NAME OF COMPANY: UTILITIES, INC. OF FLORIDA WASTEWATER TARIFF - PASCO COUNTY

Continued from Sheet No. 3.1-A

#### DESCRIPTION OF TERRITORY SERVED

Order No. PSC-01-1655-PAA-WS Buena Vista Manor and Oak Hill Subdivision (formerly served by Bartelt Enterprises, Inc. d/b/a Wis-Bar Utilities)

#### Township 26 South, Range 16 East

Section 29 - The East 2/3 of the Northwest 1/4 of the Southwest 1/4 of said Section 29, LESS the South 330 feet thereof, and LESS the West 25 feet of the North 583 feet thereof.

Section 30 - The East  $\frac{1}{2}$  of the East 1/3 of the Southeast 1/4 of the Northeast 1/4 of said seciton 30, LESS the North 330 feet thereof.

Order No. PSC-07-

Township 26 South, Range 16 East

Sections 29 & 30

From a Point of Beginning located at the Southwest corner of the Northwest ¼ of Section 29 run North 0'8'10" East a distance of 1,006.1 feet; thence run due East a distance of 946.7 feet to a point of tangency on a 441.8 feet radius curve; thence run 378.5 feet along the curvature of the arc with a start angle of North 59°41'10" East; thence run South 28°22'12" East a distance of 761.5 feet; thence run due South a distance of 118.8 feet; thence run North 89°57'10" West a distance of 1,614.2 feet to the Point of Beginning.

> STEVEN M. LUBERTOZZI Issuing Officer

# EXHIBIT "G"

# (AFFIDAVIT OF TARIFF AND ANNUAL REPORT)

### **AFFIDAVIT**

## STATE OF FLORIDA

## COUNTY OF SEMINOLE

Before me, the undersigned authority, authorized to administer oaths and take acknowledgments, personally appeared MARTIN S. FRIEDMAN, ESQUIRE, who, after being duly sworn on oath, did depose on oath and say that he is the attorney for Utilities, Inc. of Florida; and that on June 21, 2007, he did verify on the Public Service Commission's website that Utilities, Inc. of Florida has a Tariff and 2006 Annual Report on file.

FURTHER AFFIANT SAYETH NAUGHT.

MARTIN S. FRIEDMAN

Sworn to and subscribed before me this the  $\int day$  of June, 2007, by MARTIN S. FRIEDMAN, who is personally known to me.

C



NOTARY PUBLIC - STATE OF FLORIDA Printed Name: \_\_\_\_\_\_ My Commission Expires: \_\_\_\_\_

### EXHIBIT "G"

## EXHIBIT "H"

# (AFFIDAVIT OF NOTICE TO GOVERNMENTAL ENTITIES)

#### AFFIDAVIT OF MAILING

## STATE OF FLORIDA

## COUNTY OF SEMINOLE

BEFORE ME, the undersigned authority, authorized to administer oaths and take acknowledgments, personally appeared MICHELE PARKS, who, after being duly sworn on oath, did depose on oath and say that she is the legal assistant to Martin S. Friedman, Esquire, attorney for Utilities, Inc. of Florida, and that on May 17, 2007, she did send by regular U.S. mail, a copy of the notice attached hereto to each of the utilities, governmental bodies, agencies, or municipalities, in accordance with the list provided by the Florida Public Service Commission, which is also attached hereto.

FURTHER AFFIANT SAYETH NAUGHT.

aller.

Sworn to and subscribed before me this  $11^{++}$  day of May, 2007, by Michele Parks, who is personally known to me.



Print Name \_\_\_\_\_ NOTARY PUBLIC My Commission Expires:

U:\UIF\(.143) 2007 Territory Extension\AOM Govt Entities (Orangewood-Wisbar - Pasco).wpd

## NOTICE OF APPLICATION TO AMEND WATER AND WASTEWATER CERTIFICATES

Pursuant to Section 367.045, Florida Statutes, and Rule 25-30.030, Florida Administrative Code, notice is hereby given on May 17, 2007, by Utilities, Inc. of Florida, 200 Weathersfield Avenue, Altamonte Springs, Florida 32714, of its "quick take" application for amendment to Water Certificate No. 107-W and Wastewater Certificate No. 229-S for the following described territory in Pasco County, Florida:

#### ORANGEWOOD/WIS-BAR

#### WATER

#### Township 26 South, Range 16 East

Sections 29 & 30

From a Point of Beginning located at the Southwest corner of the Northwest ¼ of Section 29 run North 0°8'10" East a distance of 1,006.1 feet; thence run due East a distance of 946.7 feet to a point of tangency on a 441.8 feet radius curve; thence run 378.5 feet along the curvature of the arc with a start angle of North 59°41'10" East; thence run South 28°22'12" East a distance of 761.5 feet; thence run due South a distance of 118.8 feet; thence run North 89°57'10" West a distance of 1,614.2 feet to the Point of Beginning.

#### WASTEWATER

Township 26 South, Range 16 East

Sections 29 & 30

From a Point of Beginning located at the Southwest corner of the Northwest ¼ of Section 29 run North 0°8'10" East a distance of 1,006.1 feet; thence run due East a distance of 946.7 feet to a point of tangency on a 441.8 feet radius curve; thence run 378.5 feet along the curvature of the arc with a start angle of North 59°41'10" East; thence run South 28°22'12" East a distance of 761.5 feet; thence run due South a distance of 118.8 feet; thence run North 89°57'10" West a distance of 1,614.2 feet to the Point of Beginning.

Objections must be in writing and filed with the Office of Commission Clerk, Florida Public Service Commission, 2540 Shumard Oak Boulevard, Tallahassee, Florida 32399, and a copy provided to Martin S. Friedman, Esquire, Rose, Sundstrom & Bentley, LLP, Sanlando Center, 2180 W. State Road 434, Suite 2118, Longwood, Florida 32779, no later than thirty (30) days after the last date this Notice was mailed or published, whichever is later.

#### UTILITY NAME

#### PASCO COUNTY

#### <u>MANAGER</u>

ALLEN LAFORTUNE AND OTIS FONDER (WU556) 36645 SUNSHINE ROAD ZEPHYRHILLS, FL 33541-1182

ALOHA UTILITIES, INC. (WS001) 6915 PERRINE RANCH ROAD NEW PORT RICHEY, FL 34655-3904

AQUA UTILITIES FLORIDA, INC. (WS883) 762 WEST LANCASTER AVENUE BRYN MAWR, PA 19010-3402

C. S. WATER COMPANY, INC. (WU030) P. O. BOX 40 CRYSTAL SPRINGS, FL 33524-0040

COLONIAL MANOR UTILITY COMPANY (WU894) P. O. BOX 398 NEW PORT RICHEY, FL 34656-0398

CRESTRIDGE UTILITY CORPORATION (WU049) 4804 MILE STRETCH DRIVE HOLIDAY, FL 34690-4358

DIXIE GROVES UTILITY COMPANY A DIVISION OF COMMUNITY UTILI (WU865) P. O. BOX 398 NEW PORT RICHEY, FL 34656-0398

HOLIDAY GARDENS UTILITIES, INC. (WU109) 4804 MILE STRETCH DRIVE HOLIDAY, FL 34690-4358

HOLIDAY UTILITY COMPANY, INC. (WU111) P. O. BOX 398 NEW PORT RICHEY, FL 34656-0398

HUDSON UTILITIES, INC. (SU114) 14334 OLD DIXIE HIGHWAY HUDSON, FL 34667-1134

HV UTILITY SYSTEMS, L.L.C. (SU866) % EQUITY LIFESTYLE PROPERTIES, INC. TWO NORTH RIVERSIDE PLAZA, SUITE 800 CHICAGO, IL 60606-2682 ALLEN LAFORTUNE (813) 782-6929

STEPHEN G. WATFORD (727) 372-0115

KATHY L. PAPE (610) 645-1142

CLYDE A. BISTON (813) 783-2984 (OFFICE)

GARY DEREMER (727) 848-8292 EXT 202

JUDY RIVETTE (727) 937-6275

GARY DEREMER (727) 848-8292 EXT 202

JUDY RIVETTE (727) 937-6275

,

GARY DEREMER (727) 848-8292 EXT 202 -

MATHEW GRIFFIN (727) 863-0205

DAVID W. FELL (312) 279-1652

#### UTILITY NAME

#### PASCO COUNTY

#### MANAGER

KEMPLE WATER COMPANY (WU132) 37502 MARCLIFF TERRACE ZEPHYRHILLS, FL 33541-8451

L W V UTILITIES, INC. (WU135) 7552 CONGRESS STREET, SUITE 4 NEW PORT RICHEY, FL 34653-1106

LABRADOR UTILITIES, INC. (WS851) 200 WEATHERSFIELD AVENUE ALTAMONTE SPRINGS, FL 32714-4027

LINDRICK SERVICE CORPORATION (WS149) 5245 U.S. HIGHWAY 19 NORTH NEW PORT RICHEY, FL 34652-3967

MAD HATTER UTILITY, INC. (WS155) 2348 RADEN DRIVE LAND O' LAKES, FL 34639-5136

ORANGELAND WATER SUPPLY (WU179) 2109 OVERVIEW DRIVE NEW PORT RICHEY, FL 34655-4131

ORANGEWOOD LAKES SERVICES, INC. (WS180) 7602 CONGRESS STREET, SUITE 4 NEW PORT RICHEY, FL 34653-1107

PARADISE LAKES UTILITY, L.L.C. (WS446) 2348 RADEN DRIVE LAND O' LAKES, FL 34639-5136

PASCO UTILITIES, INC. (WU190) P. O. BOX 4118 TAMPA, FL 33677-4118

SILVER FOX UTILITY COMPANY LLC D/B/A TIMBERWOOD UTILITIES (WS896) 36323 ARBOR OAKS DRIVE ZEPHYRHILLS, FL 33541-2031

UTILITIES, INC. OF FLORIDA (WU372) 200 WEATHERSFIELD AVENUE ALTAMONTE SPRINGS, FL 32714-4027 RICHARD KEMPLE (813) 782-2972

JAMES C. WEEKS (727) 849-9389

PATRICK C. FLYNN (407) 869-1919

HELEN L. MCNEIL (727) 848-1165

LARRY G. DELUCENAY (813) 949-2167 OR -5977

FRED J. SNELL (727) 372-8330

ALFRED G. HEILER (727) 849-9555

JANICE L. DELUCENAY (813) 949-2167

LIONEL LLANES (813) 877-8330

GARY MORSE (352) 357-1636

PATRICK C. FLYNN (407) 869-1919

#### UTILITY NAME

#### <u>MANAGER</u>

## PASCO COUNTY

-

UTILITIES, INC. OF FLORIDA (SU640) 200 WEATHERSFIELD AVENUE ALTAMONTE SPRINGS, FL 32714-4027 PATRICK C. FLYNN (407) 869-1919

VIRGINIA CITY UTILITY COMPANY A DIVISION OF COMMUNITY UTIL (WU864) P. O. BOX 398 NEW PORT RICHEY, FL 34656-0398 GARY DEREMER (727) 848-8292 EXT 202

#### **UTILITY NAME**

MANAGER

#### **GOVERNMENTAL AGENCIES**

CLERK, BOARD OF COUNTY COMMISSIONERS, PASCO COUNTY 38053 LIVE OAK AVENUE DADE CITY, FL 33525

DEP SOUTHWEST DISTRICT 3804 COCONUT PALM DRIVE TAMPA, FL 33618-8318

MAYOR, CITY OF DADE CITY P. O. BOX 1355 DADE CITY, FL 33526-1355

MAYOR, CITY OF NEW PORT RICHEY 5919 MAIN STREET NEW PORT RICHEY, FL 34652

MAYOR, CITY OF PORT RICHEY ATTN: CITY CLERK 6333 RIDGE ROAD PORT RICHEY, FL 33668-6746

MAYOR, CITY OF SAN ANTONIO 32819 PENNSYLVANIA AVENUE P. O. BOX 75 SAN ANTONIO, FL 33576-0075

MAYOR, CITY OF ST. LEO P. O. BOX 2479 ST. LEO, FL 33574-2479

MAYOR, CITY OF ZEPHYRHILLS 5335 8TH STREET ZEPHYRHILLS, FL 33540-5133

MIKE WELLS, PASCO COUNTY PROPERTY APPRAISER 38053 LIVE OAK AVENUE, SUITE 211 P. O. BOX 401 DADE CITY, FL 33526-0401

PASCO COUNTY ADMIN., 7530 LITTLE ROAD PUBLIC WORKS UTILITY BUILDING NEW PORT RICHEY, FL 34654

S.W. FLORIDA WATER MANAGEMENT DISTRICT 2379 BROAD STREET BROOKSVILLE, FL 34609-6899

### UTILITY NAME

### **GOVERNMENTAL AGENCIES**

MANAGER

TAMPA BAY REGIONAL PLANNING COUNCIL 4000 GATEWAY CENTRE BLVD., SUITE 100 PINELLAS PARK, FL 33782

#### UTILITY NAME

MANAGER

## STATE OFFICIALS

STATE OF FLORIDA PUBLIC COUNSEL C/O THE HOUSE OF REPRESENTATIVES THE CAPITOL TALLAHASSEE, FL 32399-1300

OFFICE OF COMMISSION CLERK FLORIDA PUBLIC SERVICE COMMISSION 2540 SHUMARD OAK BOULEVARD TALLAHASSEE, FL 32399-0850

# EXHIBIT "I"

# (AFFIDAVIT OF NOTICE TO PROPERTY OWNERS)

### AFFIDAVIT OF MAILING

### STATE OF FLORIDA

## COUNTY OF SEMINOLE

Before me, the undersigned authority, authorized to administer oaths and take acknowledgments, personally appeared  $\underline{Wanch} Cop by}$ , who, after being duly sworn on oath, did depose on oath and say that she is the  $\underline{Staff} Assf}$  for Utilities, Inc. of Florida, and that on May  $\underline{25}$ , 2007, she did send by regular U.S. mail, a copy of the notice attached hereto to each of the property owners in the proposed territory.

FURTHER AFFIANT SAYETH NAUGHT.

Printed Name)

Sworn, to and subscribed before me this  $25^{h}$  day of May, 2007, by Wanda (npuy, , who is personally known to me.

Print Name Ann Mi Kapon NOTARY PUBLIC My Commission Expires:

ANN M. RAPONI NOTARY PUBLIC - STATE OF FLORIDA COMMISSION # DD450231 EXPIRES 7/12/2009 BONDED THRU 1-888-NOTARY1

### NOTICE OF APPLICATION TO AMEND WATER AND WASTEWATER CERTIFICATES

Pursuant to Section 367.045, Florida Statutes, and Rule 25-30.030, Florida Administrative Code, notice is hereby given on May 25, 2007, by Utilities, Inc. of Florida, 200 Weathersfield Avenue, Altamonte Springs, Florida 32714, of its "quick take" application for amendment to Water Certificate No. 107-W and Wastewater Certificate No. 229-S for the following described territory in Pasco County, Florida:

#### ORANGEWOOD/WIS-BAR

#### WATER

#### Township 26 South, Range 16 East

Sections 29 & 30

From a Point of Beginning located at the Southwest corner of the Northwest ¼ of Section 29 run North 0°8'10" East a distance of 1,006.1 feet; thence run due East a distance of 946.7 feet to a point of tangency on a 441.8 feet radius curve; thence run 378.5 feet along the curvature of the arc with a start angle of North 59°41'10" East; thence run South 28°22'12" East a distance of 761.5 feet; thence run due South a distance of 118.8 feet; thence run North 89°57'10" West a distance of 1,614.2 feet to the Point of Beginning.

#### WASTEWATER

Township 26 South, Range 16 East

Sections 29 & 30

From a Point of Beginning located at the Southwest corner of the Northwest <sup>1</sup>/<sub>4</sub> of Section 29 run North 0°8'10" East a distance of 1,006.1 feet; thence run due East a distance of 946.7 feet to a point of tangency on a 441.8 feet radius curve; thence run 378.5 feet along the curvature of the arc with a start angle of North 59°41'10" East; thence run South 28°22'12" East a distance of 761.5 feet; thence run due South a distance of 118.8 feet; thence run North 89°57'10" West a distance of 1,614.2 feet to the Point of Beginning.

Objections must be in writing and filed with the Office of Commission Clerk, Florida Public Service Commission, 2540 Shumard Oak Boulevard, Tallahassee, Florida 32399, and a copy provided to Martin S. Friedman, Esquire, Rose, Sundstrom & Bentley, LLP, Sanlando Center, 2180 W. State Road 434, Suite 2118, Longwood, Florida 32779, no later than thirty (30) days after the last date this Notice was mailed or published, whichever is later.

# (AFFIDAVIT OF PUBLICATION)

## EXHIBIT "J"

# Affidavit for Proof of Publication **THE ZEPHYRHILLS NEW** Published Weekly Zephyrhills, Pasco County, Florida

## STATE OF FLORIDA, COUNTY OF PASCO:

Before the undersigned authority personally appeared <u>Ryan O'Reilly</u> who on oath says he is Editor/Associate Editor of The Zephyrhills News, a newspaper published in Zephyrhills in Pasco County, Florida; that the attached copy of advertisement, being a <u>Notice Of Application To</u> <u>Amend Water And Wastewater Certificates</u> in the matter of <u>Orangewood/WIS-Bar</u> in the Court, was published in said newspaper in the issues of <u>May 24, 2007</u>

Affiant further says that said Zephyrhills News is a newspaper published at Zephyrhills, in said Pasco County, Florida, and that the said newspaper has heretofore been continuously published in said Pasco County, Florida, each week and has been entered as second class mail matter at the post office in Zephyrhills, in said Pasco County, Florida for a period of the attached copy of advertisement; and affiant further says that he has neither paid not promised any person, firm or corporation any discount, rebate commission or refund for the purpose of securing this advertisement for publication in the said newspaper.

itorlør Associate Éditor

Sworn to and subscribed before me This <u>24th</u> day of <u>May</u>, 2007

**Notary Public** 

(Seal)



LINDA WOOD NOTARY PUBLIC - STATE OF FLORIDA COMMISSION # DD267555 EXPIRES 11/30/2007 BONDED THRU 1-868-NOTARY1

#### Pursuant to Section 367.045, Florida Statutes, and Rule 25-30.030, Florida Administrative Code, notice is berghy given on May 24, 2007, by Utilities Inc. of

hereby given on May 24, 2007, by Utilities, inc. of Florida, 200 Weathersfield Avenue, Altamonte Springs, Florida 32714, of its "quick take" application for amendment to Water Certificate No. 107-W and Wastewater Certificate No. 229-S for the following described territory in Pasco County, Florida:

NOTICE OF APPLICATION TO AMEND WATER AND WASTEWATER CERTIFICATES

#### ORANGEWOOD/WIS-BAR

WATER

Township 26 South, Range 16 East Sections 29 & 30

From a Point of Beginning located at the Southwest comer of the Northwest 3 of Section 29 run North 0'8'10" East a distance of 1,006.1 feet; thence run due East a distance of 946.7 feet to a point of tangency on a 441.8 feet radius curve; thence run 378.5 feet along the curvature of the arc with a start angle of North 59'41'10" East; thence run South 28'22'12" East a distance of 761.5 feet; thence run due South a distance of 118.8 feet; thence run North 89'57'10" West a distance of 1,614.2 feet to the Point of Beginning.

WASTEWATER

Township 26 South, Range 16 East

Sections 29 & 30

From a Point of Beginning located at the Southwest corner of the Northwest 3 of Section 29 run North 0°8'10" East a distance of 1,006.1 feet; thence run due East a distance of 946.7 feet to a point of tangency on a 441.8 feet radius curve; thence run 378.5 feet along the curvature of the arc with a start angle of North 59'41'10" East; thence run South 28°22'12" East a distance of 761.5 feet; thence run due South distance of 118.8 feet; thence run North 89°57'0" West a distance of 1,614.2 feet to the Point of Beginning.

Objections must be in writing and filed with the Office of Commission Clerk, Florida Public Service Commission, 2540 Shumard Oak Boulevard, Tallahassee, Florida 32399, and a copy provided to Martin S. Friedman, Esquire, Rose, Sundstrom & Bentley, LLP, Sanlando Center, 2180 W. State Road 434, Suite 2118, Longwood, Florida 32779, no later than thirty (30) days after the last date this Notice was mailed or published, whichever is later. Published: May 24, 2007

My commission expires